
Vacant NE Cherry Lake Circle Vacant NE Cherry Lake Circle Pinetta, FL 32350

\$249,000 1.560± Acres Madison County





MORE INFO ONLINE:

Vacant NE Cherry Lake Circle Pinetta, FL / Madison County

SUMMARY

Address Vacant NE Cherry Lake Circle

City, State Zip Pinetta, FL 32350

County Madison County

Type Lakefront, Lot

Latitude / Longitude 30.612794 / -83.40619

Acreage 1.560

Price \$249,000

Property Website

https://www.mossyoakproperties.com/property/v acant-ne-cherry-lake-circle-madison-florida/31169/





MORE INFO ONLINE:

PROPERTY DESCRIPTION

Beautiful, turn key lot on Cherry Lake located in Northern Madison County. Featuring 180+ ft of lake frontage, this lot features 1.56 ready to build acres, as well as a dock.



MORE INFO ONLINE:

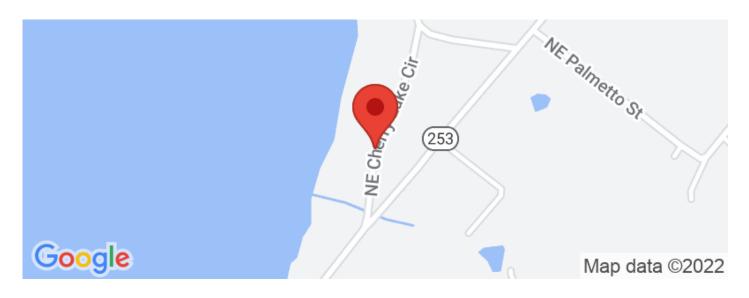
Vacant NE Cherry Lake Circle Pinetta, FL / Madison County

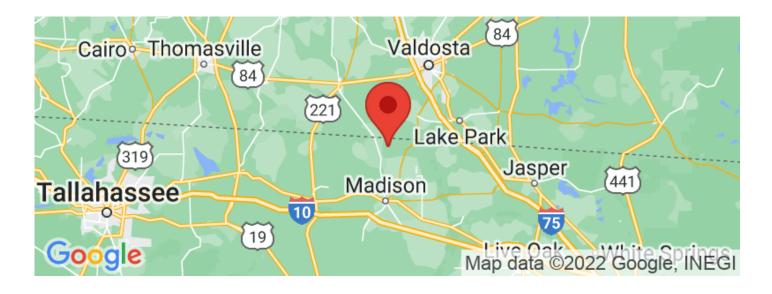




MORE INFO ONLINE:

Locator Maps







MORE INFO ONLINE:

Aerial Maps







MORE INFO ONLINE:

LISTING REPRESENTATIVE For more information contact:



Representative Jessica Groover

Mobile (850) 464-1303

Email jgroover@mossyoakproperties.com

Address 145 NW Cantey Avenue

City / State / Zip Madison, FL 32340

<u>NOTES</u>



MORE INFO ONLINE:

NOTES



MORE INFO ONLINE:

DISCLAIMERS

Information in this brochure is provided solely for information purposes and does not constitute an offer to sell or advertise real estate outside the states in which broker or agent licensed. The information presented has been obtained from sources deemed to be reliable, but is not guaranteed or warranted by the agent, broker, or the sellers of these properties. This offering is subject to errors, omissions, prior sale, price change, correction or withdrawal from the market without notice. All references to age, square footage, income, expenses, acreage, carrying capacity, and land classification, etc. are approximate. Prospective buyers are chargeable with and expected to conduct their own independent investigation of the information and the property and to rely only on those results. Sellers reserve the right to accept or reject any and all offers without liability to any buyer or cooperating broker.

Maps are provided for illustration purposes only, the accuracy is not warranted. Parcels on interactive maps are not adjusted to match aerial backgrounds. This information is for reference purposes only and is not a legal document. Data maps contain errors. The seller and seller's agent are making known to all potential buyers that there may be variations between the location of the existing fence lines and the legal description of the deeded property. Seller and seller's agent make no warranties with regard to the location of the fence lines in relationship to the deeded property lines, nor does the Seller make any warranties or representations with regard to the specific acreage contained within the fenced property lines. Seller is selling the property in an "as is" condition, which includes the location of the fences as they exist. Boundaries shown on the accompanying maps are approximate, based on county parcel data. The maps are not to scale. The accuracy of the maps is not guaranteed. Prospective buyers are encouraged to verify fence lines, deeded property lines and acreages using a licensed surveyor at their own expense.



MORE INFO ONLINE:

Mossy Oak Properties Southern Land & Homes, LLC 145 NW Cantry Avenue Madison, FL 32340 (850) 973-2200 MossyOakProperties.com



MORE INFO ONLINE: