5 acres located in Trousdale County, Tennessee 0 Oglesby Rd Hartsville, TN 37074

\$69,900 5± Acres Trousdale County









SUMMARY

Address

0 Oglesby Rd

City, State Zip

Hartsville, TN 37074

County

Trousdale County

Турє

Hunting Land, Recreational Land, Undeveloped Land, Timberland

Latitude / Longitude

36.395366 / -86.091192

Acreage

5

Price

\$69,900

Property Website

https://www.mossyoakproperties.com/property/5-acres-located-introusdale-county-tennessee-trousdale-tennessee/42145/










PROPERTY DESCRIPTION

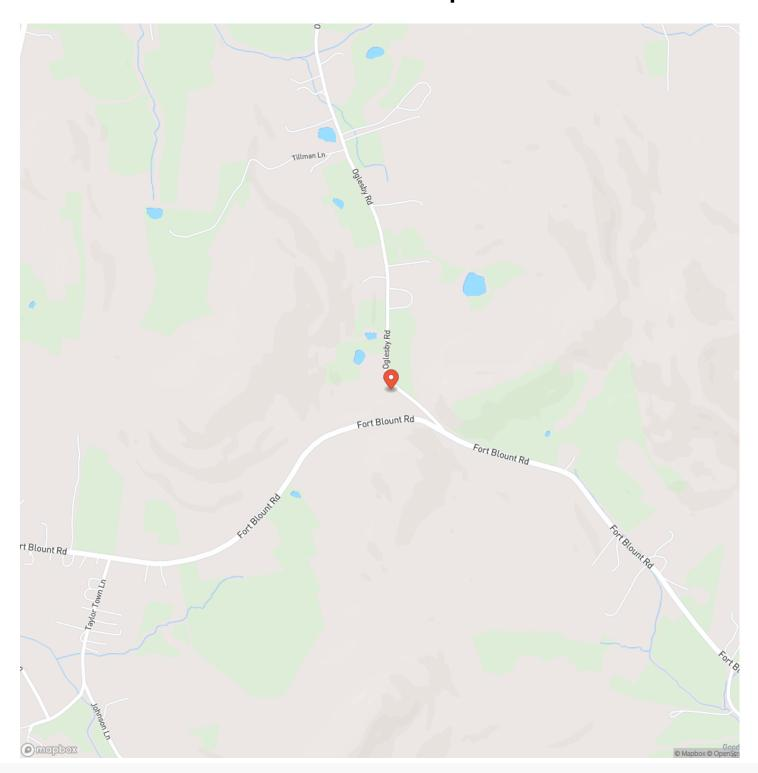
This very nice 5 acre tract located only minutes outside Hartsville. The property is all wooded. This property would make a nice tract to be your future home. Water and electric available at the road. For additional information or to schedule a showing contact Josh Smith at 615 388-3091 or josh@mossyoakproperties.com





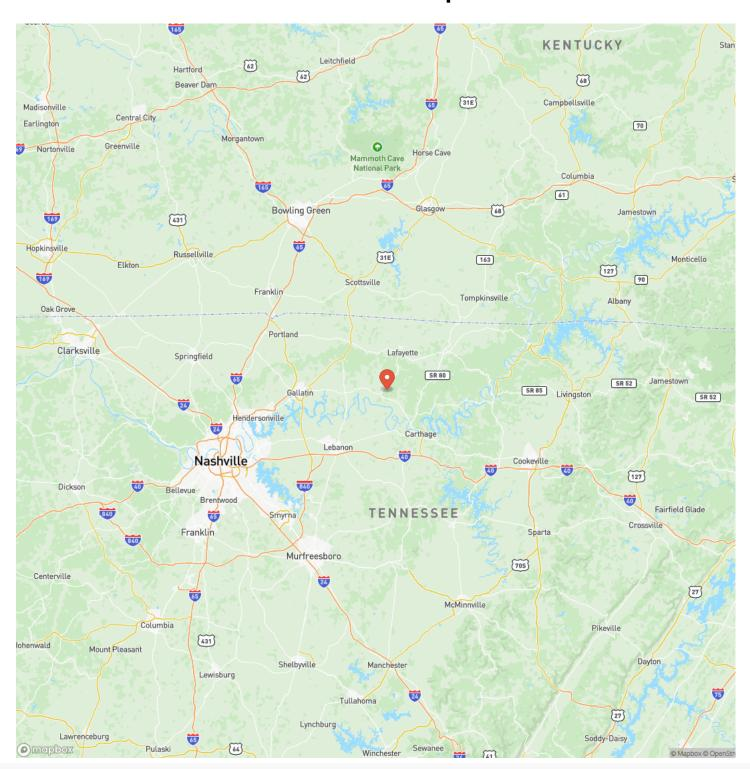


Locator Map



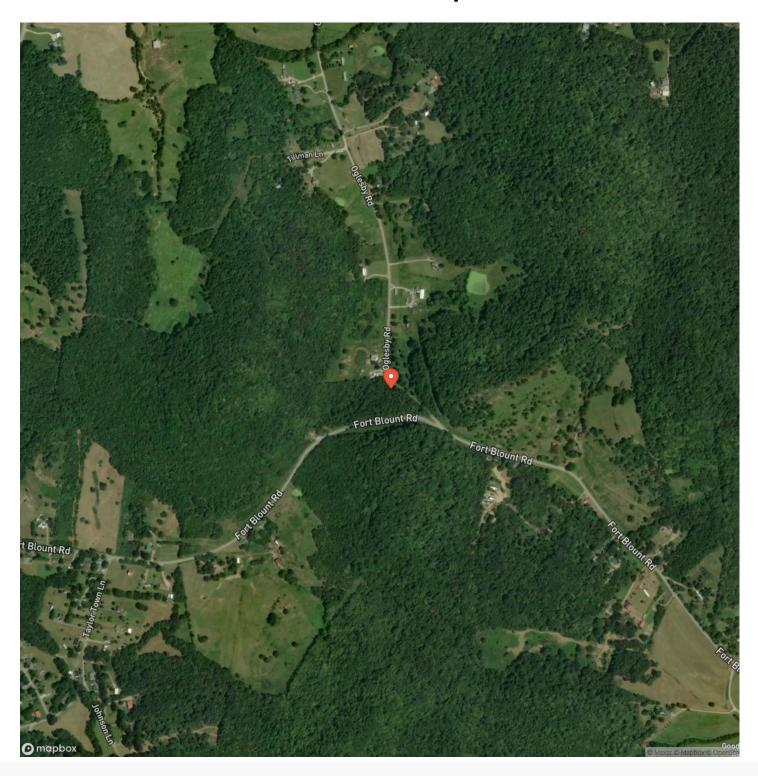


Locator Map





Satellite Map





LISTING REPRESENTATIVE For more information contact:



Representative

Josh Smith

Mobile

(615) 388-3091

Email

josh@mossyoakproperties.com

Address

706 Columbia Avenue

City / State / Zip Franklin, TN 37204

<u>NOTES</u>			



<u>IOTES</u>	
	—
	_
	—
	_
	_
	_



DISCLAIMERS

Information in this brochure is provided solely for information purposes and does not constitute an offer to sell or advertise real estate outside the states in which broker or agent licensed. The information presented has been obtained from sources deemed to be reliable, is not guaranteed or warranted by the agent, broker, or the sellers of these properties. This offering is subject to errors, omissions, prior sale, price change, correction or withdrawal from the market without notice. All references to age, square footage, income, expenses, acreage, carrying capacity, and land classification, etc. are approximate. Prospective buyers are chargeable with and expected to conduct their own independent investigation of the information and the property and to rely only on those results. Sellers reserve the right to acc or reject any and all offers without liability to any buyer or cooperating broker.

Maps are provided for illustration purposes only, the accuracy is not warranted. Parcels on interactive maps are not adjusted to match at backgrounds. This information is for reference purposes only and is not a legal document. Data maps contain errors. The seller and selle agent are making known to all potential buyers that there may be variations between the location of the existing fence lines and the lega description of the deeded property. Seller and seller's agent make no warranties with regard to the location of the fence lines in relations to the deeded property lines, nor does the Seller make any warranties or representations with regard to the specific acreage contained within the fenced property lines. Seller is selling the property in an "as is" condition, which includes the location of the fences as they exis Boundaries shown on the accompanying maps are approximate, based on county parcel data. The maps are not to scale. The accuracy o the maps is not guaranteed. Prospective buyers are encouraged to verify fence lines, deeded property lines and acreages using a license surveyor at their own expense.



Mossy Oak Properties Tennessee Land & Farm 1276 Lewisburg Pike Ste. B Franklin, TN 37064 (615) 879-8282 www.mossyoakproperties.com

