722.7 Acre Hunting/ Investment Property in Henry County 0 Copper Spring Road Springville, TN 38256

\$1,500,000 722.700± Acres Henry County





MORE INFO ONLINE:

722.7 Acre Hunting/ Investment Property in Henry County Springville, TN / Henry County

SUMMARY

Address 0 Copper Spring Road

City, State Zip Springville, TN 38256

County Henry County

Type Hunting Land, Timberland, Recreational Land

Latitude / Longitude 36.21571 / -88.152024

Taxes (Annually) 1802

Acreage 722.700

Price \$1,500,000

Property Website

https://www.mossyoakproperties.com/property/722-7-acrehunting-investment-property-in-henry-county-henrytennessee/30598/





MORE INFO ONLINE:

PROPERTY DESCRIPTION

This large 722.7-acre investment, hunting and/or timber tract, is located approximately halfway between Paris and Camden.. It is covered in Whitetail and Wild turkey, this property has also had a duck hole that is tillable. It's located a few minutes from the Gin Creek WMA and Gin Creek actually runs across the southern portion of the property. The property has property currently has a hardwood timber contract on it that runs through mid-July 2023. The property will still have a large amount of tall, mature pines. There are several open areas that could be used as food plots. Power is located on the road near the entrance to the property. It's located minutes from the Big Sandy River. 20 minutes from Paris Landing State Park and Marina on Kentucky Lake.

For More information contact:

Chris Dowdy,

615-506-0776 , cdowdy@mossyoakproperties.com

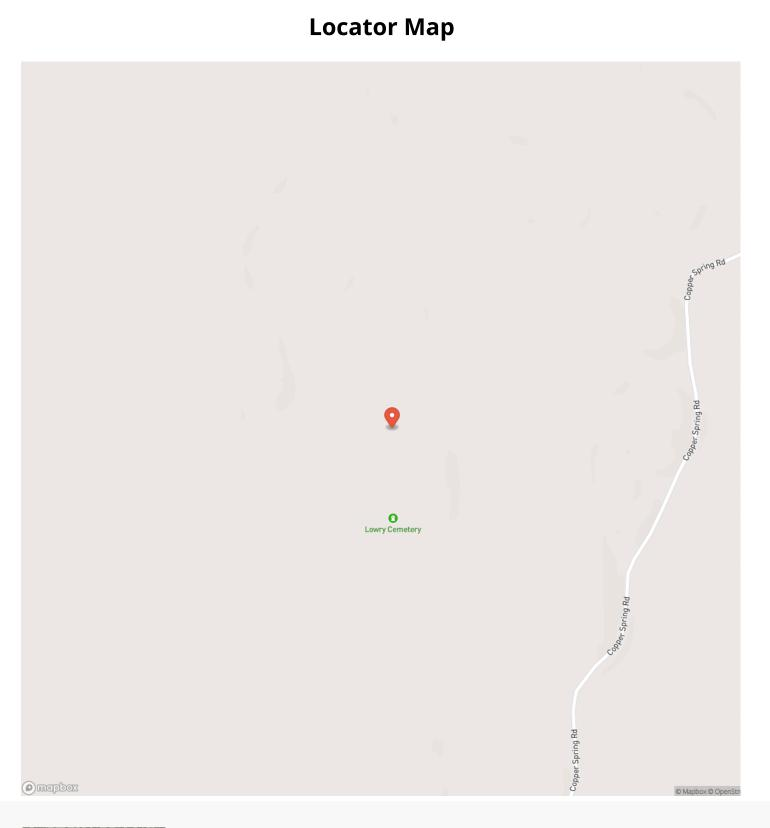


722.7 Acre Hunting/ Investment Property in Henry County Springville, TN / Henry County



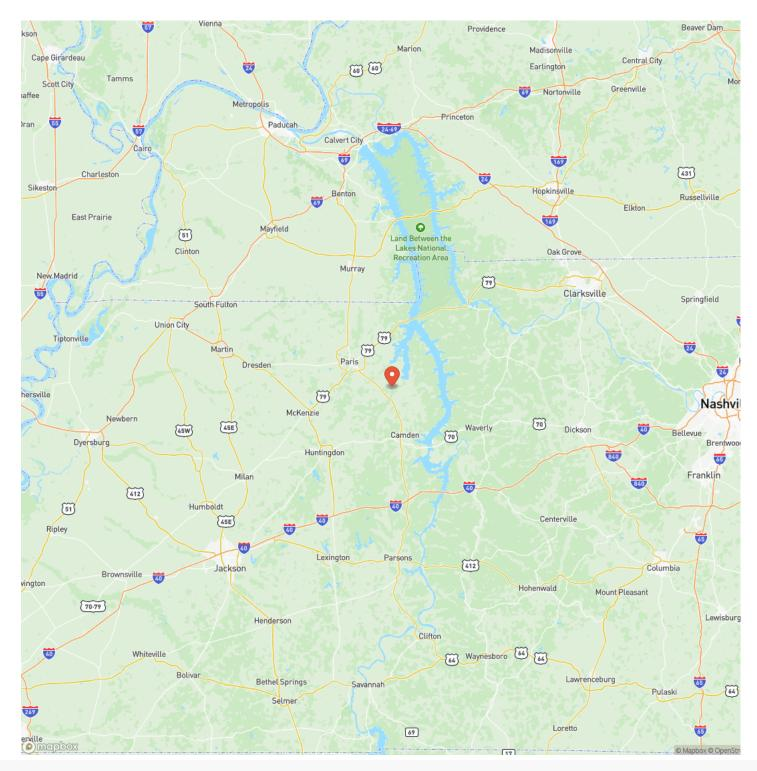


MORE INFO ONLINE:





MORE INFO ONLINE:

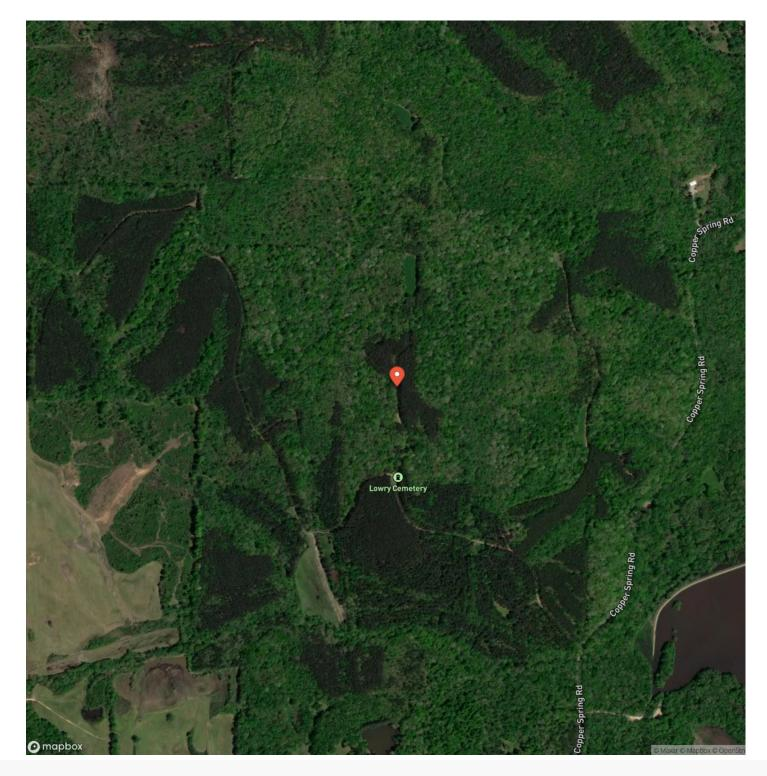


Locator Map





Satellite Map





MORE INFO ONLINE:

LISTING REPRESENTATIVE For more information contact:



Representative

Chris Dowdy

Mobile (615) 506-0776

Office (615) 879-8282

Email cdowdy@mossyoakproperties.com

Address 714 "A" Donelson Pkwy

City / State / Zip Dover, TN 37058

<u>NOTES</u>



MORE INFO ONLINE:

NOTES	



MORE INFO ONLINE:

DISCLAIMERS

Information in this brochure is provided solely for information purposes and does not constitute an offer to sell or advertise real estate outside the states in which broker or agent licensed. The information presented has been obtained from sources deemed to be reliable, but is not guaranteed or warranted by the agent, broker, or the sellers of these properties. This offering is subject to errors, omissions, prior sale, price change, correction or withdrawal from the market without notice. All references to age, square footage, income, expenses, acreage, carrying capacity, and land classification, etc. are approximate. Prospective buyers are chargeable with and expected to conduct their own independent investigation of the information and the property and to rely only on those results. Sellers reserve the right to accept or reject any and all offers without liability to any buyer or cooperating broker.

Maps are provided for illustration purposes only, the accuracy is not warranted. Parcels on interactive maps are not adjusted to match aerial backgrounds. This information is for reference purposes only and is not a legal document. Data maps contain errors. The seller and seller's agent are making known to all potential buyers that there may be variations between the location of the existing fence lines and the legal description of the deeded property. Seller and seller's agent make no warranties with regard to the location of the fence lines in relationship to the deeded property lines, nor does the Seller make any warranties or representations with regard to the specific acreage contained within the fenced property lines. Seller is selling the property in an "as is" condition, which includes the location of the fences as they exist. Boundaries shown on the accompanying maps are approximate, based on county parcel data. The maps are not to scale. The accuracy of the maps is not guaranteed. Prospective buyers are encouraged to verify fence lines, deeded property lines and acreages using a licensed surveyor at their own expense.



Mossy Oak Properties Tennessee Land & Farm 1276 Lewisburg Pike Ste. B Franklin, TN 37064 (615) 879-8282 www.mossyoakproperties.com

