5 acre buildable lot located minutes from Lake Barkley! 0 Pleasant Hill Drive Dover, TN 37058 \$50,000 5± Acres Stewart County









#### **SUMMARY**

#### **Address**

0 Pleasant Hill Drive Lot #3

#### City, State Zip

Dover, TN 37058

#### County

**Stewart County** 

Undeveloped Land

#### Latitude / Longitude

36.542025 / -87.851908

#### Taxes (Annually)

180

#### **Acreage**

#### Price


\$50,000

#### **Property Website**

https://www.mossyoakproperties.com/property/5-acre-buildable-lotlocated-minutes-from-lake-barkley-stewart-tennessee/39357/









#### **PROPERTY DESCRIPTION**

Beautiful and private, with No restrictions and no HOA, Lot #3 of three. 5 +/- acre wooded buildable lot located on Pleasant Hill Road in Dover. Power, high-speed fiber internet, and water are located on Pleasant Hill, Road. The tract is newly surveyed. Located just a few minutes from Lake Barkley and the Cumberland River and 5 minutes from the boat ramp at Blue Creek. 10 minutes from Downtown Dov 20 minutes from Land Between the Lakes, and approximately 45 minutes from Clarksville.


For more information contact:

Chris Dowdy

615-506-0776

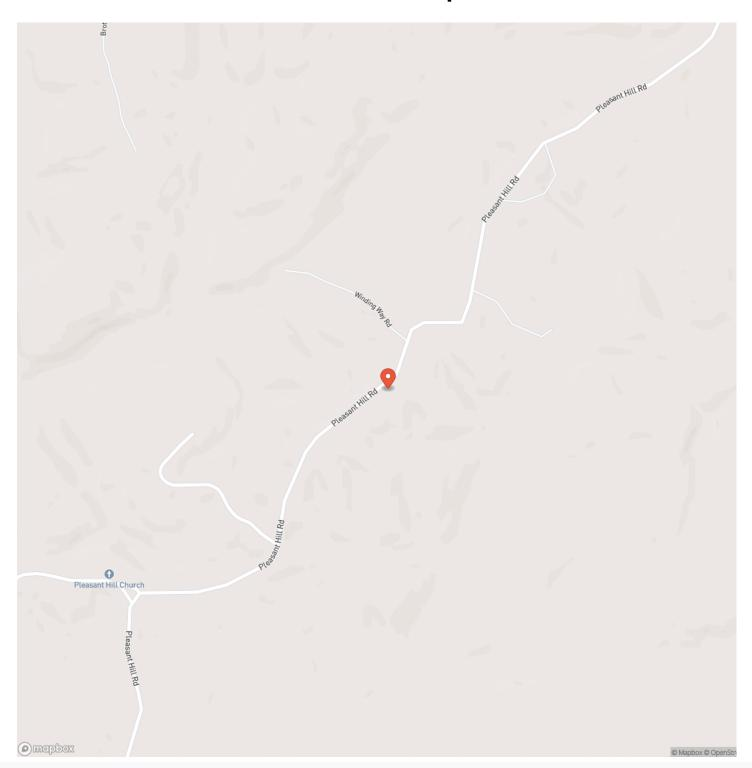
cdowdy@mossyoakproperties.com





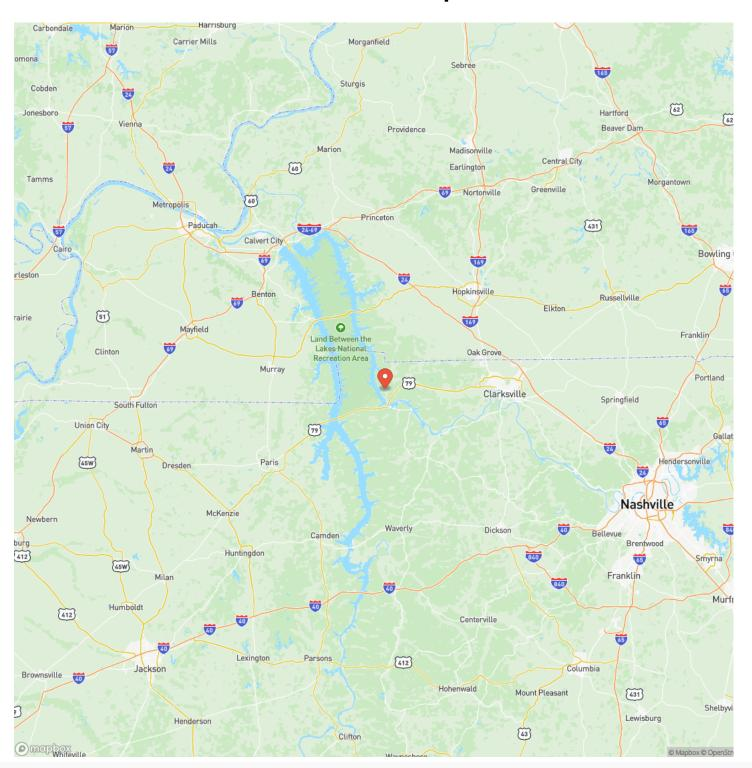


# **Locator Map**






## **Locator Map**





# **Satellite Map**





# LISTING REPRESENTATIVE For more information contact:



Representative

Chris Dowdy

Mobile

(615) 506-0776

Office

(615) 879-8282

Email

cdowdy@mossyoakproperties.com

**Address** 

714 "A" Donelson Pkwy

City / State / Zip

Dover, TN 37058

<u>NOTES</u>			
_			



<u>IOTES</u>	
	—
	_
	—
	_
	_
	_



#### **DISCLAIMERS**

Information in this brochure is provided solely for information purposes and does not constitute an offer to sell or advertise real estate outside the states in which broker or agent licensed. The information presented has been obtained from sources deemed to be reliable, is not guaranteed or warranted by the agent, broker, or the sellers of these properties. This offering is subject to errors, omissions, prior sale, price change, correction or withdrawal from the market without notice. All references to age, square footage, income, expenses, acreage, carrying capacity, and land classification, etc. are approximate. Prospective buyers are chargeable with and expected to conduct their own independent investigation of the information and the property and to rely only on those results. Sellers reserve the right to acc or reject any and all offers without liability to any buyer or cooperating broker.

Maps are provided for illustration purposes only, the accuracy is not warranted. Parcels on interactive maps are not adjusted to match at backgrounds. This information is for reference purposes only and is not a legal document. Data maps contain errors. The seller and selle agent are making known to all potential buyers that there may be variations between the location of the existing fence lines and the lega description of the deeded property. Seller and seller's agent make no warranties with regard to the location of the fence lines in relations to the deeded property lines, nor does the Seller make any warranties or representations with regard to the specific acreage contained within the fenced property lines. Seller is selling the property in an "as is" condition, which includes the location of the fences as they exis Boundaries shown on the accompanying maps are approximate, based on county parcel data. The maps are not to scale. The accuracy o the maps is not guaranteed. Prospective buyers are encouraged to verify fence lines, deeded property lines and acreages using a license surveyor at their own expense.



#### Mossy Oak Properties Tennessee Land & Farm 1276 Lewisburg Pike Ste. B Franklin, TN 37064 (615) 879-8282 www.mossyoakproperties.com

