2.28 Acre Tract in Humphreys County, Tennessee 0 Jack Saunders Road Waverly, TN 37815

\$35,000 2.280± Acres Humphreys County









### **SUMMARY**

**Address** 

0 Jack Saunders Road

City, State Zip

Waverly, TN 37815

County

**Humphreys County** 

Type

Lot

Latitude / Longitude

36.191545 / -87.885861

Taxes (Annually)

145

**HOA (Annually)** 

500

Acreage

2.280

Price

\$35,000

### **Property Website**

https://www.mossyoakproperties.com/property/2-28-acre-tract-in-humphreys-county-tennessee-humphreys-tennessee/43980/









### **PROPERTY DESCRIPTION**

This beautiful 2.28-acre lot is in the quiet Lakewood Ranches development on Beautiful Kentucky Lake. The lot is level near the road and rolls down to a valley in the back. Electricity is at the property line. The lot is approximately 5 minutes from the boat ramp at Eagle Bay Marina and a 10-minute drive to downtown Waverly. The is a public white sand beach near the marina. Lakewood Ranches' amenities include a 120 acres common area with a community pavilion and two private ponds. The lot is in an HOA; dues are \$500 annually.

For more information, contact:

Chris Dowdy-Affiliate Broker

615-506-0776

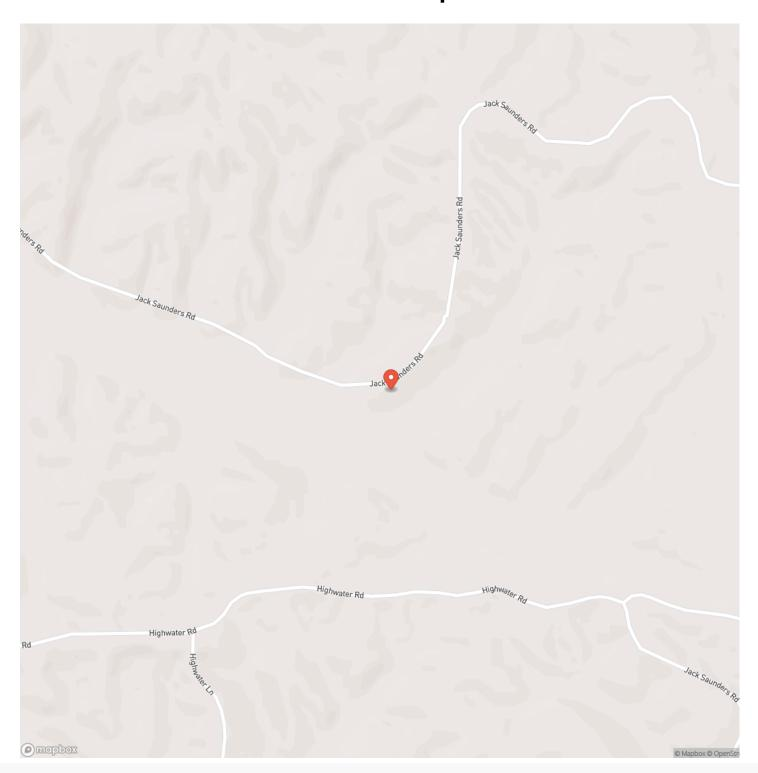
cdowdy@mossyoakproperties.com





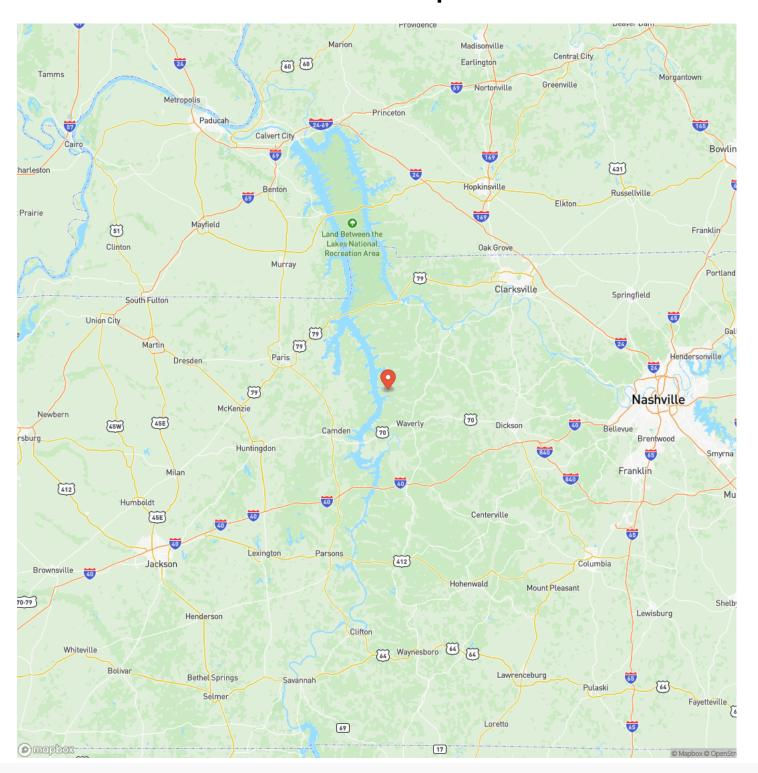


## **Locator Map**






### **Locator Map**





## **Satellite Map**





## LISTING REPRESENTATIVE For more information contact:



### Representative

Chris Dowdy

### Mobile

(615) 506-0776

### Office

(615) 879-8282

#### Email

cdowdy @mossyoak properties.com

### Address

714 "A" Donelson Pkwy

### City / State / Zip

Dover, TN 37058

<u>NOTES</u>			



<u>NOTES</u>	
	_



### **DISCLAIMERS**

Information in this brochure is provided solely for information purposes and does not constitute an offer to sell or advertise real estate outside the states in which broker or agent licensed. The information presented has been obtained from sources deemed to be reliable, but is not guaranteed or warranted by the agent, broker, or the sellers of these properties. This offering is subject to errors, omissions, prior sale, price change, correction or withdrawal from the market without notice. All references to age, square footage, income, expenses, acreage, carrying capacity, and land classification, etc. are approximate. Prospective buyers are chargeable with and expected to conduct their own independent investigation of the information and the property and to rely only on those results. Sellers reserve the right to accept or reject any and all offers without liability to any buyer or cooperating broker.

Maps are provided for illustration purposes only, the accuracy is not warranted. Parcels on interactive maps are not adjusted to match aerial backgrounds. This information is for reference purposes only and is not a legal document. Data maps contain errors. The seller and seller's agent are making known to all potential buyers that there may be variations between the location of the existing fence lines and the legal description of the deeded property. Seller and seller's agent make no warranties with regard to the location of the fence lines in relationship to the deeded property lines, nor does the Seller make any warranties or representations with regard to the specific acreage contained within the fenced property lines. Seller is selling the property in an "as is" condition, which includes the location of the fences as they exist. Boundaries shown on the accompanying maps are approximate, based on county parcel data. The maps are not to scale. The accuracy of the maps is not guaranteed. Prospective buyers are encouraged to verify fence lines, deeded property lines and acreages using a licensed surveyor at their own expense.



### Mossy Oak Properties Tennessee Land & Farm 1276 Lewisburg Pike Ste. B Franklin, TN 37064 (615) 879-8282 www.mossyoakproperties.com

