11+/- Acres, Near Jordan Boat Marina on Norfork Lake, Baxter County, Arkansas McCoy Trail Jordan, AR 72519

\$29,900 11± Acres Baxter County







SUMMARY

Address

McCoy Trail

City, State Zip

Jordan, AR 72519

County

Baxter County

Type

Lot, Undeveloped Land, Recreational Land

Latitude / Longitude

35.9417534 / -91.5483762

Taxes (Annually)

30

Acreage

11

Price

\$29,900

Property Website

https://www.mossyoakproperties.com/property/11-acres-nearjordan-boat-marina-on-norfork-lake-baxter-county-arkansasbaxter-arkansas/29921/









PROPERTY DESCRIPTION


GREAT BUILDING SITE NEAR NORFORK LAKE!! This is a property that is so close to Norfork Lake and the White River! Great building sites! This is 11 +/- Acres, wooded just off of McCoy trail and is a great place to build a cabin and in a great location near the water. There is a small creek on property and power lines do run through property which make it excellent for hunting! This property is only 2.5 +/- miles to the Norfork Dam, only 3.8 +/- miles to the Jordan Marina and only 11 +/- miles from Calico Rock and the White River! Great location! Listed with Mossy Oak Properties Strawberry River Land & Homes, 870-495-2123. Call Brayden Welch, 870-217-6727 or Pamela Welch, 870-897-0700 to set up a time to view the property. Equal housing opportunity. www.ArkansasLandAndHomes.us. **Owner Finance is available.**














Locator Map






Locator Map





Satellite Map





LISTING REPRESENTATIVE

For more information contact:



Representative

Brayden Welch

Mobile

(870) 217-6727

Office

(870) 495-2123

Email

bwelch @mossyoak properties.com

Address

520 N Main

City / State / Zip

Cave City, AR 72521

<u>NOTES</u>			



<u>NOTES</u>								



DISCLAIMERS

Information in this brochure is provided solely for information purposes and does not constitute an offer to sell or advertise real estate outside the states in which broker or agent licensed. The information presented has been obtained from sources deemed to be reliable, but is not guaranteed or warranted by the agent, broker, or the sellers of these properties. This offering is subject to errors, omissions, prior sale, price change, correction or withdrawal from the market without notice. All references to age, square footage, income, expenses, acreage, carrying capacity, and land classification, etc. are approximate. Prospective buyers are chargeable with and expected to conduct their own independent investigation of the information and the property and to rely only on those results. Sellers reserve the right to accept or reject any and all offers without liability to any buyer or cooperating broker.

Maps are provided for illustration purposes only, the accuracy is not warranted. Parcels on interactive maps are not adjusted to match aerial backgrounds. This information is for reference purposes only and is not a legal document. Data maps contain errors. The seller and seller's agent are making known to all potential buyers that there may be variations between the location of the existing fence lines and the legal description of the deeded property. Seller and seller's agent make no warranties with regard to the location of the fence lines in relationship to the deeded property lines, nor does the Seller make any warranties or representations with regard to the specific acreage contained within the fenced property lines. Seller is selling the property in an "as is" condition, which includes the location of the fences as they exist. Boundaries shown on the accompanying maps are approximate, based on county parcel data. The maps are not to scale. The accuracy of the maps is not guaranteed. Prospective buyers are encouraged to verify fence lines, deeded property lines and acreages using a licensed surveyor at their own expense.



MORE INFO ONLINE:

Mossy Oak Properties Strawberry River Land and Homes
520 N Main
Cave City, AR 72521
(870) 495-2123
MossyOakProperties.com

