Boone County 15 Acres 000 Stonington Rd Omaha, AR 72662 \$45,000 15± Acres Boone County







MORE INFO ONLINE:

Boone County 15 Acres Omaha, AR / Boone County

SUMMARY

Address 000 Stonington Rd

City, State Zip Omaha, AR 72662

County Boone County

Type Undeveloped Land

Latitude / Longitude 36.476503 / -93.112685

Taxes (Annually) 396


Acreage 15

Price \$45,000

Property Website

https://mossyoakproperties.com/property/boonecounty-15-acres-boone-arkansas/29266/










MORE INFO ONLINE:

PROPERTY DESCRIPTION

This Property has paved road frontage and is located minutes from Bull Shoals , Taneycomo and Table Rock Lakes. With a little more clearing for a new cabin a beautiful Ozark Mountain view can be had. Abundant wildlife can be found on this property and the surrounding area. Branson Mo driving distance is 30 minutes and Harrison Ar is 35 minutes. Plenty of opportunity to build trails and explore your own paradise. If you are searching for a recreational property that isn't buried down 5 miles of dirt road this is it. Make your appointment to view the property today. (1/2 INT MINERAL RIGHTS TO S10 ACRES are reserved.)

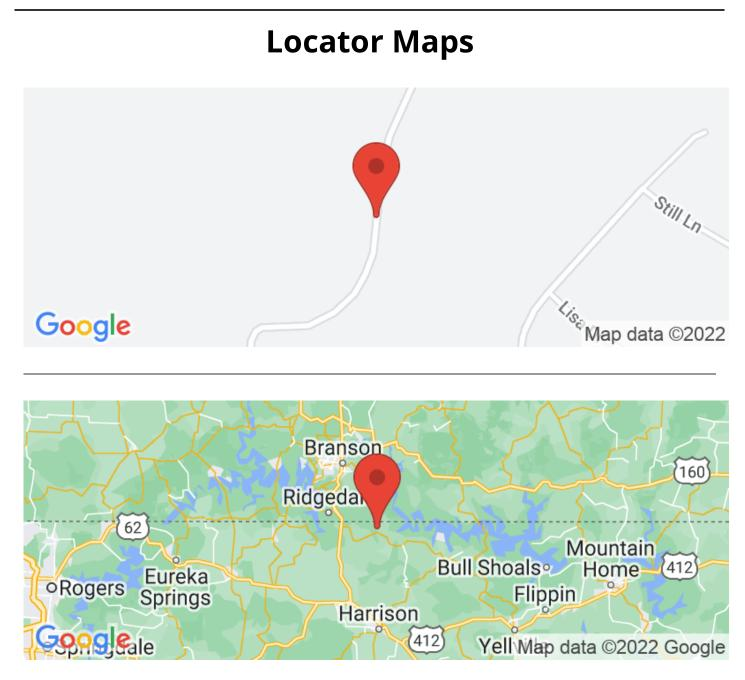


Boone County 15 Acres Omaha, AR / Boone County



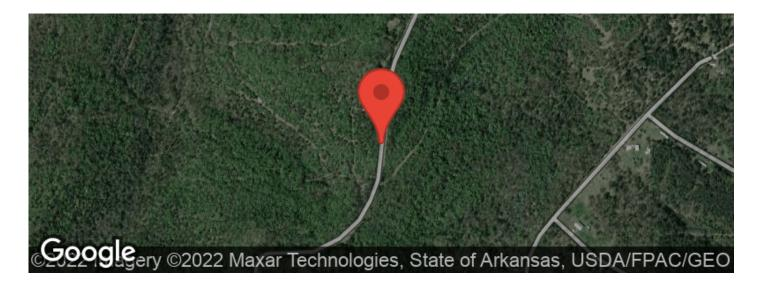


MORE INFO ONLINE:





Aerial Maps







LISTING REPRESENTATIVE

For more information contact:



IMAGE NOT AVAILABLE

Representative Jack Mooney

Mobile (870) 365-8927

Office (417) 934-5263

Email jmooney@mossyoakproperties.com

Address 412 W US 60 Ste E

City / State / Zip Mountain View, MO 65548

<u>NOTES</u>



MORE INFO ONLINE:

<u>NOTES</u>

	_



DISCLAIMERS

Information in this brochure is provided solely for information purposes and does not constitute an offer to sell or advertise real estate outside the states in which broker or agent licensed. The information presented has been obtained from sources deemed to be reliable, but is not guaranteed or warranted by the agent, broker, or the sellers of these properties. This offering is subject to errors, omissions, prior sale, price change, correction or withdrawal from the market without notice. All references to age, square footage, income, expenses, acreage, carrying capacity, and land classification, etc. are approximate. Prospective buyers are chargeable with and expected to conduct their own independent investigation of the information and the property and to rely only on those results. Sellers reserve the right to accept or reject any and all offers without liability to any buyer or cooperating broker.

Maps are provided for illustration purposes only, the accuracy is not warranted. Parcels on interactive maps are not adjusted to match aerial backgrounds. This information is for reference purposes only and is not a legal document. Data maps contain errors. The seller and seller's agent are making known to all potential buyers that there may be variations between the location of the existing fence lines and the legal description of the deeded property. Seller and seller's agent make no warranties with regard to the location of the fence lines in relationship to the deeded property lines, nor does the Seller make any warranties or representations with regard to the specific acreage contained within the fenced property lines. Seller is selling the property in an "as is" condition, which includes the location of the fences as they exist. Boundaries shown on the accompanying maps are approximate, based on county parcel data. The maps are not to scale. The accuracy of the maps is not guaranteed. Prospective buyers are encouraged to verify fence lines, deeded property lines and acreages using a licensed surveyor at their own expense.



Mossy Oak Properties Mozark Realty 947 N. Westwood Blvd. Poplar Bluff, MO 63901 (573) 712-2252 MossyOakProperties.com



MORE INFO ONLINE: