Gated Home on 5 Level Acres! 129 Upper Station Camp Creek Rd Gallatin, TN 37066

\$1,150,000 5.010± Acres Sumner County









Gated Home on 5 Level Acres! Gallatin, TN / Sumner County

SUMMARY

Address

129 Upper Station Camp Creek Rd

City, State Zip

Gallatin, TN 37066

County

Sumner County

Type

Residential Property

Latitude / Longitude

36.386122 / -86.563032

Taxes (Annually)

3317

Dwelling Square Feet

3550

Bedrooms / Bathrooms

3/2.5

Acreage

5.010

Price

\$1,150,000

Property Website

https://www.mossyoakproperties.com/property/gated-home-on-5-level-acres-sumner-tennessee/53191/









Gated Home on 5 Level Acres! Gallatin, TN / Sumner County

PROPERTY DESCRIPTION

Gated Home on 5 Level Acres! Excellent location; Liberty Creek Schools; Nicely appointed home featuring a vaulted living room with gas fireplace and built-ins, Formal Dining Room, Eat-in Kitchen with Pantry, Primary Bedroom with bath and walk-in closet on main level. Large Bonus Room with wet bar and half bath over garage. Two guest suites with large walk-in closets, small office and additional storage on the upper level. Vaulted living room, kitchen, and primary bedroom all open to the covered back porch leading to the large stone patio and gardens. Attached 2 car garage with extra storage area. 60X40 metal building features 792 SF of office space with half bath. Office area has fresh paint and new flooring. Fenced area behind the metal building for garden or pasture.

Terry would be honored to hear from you if you are considering purchasing and/or selling quality real estate.

Specialties: Land, Residential and Waterfront Properties

We serve these Middle Tennessee Counties: Sumner, Robertson, Davidson, Cheatham, Macon, Trousdale, Rutherford, Wilson, Williamson, Maury, Humphreys, Smith, Stewart, Moore, Franklin, Warren, Pickett, DeKalb, Wayne, Hickman, Grundy, Clay, Jackson, Fentress, Overton, Putnam, Houston, Perry, Lewis, Marshall, Bedford, Coffee, Van Buren, Cannon, White, Cumberland, Bledsoe, Lawrence, Giles, Lincoln



Gated Home on 5 Level Acres! Gallatin, TN / Sumner County







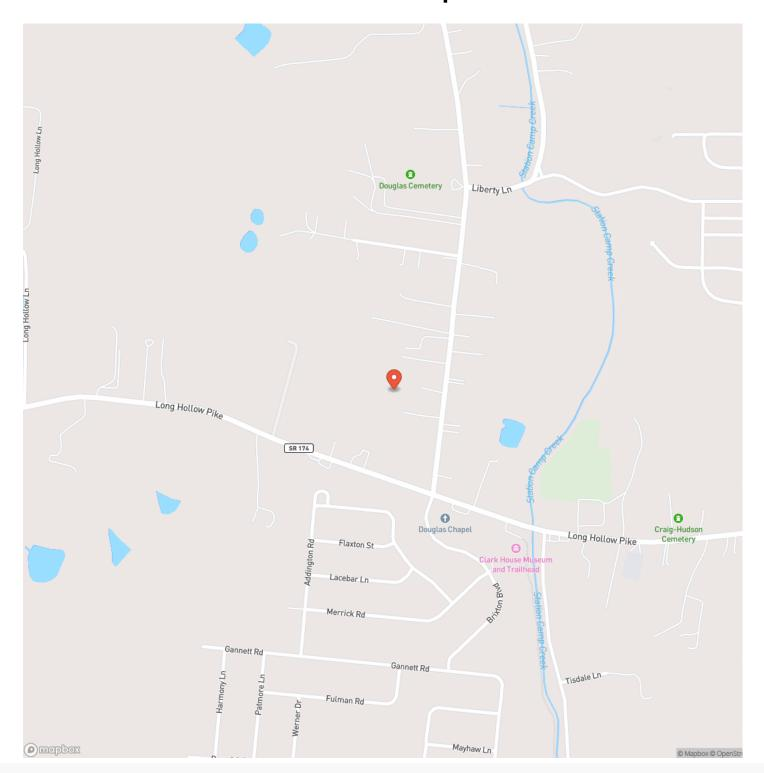






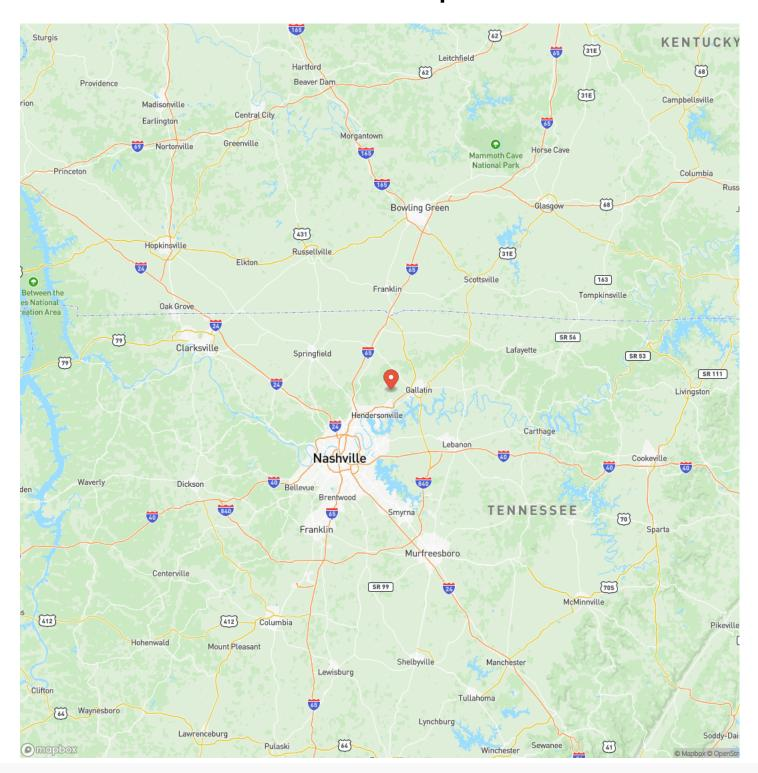


Locator Map



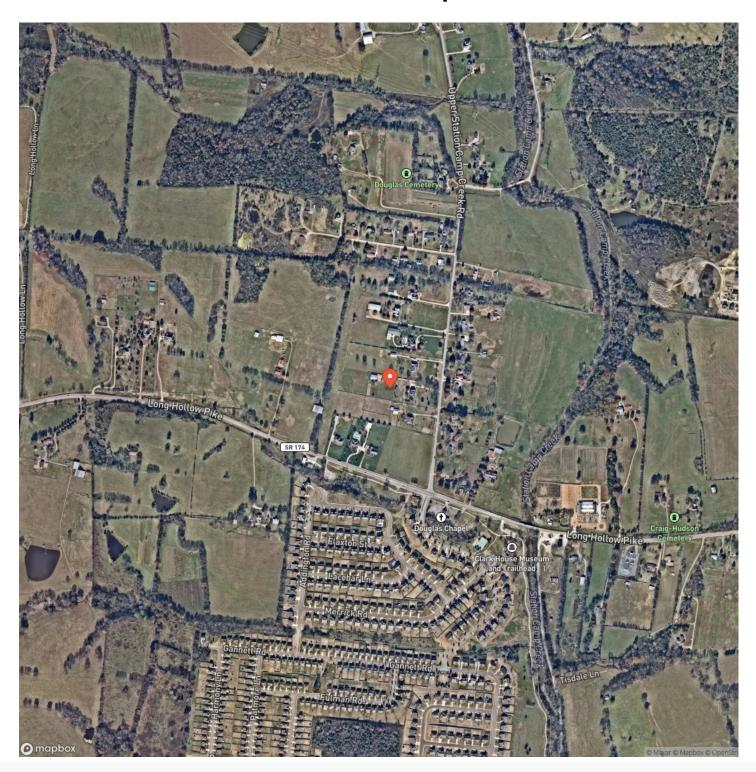


Locator Map





Satellite Map





Gated Home on 5 Level Acres! Gallatin, TN / Sumner County

LISTING REPRESENTATIVE For more information contact:



NOTEC

Representative

Terry Alexander

Mobile

(615) 584-8154

Office

(615) 879-8282

Email

terry@terryalexander.com

Address

1276 Lewisburg Pike Ste. B

City / State / Zip

Franklin, TN 37064

NOTES			
-			



<u>NOTES</u>	
	_



DISCLAIMERS

Information in this brochure is provided solely for information purposes and does not constitute an offer to sell or advertise real estate outside the states in which broker or agent licensed. The information presented has been obtained from sources deemed to be reliable, but is not guaranteed or warranted by the agent, broker, or the sellers of these properties. This offering is subject to errors, omissions, prior sale, price change, correction or withdrawal from the market without notice. All references to age, square footage, income, expenses, acreage, carrying capacity, and land classification, etc. are approximate. Prospective buyers are chargeable with and expected to conduct their own independent investigation of the information and the property and to rely only on those results. Sellers reserve the right to accept or reject any and all offers without liability to any buyer or cooperating broker.

Maps are provided for illustration purposes only, the accuracy is not warranted. Parcels on interactive maps are not adjusted to match aerial backgrounds. This information is for reference purposes only and is not a legal document. Data maps contain errors. The seller and seller's agent are making known to all potential buyers that there may be variations between the location of the existing fence lines and the legal description of the deeded property. Seller and seller's agent make no warranties with regard to the location of the fence lines in relationship to the deeded property lines, nor does the Seller make any warranties or representations with regard to the specific acreage contained within the fenced property lines. Seller is selling the property in an "as is" condition, which includes the location of the fences as they exist. Boundaries shown on the accompanying maps are approximate, based on county parcel data. The maps are not to scale. The accuracy of the maps is not guaranteed. Prospective buyers are encouraged to verify fence lines, deeded property lines and acreages using a licensed surveyor at their own expense.



Mossy Oak Properties Tennessee Land & Farm 1276 Lewisburg Pike Ste. B Franklin, TN 37064 (615) 879-8282 www.mossyoakproperties.com

