Crossover Ridge 105 Crossover Ridge Rd Fredericktown, MO 63645 \$319,900 11± Acres St. Francois County









# Crossover Ridge Fredericktown, MO / St. Francois County

### **SUMMARY**

Address

105 Crossover Ridge Rd

City, State Zip

Fredericktown, MO 63645

County

St. Francois County

Type

Recreational Land

Latitude / Longitude

37.6489 / -90.2336

Taxes (Annually)

1351

**Dwelling Square Feet** 

1226

**Bedrooms / Bathrooms** 

3 / 2.5

Acreage

11

Price

\$319,900

**Property Website** 

https://livingthedreamland.com/property/crossover-ridge-st-francois-missouri/33584/










### **PROPERTY DESCRIPTION**

If you want a home with a floor plan that just makes sense, with the added bonus of country living, this is the one for you! On the main level you will find your master bedroom and laundry area with the additional bedrooms and storage space in your partially finished, walkout basement. This home has both an attached and detached garage for your storage needs or somewhere to keep your fishing equipment for the pond that's stocked with catfish and perch. Call today to schedule your showing!



### Crossover Ridge Fredericktown, MO / St. Francois County







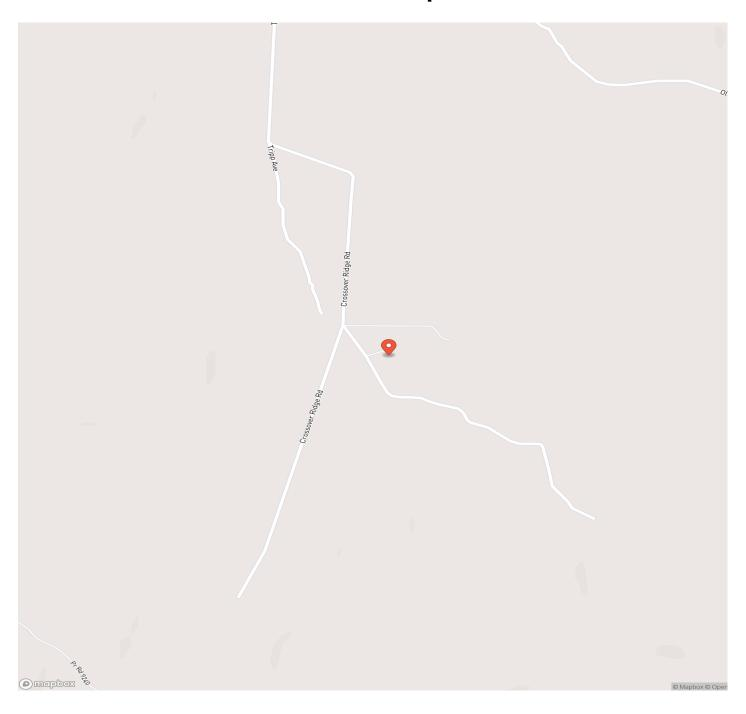






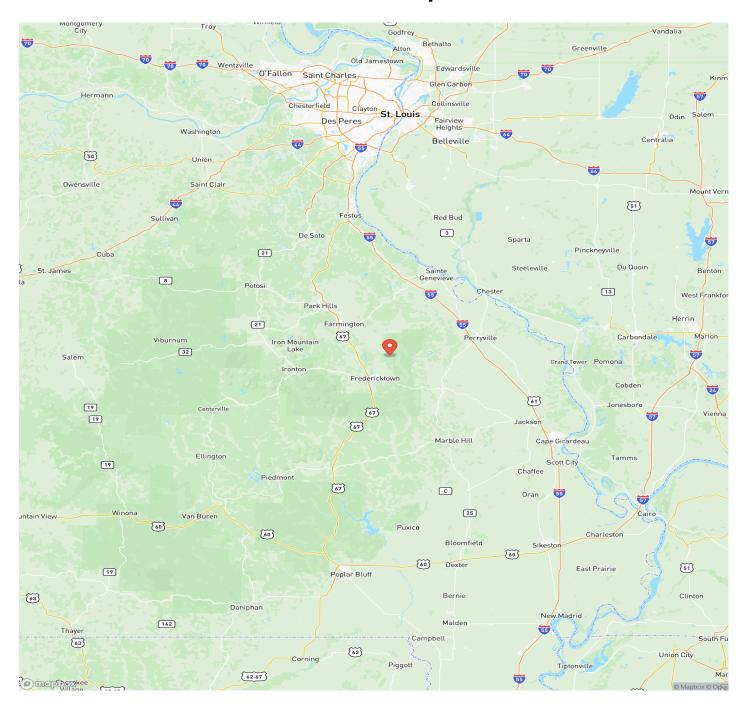


## **Locator Map**



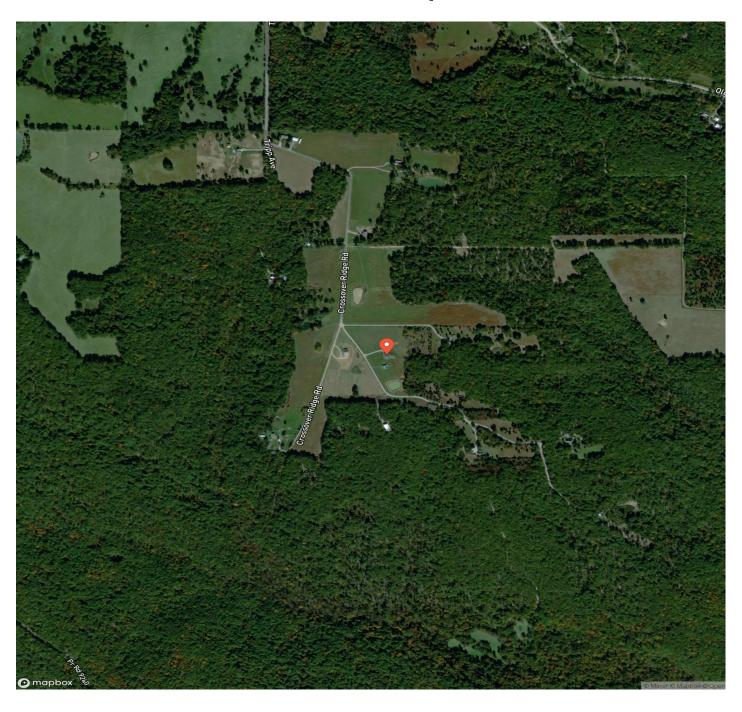


## **Locator Map**





# **Satellite Map**





### LISTING REPRESENTATIVE

For more information contact:



Representative

Lance Cureton

Mobile

(573) 561-4400

Email

lance@livingthedreamland.com

Address

515 S. Franklin St.

City / State / Zip

Cuba, MO 65453

<u>NOTES</u>			
_	_		



<u>NOTES</u>							



### **DISCLAIMERS**

Information in this brochure is provided solely for information purposes and does not constitute an offer to sell or advertise real estate outside the states in which broker or agent licensed. The information presented has been obtained from sources deemed to be reliable, but is not guaranteed or warranted by the agent, broker, or the sellers of these properties. This offering is subject to errors, omissions, prior sale, price change, correction or withdrawal from the market without notice. All references to age, square footage, income, expenses, acreage, carrying capacity, and land classification, etc. are approximate. Prospective buyers are chargeable with and expected to conduct their own independent investigation of the information and the property and to rely only on those results. Sellers reserve the right to accept or reject any and all offers without liability to any buyer or cooperating broker.

Maps are provided for illustration purposes only, the accuracy is not warranted. Parcels on interactive maps are not adjusted to match aerial backgrounds. This information is for reference purposes only and is not a legal document. Data maps contain errors. The seller and seller's agent are making known to all potential buyers that there may be variations between the location of the existing fence lines and the legal description of the deeded property. Seller and seller's agent make no warranties with regard to the location of the fence lines in relationship to the deeded property lines, nor does the Seller make any warranties or representations with regard to the specific acreage contained within the fenced property lines. Seller is selling the property in an "as is" condition, which includes the location of the fences as they exist. Boundaries shown on the accompanying maps are approximate, based on county parcel data. The maps are not to scale. The accuracy of the maps is not guaranteed. Prospective buyers are encouraged to verify fence lines, deeded property lines and acreages using a licensed surveyor at their own expense.



Living The Dream Outdoor Properties 515 S. Franklin St Cuba, MO 65453 (855) 289-3478 https://livingthedreamland.com/

