Log Home In Town 907 US Highway 60 Van Buren, MO 63965 \$273,000 0.650± Acres Carter County









Log Home In Town Van Buren, MO / Carter County

SUMMARY

Address

907 US Highway 60

City, State Zip

Van Buren, MO 63965

County

Carter County

Туре

Single Family, Recreational Land

Latitude / Longitude

37.000631 / -91.003551

Taxes (Annually)

731

Dwelling Square Feet

1600

Bedrooms / Bathrooms

4/2

Acreage

0.650

Price

\$273,000

Property Website

https://redcedarland.com/detail/log-home-in-town-carter-missouri/43116/







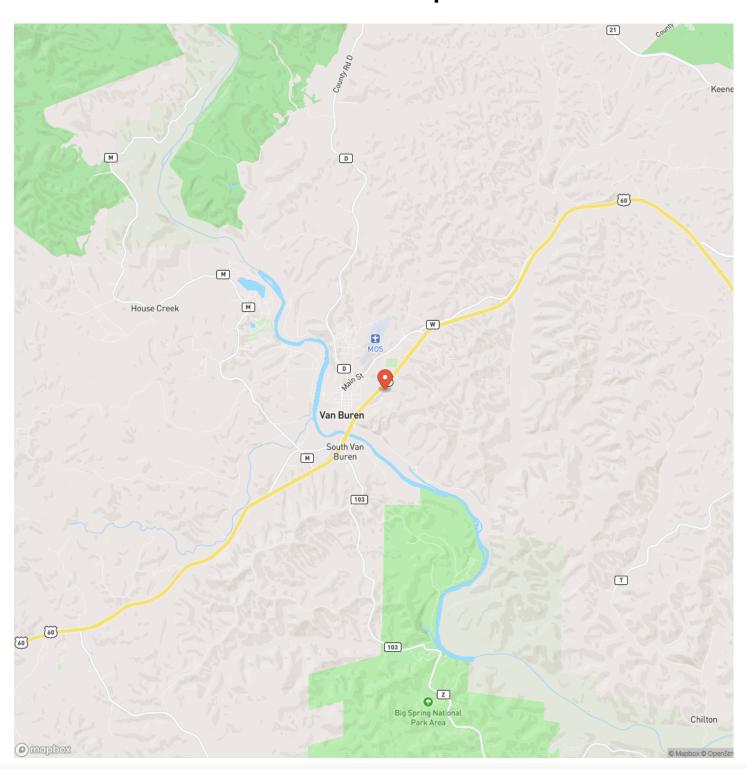


PROPERTY DESCRIPTION

Location, Location, Location! This 4-bedroom 2-bath Log Home is sitting within the city limits of the town of Van Buren. Nestled on a hillside overlooking the southern side of town this home is less than half a mile from everything this beautiful Ozarks town has to offer. There are two public boat ramps to access the amazing Current River, multiple places to grab something to eat and an incredible grocery store within walking distance of this home. If you're looking for a vacation home that could be utilized as a vacation rental this house is set up perfectly for that. If you're ready to leave the hustle and bustle and settle into an amazing, picturesque river town then this just might be the home for you. Don't miss your chance at this place!



Locator Map

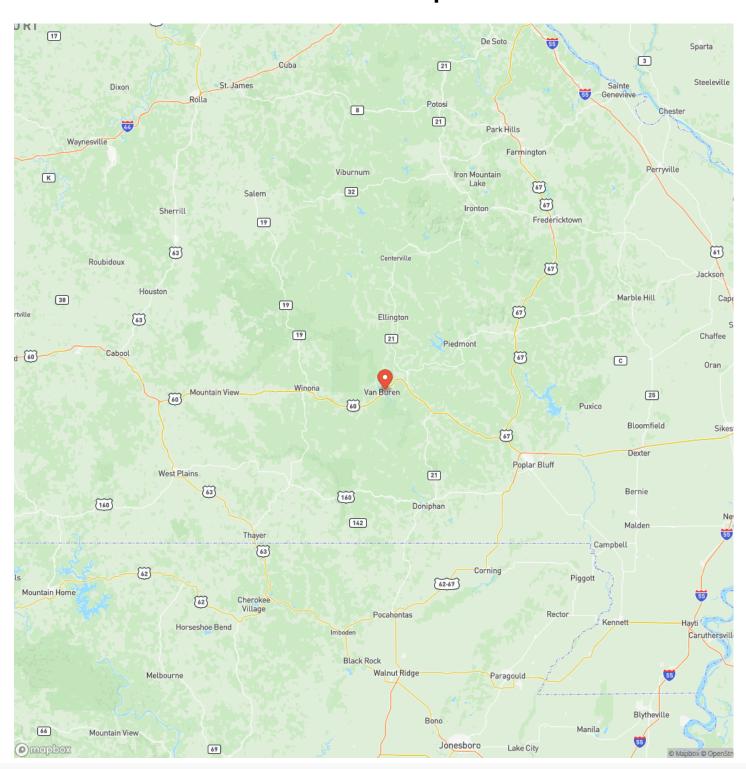




MORE INFO ONLINE:

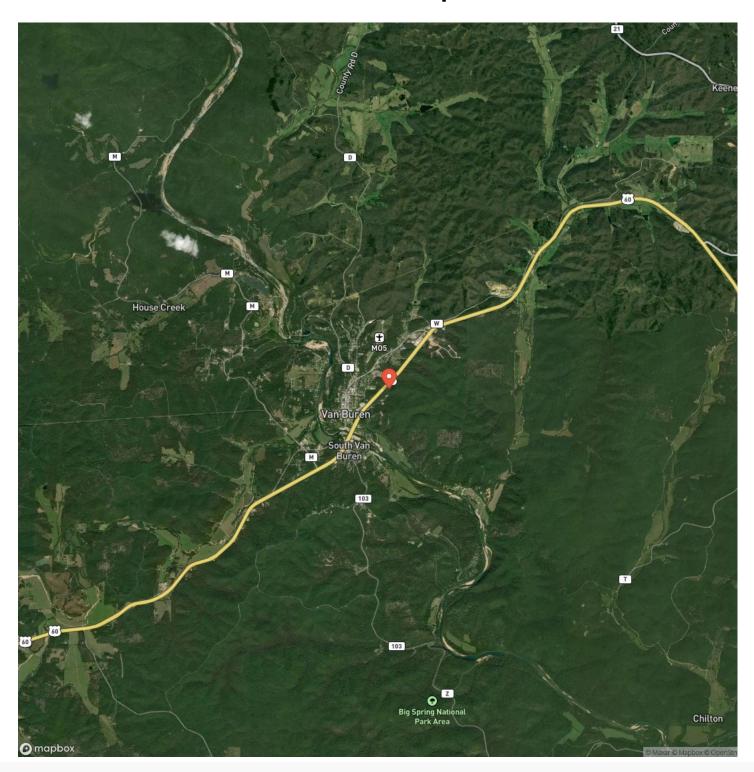
redcedarland.com

Locator Map





Satellite Map





MORE INFO ONLINE:

redcedarland.com

Log Home In Town Van Buren, MO / Carter County

LISTING REPRESENTATIVE For more information contact:



NOTES

RepresentativeAnthony Rodebush

Mobile

(417) 689-3080

Email

rodebush@redcedarland.com

Address

City / State / Zip

Van Buren, MO 63965



<u>NOTES</u>	



DISCLAIMERS

Information in this brochure is provided solely for information purposes and does not constitute an offer to sell or advertise real estate outside the states in which broker or agent licensed. The information presented has been obtained from sources deemed to be reliable, but is not guaranteed or warranted by the agent, broker, or the sellers of these properties. This offering is subject to errors, omissions, prior sale, price change, correction or withdrawal from the market without notice. All references to age, square footage, income, expenses, acreage, carrying capacity, and land classification, etc. are approximate. Prospective buyers are chargeable with and expected to conduct their own independent investigation of the information and the property and to rely only on those results. Sellers reserve the right to accept or reject any and all offers without liability to any buyer or cooperating broker.

Maps are provided for illustration purposes only, the accuracy is not warranted. Parcels on interactive maps are not adjusted to match aerial backgrounds. This information is for reference purposes only and is not a legal document. Data maps contain errors. The seller and seller's agent are making known to all potential buyers that there may be variations between the location of the existing fence lines and the legal description of the deeded property. Seller and seller's agent make no warranties with regard to the location of the fence lines in relationship to the deeded property lines, nor does the Seller make any warranties or representations with regard to the specific acreage contained within the fenced property lines. Seller is selling the property in an "as is" condition, which includes the location of the fences as they exist. Boundaries shown on the accompanying maps are approximate, based on county parcel data. The maps are not to scale. The accuracy of the maps is not guaranteed. Prospective buyers are encouraged to verify fence lines, deeded property lines and acreages using a licensed surveyor at their own expense.



Red Cedar Land Co. 2 NE 10th ave , KS 67576 (620) 546-3746 redcedarland.com

