Pike Creek Farm in Van Buren 000 Carter 111 Van Buren, MO 63965

\$610,000 140± Acres Carter County









MORE INFO ONLINE:

redcedarland.com

SUMMARY

Address

000 Carter 111

City, State Zip

Van Buren, MO 63965

County

Carter County

Type

Farms, Horse Property

Latitude / Longitude

36.965663 / -91.086696

Acreage

140

Price

\$610,000

Property Website

https://redcedarland.com/detail/pike-creek-farm-in-van-buren-carter-missouri/66234/









PROPERTY DESCRIPTION

Absolutely beautiful 140 acre +/- Farm just a short 5 miles west from the town of Van Buren! This farm has just about every amenity you'd need to get started with your own cattle/horse operation or expand your existing operation. Featuring a 50x80 haybarn with two lean-tos and multiple cattle waterers spread throughout the property. This place is fenced and cross-fenced for rotational grazing and has power available at many locations on the farm. The easterly portion of the farm joins the US Forest Service, and the Deer Huning is superb on this place. There is an existing well on the property located right below the finest house location on the property offering views north and south of the fields and barn below. The Current owners are also willing to finance this farm with very competitive rates please inquire. Farms with these amenities rarely hit the market in the Van Buren area and this one is a 'Must See'.

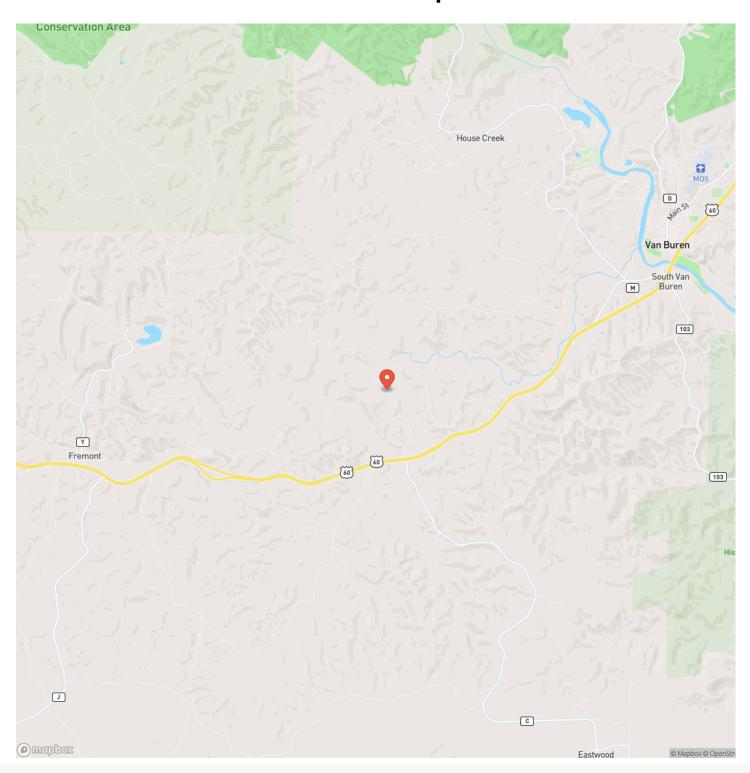


MORE INFO ONLINE:





Locator Map

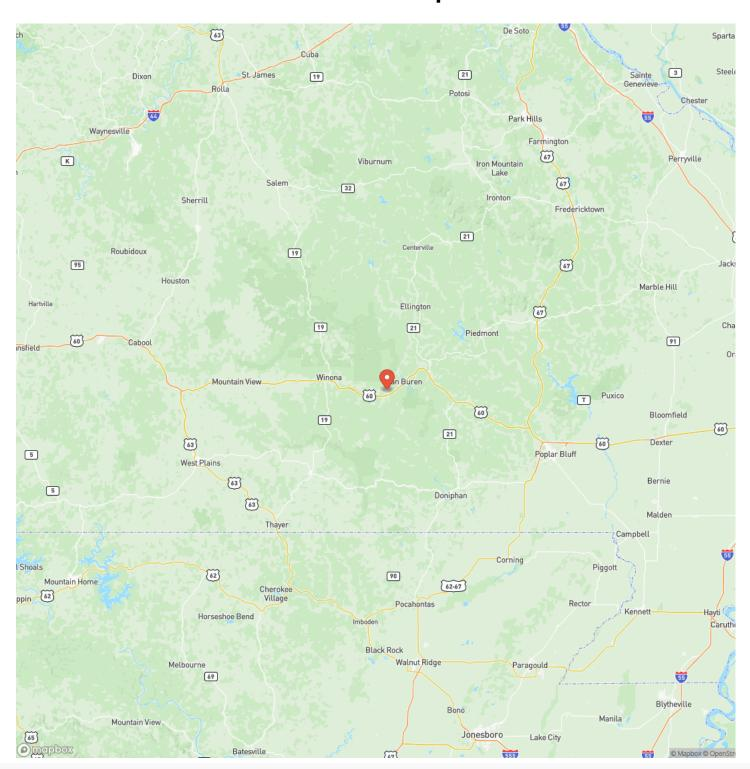




MORE INFO ONLINE:

redcedarland.com

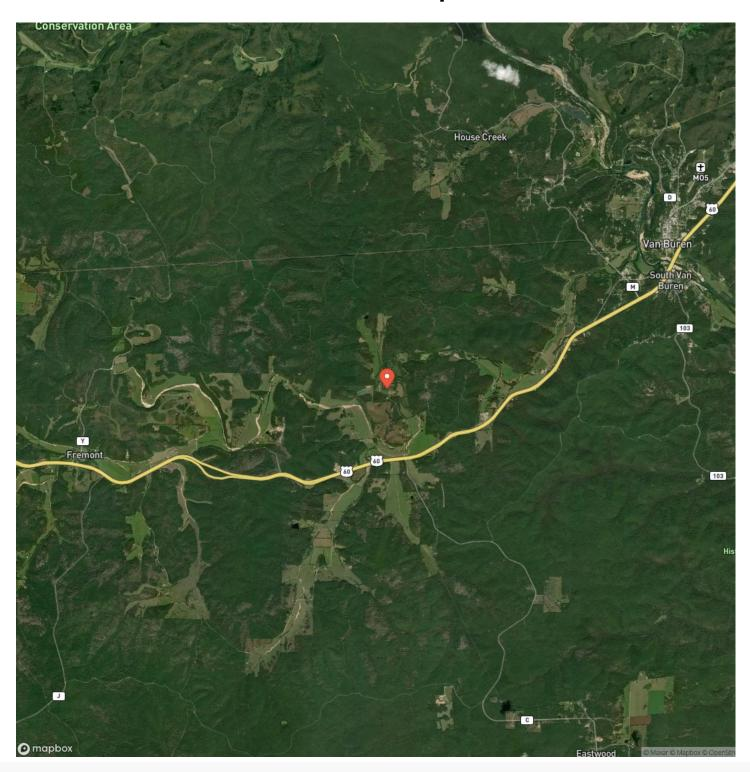
Locator Map





MORE INFO ONLINE:

Satellite Map





MORE INFO ONLINE:

redcedarland.com

LISTING REPRESENTATIVE For more information contact:



Representative

Anthony Rodebush

Mobile

(417) 689-3080

Email

rodebush@redcedarland.com

Address

City / State / Zip

Van Buren, MO 63965

<u>NOTES</u>		



<u>NOTES</u>	
-	
-	



DISCLAIMERS

Information in this brochure is provided solely for information purposes and does not constitute an offer to sell or advertise real estate outside the states in which broker or agent licensed. The information presented has been obtained from sources deemed to be reliable, but is not guaranteed or warranted by the agent, broker, or the sellers of these properties. This offering is subject to errors, omissions, prior sale, price change, correction or withdrawal from the market without notice. All references to age, square footage, income, expenses, acreage, carrying capacity, and land classification, etc. are approximate. Prospective buyers are chargeable with and expected to conduct their own independent investigation of the information and the property and to rely only on those results. Sellers reserve the right to accept or reject any and all offers without liability to any buyer or cooperating broker.

Maps are provided for illustration purposes only, the accuracy is not warranted. Parcels on interactive maps are not adjusted to match aerial backgrounds. This information is for reference purposes only and is not a legal document. Data maps contain errors. The seller and seller's agent are making known to all potential buyers that there may be variations between the location of the existing fence lines and the legal description of the deeded property. Seller and seller's agent make no warranties with regard to the location of the fence lines in relationship to the deeded property lines, nor does the Seller make any warranties or representations with regard to the specific acreage contained within the fenced property lines. Seller is selling the property in an "as is" condition, which includes the location of the fences as they exist. Boundaries shown on the accompanying maps are approximate, based on county parcel data. The maps are not to scale. The accuracy of the maps is not guaranteed. Prospective buyers are encouraged to verify fence lines, deeded property lines and acreages using a licensed surveyor at their own expense.



MORE INFO ONLINE:

Red Cedar Land Co. 2 NE 10th ave Saint John, KS 67576 (620) 546-3746 redcedarland.com

