
The Palisades Lot #16 Bigelow, AR 72016

\$68,600 9.800± Acres Perry County





MORE INFO ONLINE:

The Palisades Lot #16 Bigelow, AR / Perry County

SUMMARY

City, State Zip Bigelow, AR 72016

County Perry County

Type Undeveloped Land, Riverfront, Lot

Latitude / Longitude 34.96951 / -92.61056

Acreage 9.800

Price \$68,600

Property Website

https://www.forestryrealestate.com/property/the-palisades-lot-16perry-arkansas/37456/





MORE INFO ONLINE:

PROPERTY DESCRIPTION

LOT #16

The Palisades lots are accessed from West Wind Road, approximately 35 minutes from West Little Rock and 30 Minutes from Conway. The property overlooks the Fourche La Fave River, and the Arkansas River is in view on the drive into the lots. Each lot owner has boat access via tributary to both riv The views are amazing; you can see all the way to Conway when you are looking to the north, and if you are looking south, you are looking at mountaintop views over timberland. Electricity and city water are available to each lot. The lots offer a primary residence or a retreat/rental opportunity.

LOT #16 is priced at \$7,000/Acre. If you are interested in finding out more about this or other lots available, please call DDK Forestry & Real Estate at (5 219-8600.

Listing Agent/Broker is seller/owner or has ownership interest.

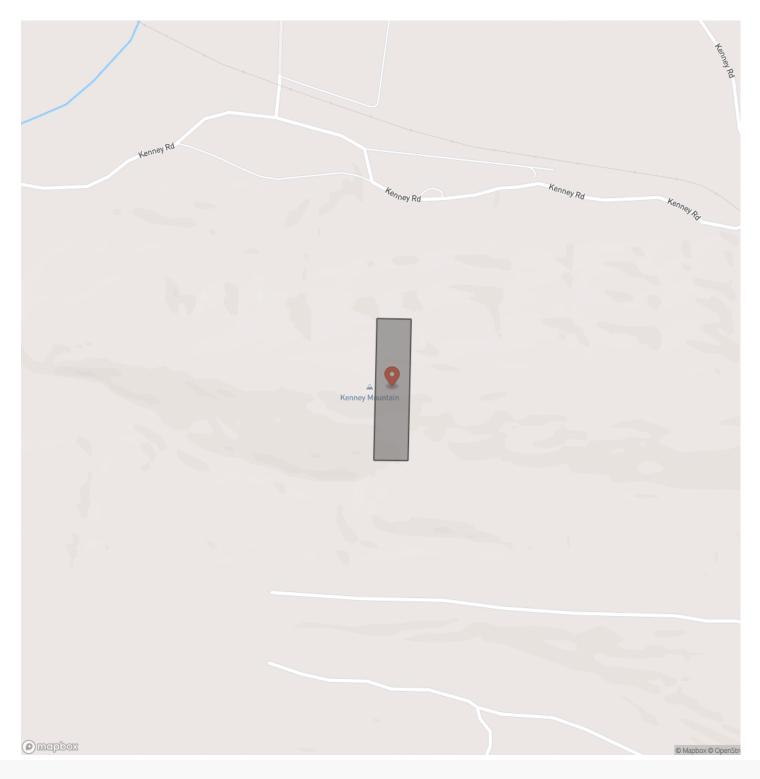


MORE INFO ONLINE:





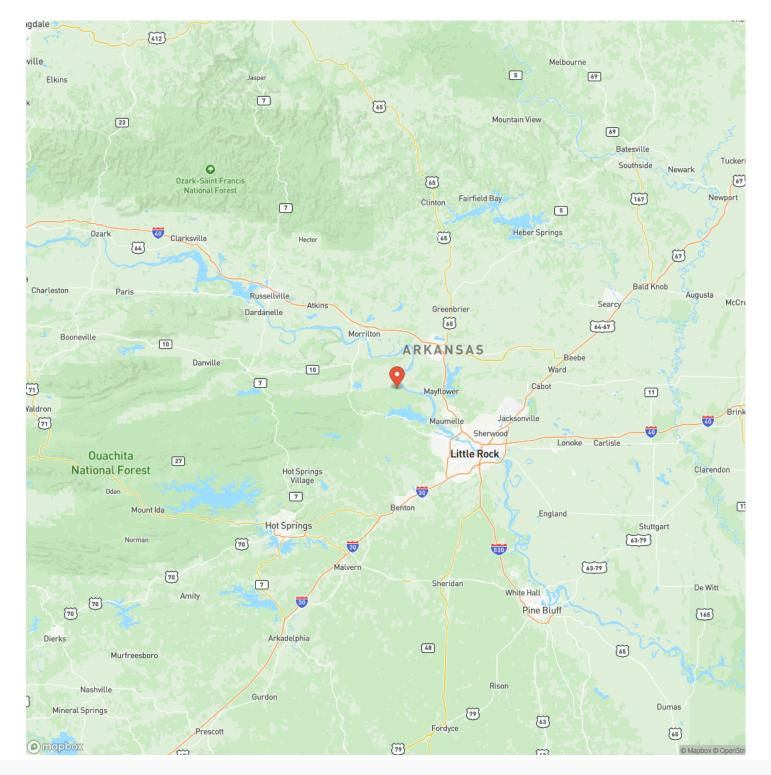
Locator Map





MORE INFO ONLINE:

Locator Map





MORE INFO ONLINE:

Satellite Map





MORE INFO ONLINE:

LISTING REPRESENTATIVE For more information contact:



Representative Mark Knight

Mobile

(501) 231-8778 **Office**

(501) 219-8600 **Email**

mknight@davisforestry.com

Address 1100 Asbury Rd.

City / State / Zip Little Rock, AR 72211

<u>NOTES</u>



MORE INFO ONLINE:

| NOTES | |
|-------|--|
| | |
| | |
| | |
| | |
| | |
| | |
| | |
| | |
| | |
| | |
| | |
| | |
| | |
| | |
| | |
| | |
| | |
| | |
| | |
| | |
| | |
| | |
| | |
| | |
| | |
| | |
| | |
| | |
| | |
| | |
| | |
| | |
| | |
| | |
| | |
| | |
| | |
| | |
| | |
| | |
| | |
| | |
| | |



MORE INFO ONLINE:

DISCLAIMERS

Information in this brochure is provided solely for information purposes and does not constitute an offer to sell or advertise real estate outside the states in which broker or agent licensed. The information presented has been obtained from sources deemed to be reliable, is not guaranteed or warranted by the agent, broker, or the sellers of these properties. This offering is subject to errors, omissions, prior sale, price change, correction or withdrawal from the market without notice. All references to age, square footage, income, expenses, acreage, carrying capacity, and land classification, etc. are approximate. Prospective buyers are chargeable with and expected to conduct their own independent investigation of the information and the property and to rely only on those results. Sellers reserve the right to acc or reject any and all offers without liability to any buyer or cooperating broker.

Maps are provided for illustration purposes only, the accuracy is not warranted. Parcels on interactive maps are not adjusted to match at backgrounds. This information is for reference purposes only and is not a legal document. Data maps contain errors. The seller and selle agent are making known to all potential buyers that there may be variations between the location of the existing fence lines and the lega description of the deeded property. Seller and seller's agent make no warranties with regard to the location of the fence lines in relations to the deeded property lines, nor does the Seller make any warranties or representations with regard to the specific acreage contained within the fenced property lines. Seller is selling the property in an "as is" condition, which includes the location of the fences as they exis Boundaries shown on the accompanying maps are approximate, based on county parcel data. The maps are not to scale. The accuracy o the maps is not guaranteed. Prospective buyers are encouraged to verify fence lines, deeded property lines and acreages using a license surveyor at their own expense.



MORE INFO ONLINE:

Davis DuBose Knight Forestry & Real Estate 1100 Asbury Rd. Little Rock, AR 72211 (501) 219-8600 www.forestryrealestate.com



MORE INFO ONLINE: