Fairfield Bay 115 - Van Buren County, Arkansas - Acreage with Cabin and Mobile Home Fairfield Bay, AR 72153

\$241,500 115± Acres Van Buren County







Fairfield Bay 115 - Van Buren County, Arkansas - Acreage with Cabin and Mobile Home Fairfield Bay, AR / Van Buren County

SUMMARY

City, State Zip

Fairfield Bay, AR 72153

County

Van Buren County

Type

Recreational Land

Latitude / Longitude

35.6081 / -92.3089

Acreage


115

Price

\$241,500







Fairfield Bay 115 - Van Buren County, Arkansas - Acreage with Cabin and Mobile Home Fairfield Bay, AR / Van Buren County

PROPERTY DESCRIPTION

This tract is located in Van Buren County, just outside of Fairfield Bay. The property has multiple uses and is within minutes of Greers Ferry Lake and Furgerson's Choctaw Marina. To go along with the fantastic location of this property, Highway 330 provides excellent paved road frontage. The cover type is mostly large natural pine and hardwoods, which provide great habitat for the wildlife in the area. The property was loaded in deer sign and turkeys are known to be in the area. Bear hunting is also a possibility on this tract. Already located on the property is a 931 square foot cabin and a 1,039 square foot mobile home.

The cabin has 1 bedroom,1 bath, and an enclosed front porch. There is also an additional side room that could also be used as a bedroom. The cabin has power, water, gas, and window units already in place.

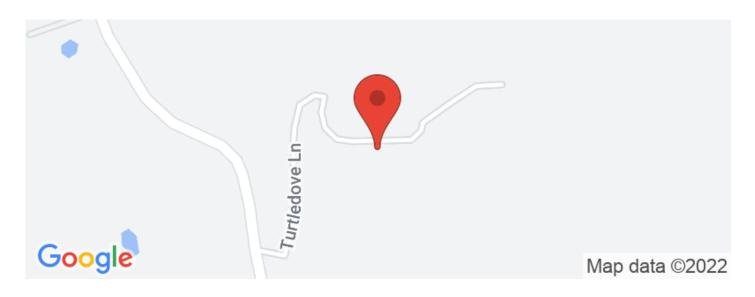
The mobile home is a 2021 model offering 3 bedrooms, a living room, and a kitchen. Additionally, central heat and air has already been installed.

To set up a property visit call Cole Westbrook <u>. 501-650-5210</u>.

Fairfield Bay 115 - Van Buren County, Arkansas - Acreage with Cabin and Mobile Home Fairfield Bay, AR / Van Buren County

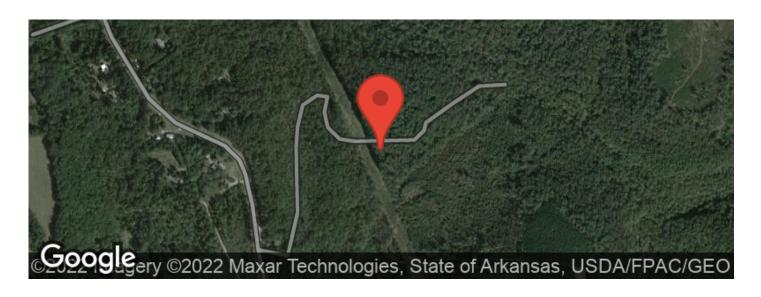


Locator Maps





Aerial Maps





Fairfield Bay 115 - Van Buren County, Arkansas - Acreage with Cabin and Mobile Home Fairfield Bay, AR / Van Buren County

LISTING REPRESENTATIVE

For more information contact:



Representative

Cole Westbrook

Mobile

(501) 650-5210

Office

(501) 219-8600

Email

cwestbrook@forestryreal estate.com

Address

1100 Asbury Road

City / State / Zip

Little Rock, AR 72211

NOTES		

<u>NOTES</u>			

DISCLAIMERS

Information in this brochure is provided solely for information purposes and does not constitute an offer to sell or advertise real estate outside the states in which broker or agent licensed. The information presented has been obtained from sources deemed to be reliable, but is not guaranteed or warranted by the agent, broker, or the sellers of these properties. This offering is subject to errors, omissions, prior sale, price change, correction or withdrawal from the market without notice. All references to age, square footage, income, expenses, acreage, carrying capacity, and land classification, etc. are approximate. Prospective buyers are chargeable with and expected to conduct their own independent investigation of the information and the property and to rely only on those results. Sellers reserve the right to accept or reject any and all offers without liability to any buyer or cooperating broker.

Maps are provided for illustration purposes only, the accuracy is not warranted. Parcels on interactive maps are not adjusted to match aerial backgrounds. This information is for reference purposes only and is not a legal document. Data maps contain errors. The seller and seller's agent are making known to all potential buyers that there may be variations between the location of the existing fence lines and the legal description of the deeded property. Seller and seller's agent make no warranties with regard to the location of the fence lines in relationship to the deeded property lines, nor does the Seller make any warranties or representations with regard to the specific acreage contained within the fenced property lines. Seller is selling the property in an "as is" condition, which includes the location of the fences as they exist. Boundaries shown on the accompanying maps are approximate, based on county parcel data. The maps are not to scale. The accuracy of the maps is not guaranteed. Prospective buyers are encouraged to verify fence lines, deeded property lines and acreages using a licensed surveyor at their own expense.

Davis DuBose Knight Forestry & Real Estate 1100 Asbury Rd. Little Rock, AR 72211 (501) 219-8600 forestryrealestate.com