Johnston Road Farm Highway 11A Wakita, OK 73771 \$227,500 160± Acres Grant County









### Johnston Road Farm Wakita, OK / Grant County

### **SUMMARY**

**Address** 

Highway 11A

City, State Zip

Wakita, OK 73771

County

**Grant County** 

Type

Farms, Hunting Land, Recreational Land, Business Opportunity

Latitude / Longitude

36.85785 / -97.93415

Acreage

160

Price

\$227,500

**Property Website** 

https://arrowheadlandcompany.com/property/johnston-road-farm-grant-oklahoma/54161/










### Johnston Road Farm Wakita, OK / Grant County

#### **PROPERTY DESCRIPTION**

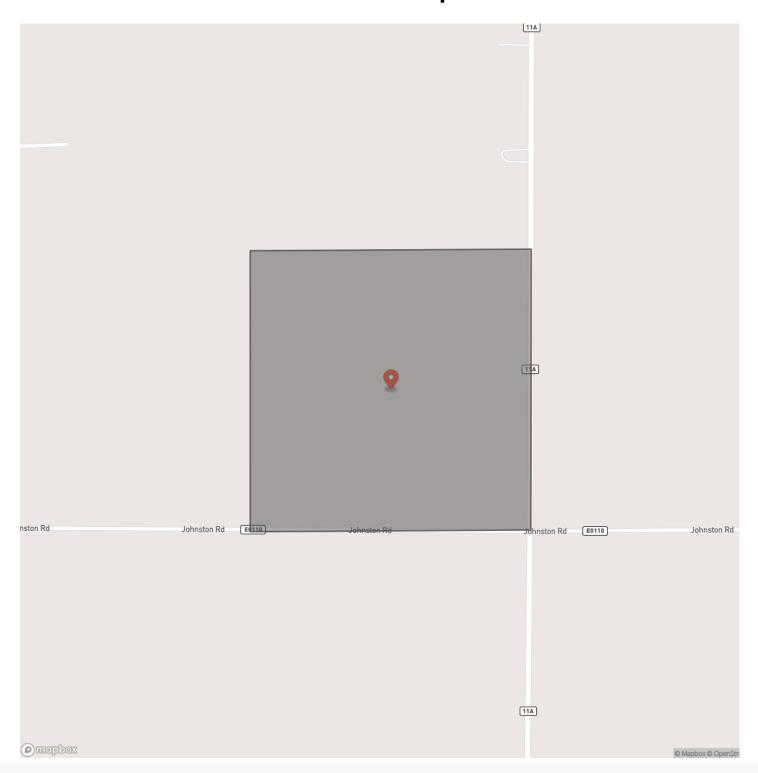
This is a beautiful Grant County combination farm with everything you need to build your full-time home or hunting headquarters. The farm offers 120 acres of Class 2 & 3 tillable ground and 40 acres of pasture with a nice pond. There is rural water and electric on the south side of the farm. The farm could be kept just the way it is and would provide income from farming and grazing as well as providing a great building site. You can run cows on the wheat and in the pasture so there is value from a grazing standpoint, or you can farm the tillable and continue to improve the pasture for deer and bird hunting, and probably have some good success. If you wanted to really improve the farm for hunting, you could take some of the tillable out of production and plant 40-80 acres of it to something like switchgrass or CRP, and the deer and bird hunting opportunities would increase dramatically. There is also potential to increase the size of the pond significantly. When previewing the farm, I ran a dozen or deer out of the pasture portion just the way it sits, so there is definitely potential to improve on the hunting aspect of the farm if that is what is desired. This is a well-maintained farm that works for multiple different purposes and has great access off Highway 11-A or Johnston Rd. Give me a call and let's talk more about the options and potential this farm provides. The price is right!





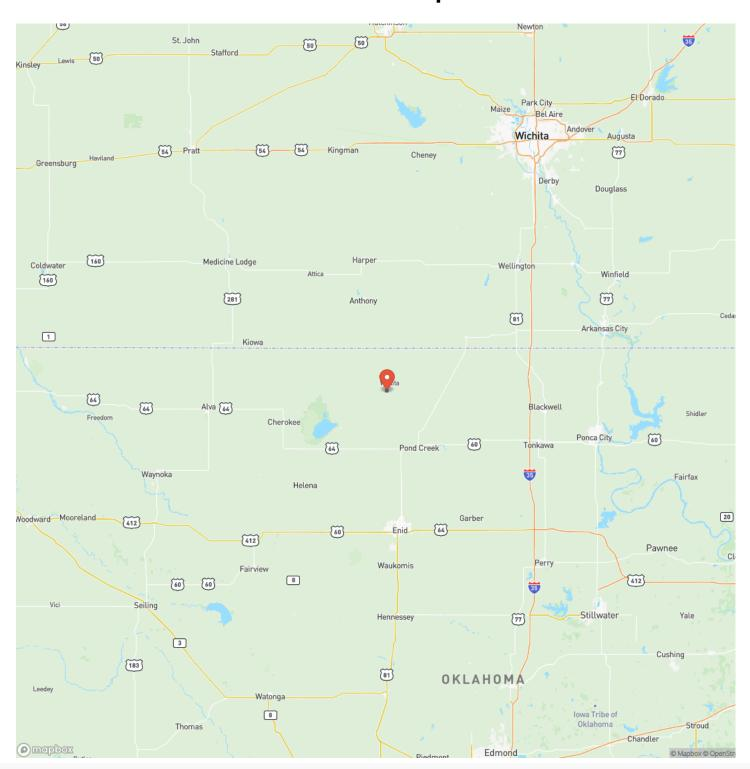


## **Locator Map**





## **Locator Map**





# **Satellite Map**





### Johnston Road Farm Wakita, OK / Grant County

## LISTING REPRESENTATIVE For more information contact:



### Representative

Tony Cerar

#### Mobile

(918) 671-8937

#### **Emai**

tony.cerar@arrowheadlandcompany.com

#### **Address**

### City / State / Zip

Broken Arrow, OK 74012

NOTES		



NOTES	
	_
	_
	_
	_
	_
	_
	_
	_
	_
	_
	_
	_
	_
	_
	_
	_
	_
	_
	_
	_



#### **DISCLAIMERS**

Information in this brochure is provided solely for information purposes and does not constitute an offer to sell or advertise real estate outside the states in which broker or agent licensed. The information presented has been obtained from sources deemed to be reliable, but is not guaranteed or warranted by the agent, broker, or the sellers of these properties. This offering is subject to errors, omissions, prior sale, price change, correction or withdrawal from the market without notice. All references to age, square footage, income, expenses, acreage, carrying capacity, and land classification, etc. are approximate. Prospective buyers are chargeable with and expected to conduct their own independent investigation of the information and the property and to rely only on those results. Sellers reserve the right to accept or reject any and all offers without liability to any buyer or cooperating broker.

Maps are provided for illustration purposes only, the accuracy is not warranted. Parcels on interactive maps are not adjusted to match aerial backgrounds. This information is for reference purposes only and is not a legal document. Data maps contain errors. The seller and seller's agent are making known to all potential buyers that there may be variations between the location of the existing fence lines and the legal description of the deeded property. Seller and seller's agent make no warranties with regard to the location of the fence lines in relationship to the deeded property lines, nor does the Seller make any warranties or representations with regard to the specific acreage contained within the fenced property lines. Seller is selling the property in an "as is" condition, which includes the location of the fences as they exist. Boundaries shown on the accompanying maps are approximate, based on county parcel data. The maps are not to scale. The accuracy of the maps is not guaranteed. Prospective buyers are encouraged to verify fence lines, deeded property lines and acreages using a licensed surveyor at their own expense.



Arrowhead Land Company 205 E Dewey Ave Sapulpa, OK 74066 (405) 415-5977 www.arrowheadlandcompany.com

