Saunders Creek Hunting Farm W 3900 Rd Collinsville, OK 74021

\$199,000 37.430± Acres Washington County







Saunders Creek Hunting Farm Collinsville, OK / Washington County

SUMMARY

Address

W 3900 Rd

City, State Zip

Collinsville, OK 74021

County

Washington County

Type

Farms, Hunting Land, Undeveloped Land, Recreational Land, Timberland $\,$

Latitude / Longitude

36.4499 / -95.8452

Acreage

37.430

Price

\$199,000

Property Website

https://arrowheadlandcompany.com/property/saunders-creek-hunting-farm-washington-oklahoma/35719/









PROPERTY DESCRIPTION

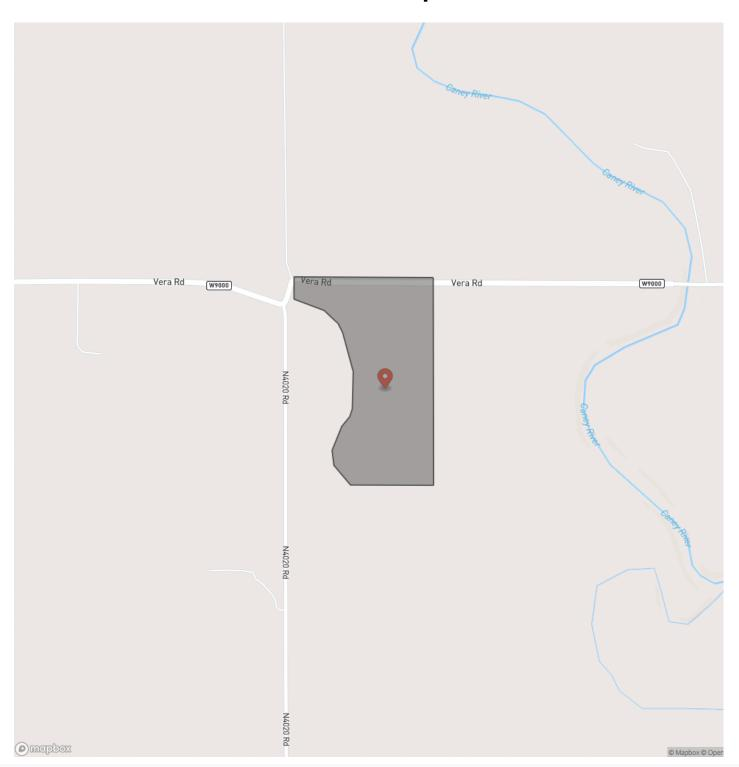
This 37.43 acre property located in Washington County, Oklahoma is a hunting enthusiast's dream come true. Boasting unparalleled opportunities for deer hunting, this property offers the potential to harvest big game each year due to the abundant amount of deer sign present. One of the property's standout features is the massive creek that runs along the edge of the land, adding to the already bountiful wildlife population. With plenty of space available, there is also the option to build a large pond that could attract a variety of waterfowl. The property's proximity to the Caney River further increases its potential to draw in large numbers of waterfowl, providing even more hunting opportunities. Located near Tulsa, this property is easily accessible via paved road frontage, making it a convenient and sought-after location for hunting enthusiasts. Whether you're a seasoned hunter or just starting out, this property is the ultimate hunting destination that promises to provide unforgettable experiences year after year. The location can't get any better! There is no question this property will offer excellent opportunities for whitetails and waterfowl! The hunting potential that it brings is not something you want to look past. MINERALS DO CONVEY. If you are interested in a private showing or have any questions, please call Chuck Bellatti at (918) 859-2412.





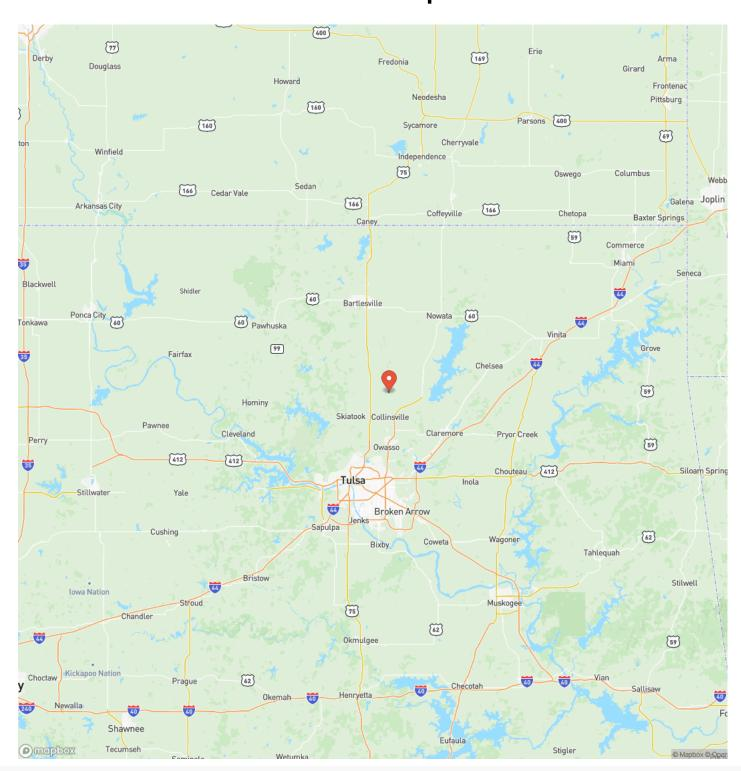


Locator Map



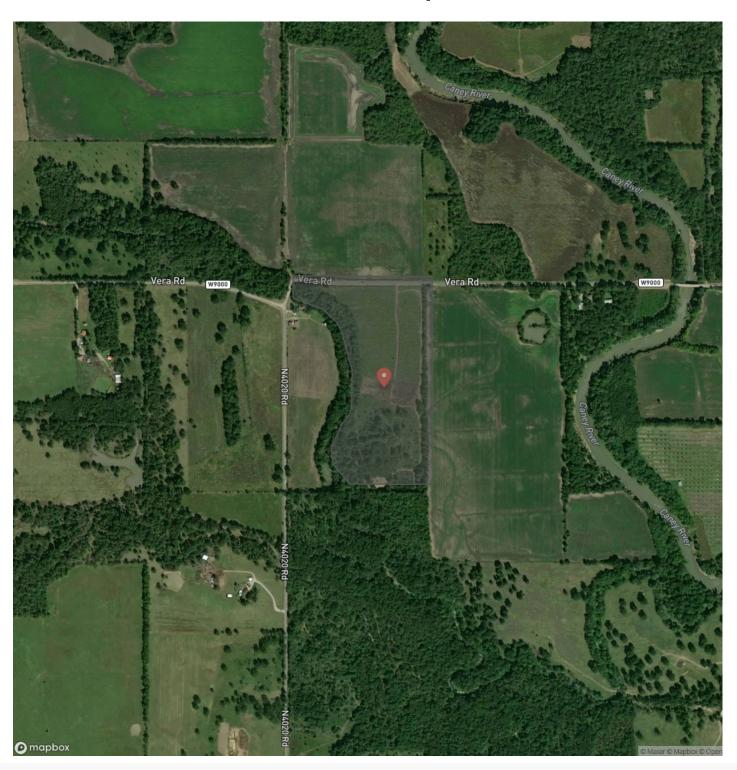


Locator Map





Satellite Map





Saunders Creek Hunting Farm Collinsville, OK / Washington County

LISTING REPRESENTATIVE

For more information contact:



Representative

Chuck Bellatti

Mobile

(918) 859-2412

Email

chuck. bellatti@arrowheadland company. com

Address

City / State / Zip

Ramona, OK 74061

<u>NOTES</u>			



<u>NOTES</u>		



DISCLAIMERS

Information in this brochure is provided solely for information purposes and does not constitute an offer to sell or advertise real estate outside the states in which broker or agent licensed. The information presented has been obtained from sources deemed to be reliable, but is not guaranteed or warranted by the agent, broker, or the sellers of these properties. This offering is subject to errors, omissions, prior sale, price change, correction or withdrawal from the market without notice. All references to age, square footage, income, expenses, acreage, carrying capacity, and land classification, etc. are approximate. Prospective buyers are chargeable with and expected to conduct their own independent investigation of the information and the property and to rely only on those results. Sellers reserve the right to accept or reject any and all offers without liability to any buyer or cooperating broker.

Maps are provided for illustration purposes only, the accuracy is not warranted. Parcels on interactive maps are not adjusted to match aerial backgrounds. This information is for reference purposes only and is not a legal document. Data maps contain errors. The seller and seller's agent are making known to all potential buyers that there may be variations between the location of the existing fence lines and the legal description of the deeded property. Seller and seller's agent make no warranties with regard to the location of the fence lines in relationship to the deeded property lines, nor does the Seller make any warranties or representations with regard to the specific acreage contained within the fenced property lines. Seller is selling the property in an "as is" condition, which includes the location of the fences as they exist. Boundaries shown on the accompanying maps are approximate, based on county parcel data. The maps are not to scale. The accuracy of the maps is not guaranteed. Prospective buyers are encouraged to verify fence lines, deeded property lines and acreages using a licensed surveyor at their own expense.



Arrowhead Land Company 205 E Dewey Ave Sapulpa, OK 74066 (405) 415-5977 www.arrowheadlandcompany.com

