Big Creek Recreational and Hunting Honey Hole Hatley Detroit Rd Greenwood Springs, MS 38848 \$100,000 40± Acres Monroe County





MORE INFO ONLINE:

1

Big Creek Recreational and Hunting Honey Hole Greenwood Springs, MS / Monroe County

SUMMARY

Address

Hatley Detroit Rd

City, State Zip Greenwood Springs, MS 38848

County

Monroe County

Туре

Recreational Land, Hunting Land, Undeveloped Land, Timberland

Latitude / Longitude 33.99936 / -88.280835

Taxes (Annually)

116


Acreage 40

Price

\$100,000

Property Website

https://www.mossyoakproperties.com/property/big-creekrecreational-and-hunting-honey-hole-monroe-mississippi/49977/





PROPERTY DESCRIPTION

If you have been looking for a great recreational and hunting track, then you have found it. This place has a fun trail system and a great mix of timber. The creek access adds to the fun with the possibility to kayak or fish. This property is accessed by a deeded easement it is secluded, peaceful and ready to be enjoyed.

- Rec and Hunting opportunities
- Atv Trails
- Creek access
- secluded and peaceful track ready to be enjoyed

Jacob Hanson

Licensed in MS & AL

Office: <u>662-495-1121</u>

Cell: <u>662-386-3814</u>

Email: jhanson@mossyoakproperties.com

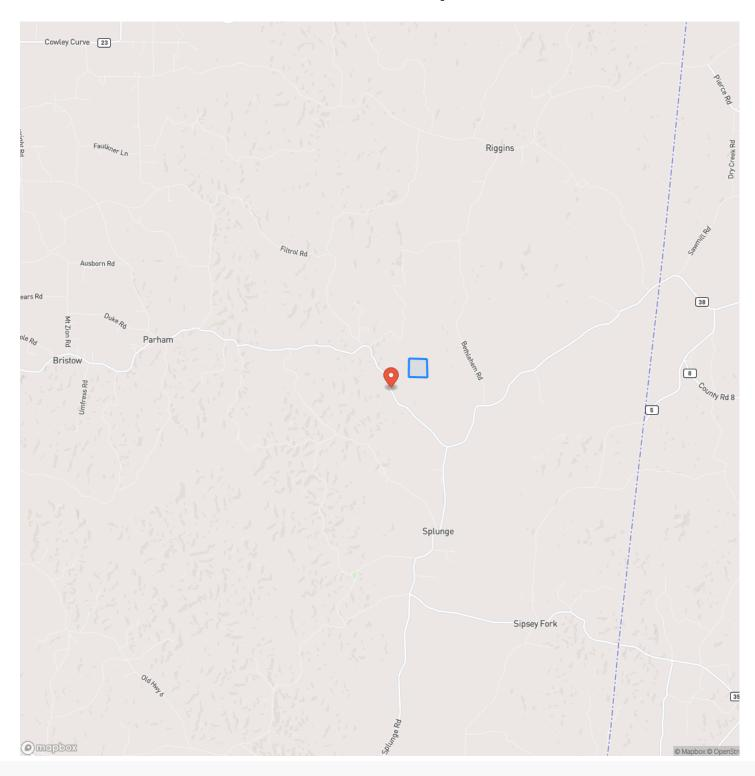


Big Creek Recreational and Hunting Honey Hole Greenwood Springs, MS / Monroe County





MORE INFO ONLINE:

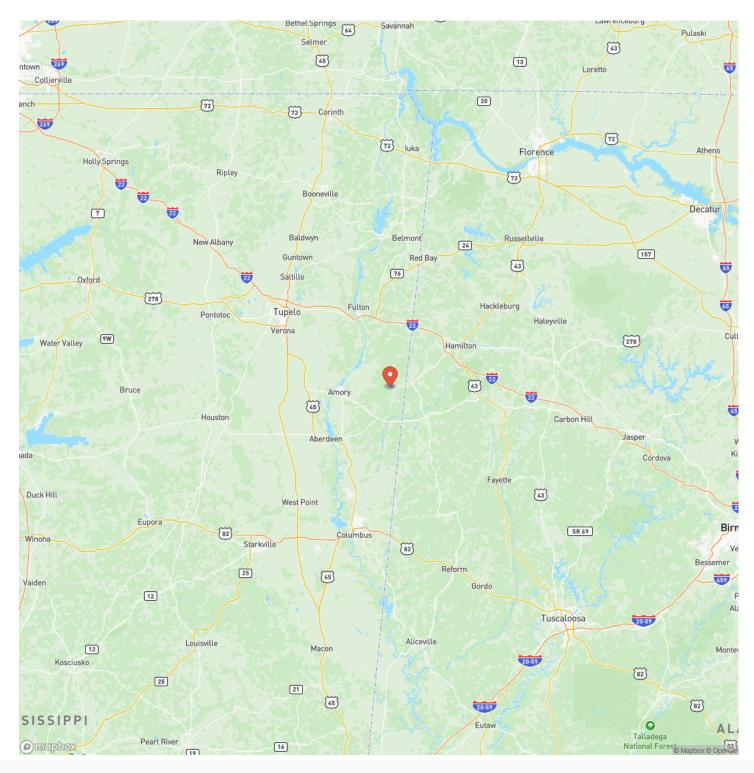


Locator Map



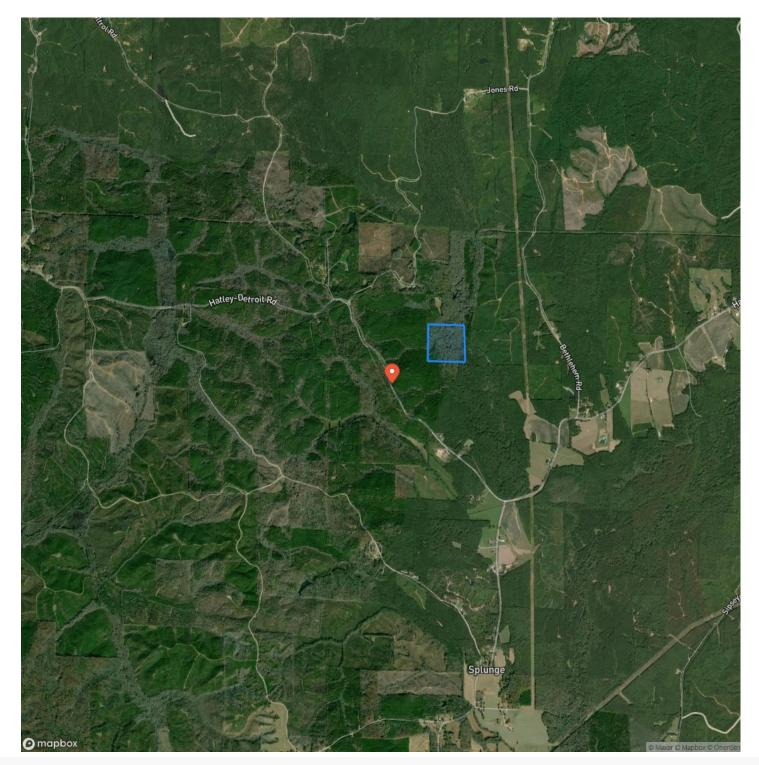
MORE INFO ONLINE:

Locator Map











MORE INFO ONLINE:

LISTING REPRESENTATIVE For more information contact:



Representative

Jacob Hanson

Mobile (662) 386-3814

Office (662) 495-1121

Email jhanson@mossyoakproperties.com

Address 639 Commerce Street

City / State / Zip West Point, MS 39773

<u>NOTES</u>



MORE INFO ONLINE:

NOTES	



DISCLAIMERS

Information in this brochure is provided solely for information purposes and does not constitute an offer to sell or advertise real estate outside the states in which broker or agent licensed. The information presented has been obtained from sources deemed to be reliable, but is not guaranteed or warranted by the agent, broker, or the sellers of these properties. This offering is subject to errors, omissions, prior sale, price change, correction or withdrawal from the market without notice. All references to age, square footage, income, expenses, acreage, carrying capacity, and land classification, etc. are approximate. Prospective buyers are chargeable with and expected to conduct their own independent investigation of the information and the property and to rely only on those results. Sellers reserve the right to accept or reject any and all offers without liability to any buyer or cooperating broker.

Maps are provided for illustration purposes only, the accuracy is not warranted. Parcels on interactive maps are not adjusted to match aerial backgrounds. This information is for reference purposes only and is not a legal document. Data maps contain errors. The seller and seller's agent are making known to all potential buyers that there may be variations between the location of the existing fence lines and the legal description of the deeded property. Seller and seller's agent make no warranties with regard to the location of the fence lines in relationship to the deeded property lines, nor does the Seller make any warranties or representations with regard to the specific acreage contained within the fenced property lines. Seller is selling the property in an "as is" condition, which includes the location of the fences as they exist. Boundaries shown on the accompanying maps are approximate, based on county parcel data. The maps are not to scale. The accuracy of the maps is not guaranteed. Prospective buyers are encouraged to verify fence lines, deeded property lines and acreages using a licensed surveyor at their own expense.



Mossy Oak Properties Bottomland Real Estate 639 Commerce Street West Point, MS 39773 (662) 495-1121 MossyOakProperties.com



MORE INFO ONLINE: