Munn Acres 0 Highway 88 Pioneer, CA 95666

\$250,000 20± Acres Amador County







SUMMARY

Address

0 Highway 88

City, State Zip

Pioneer, CA 95666

County

Amador County

Type

Hunting Land, Residential Property, Horse Property

Latitude / Longitude

38.610000 / -120.222000

Acreage

20

Price

\$250,000

Property Website

https://www.landleader.com/property/munn-acres-amador-california/33269










PROPERTY DESCRIPTION

Amador County Sierra Nevada Gem! 20 acres of beautiful Hwy. 88 forest, gently rolling, with granite boulders throughout. This property is a wonderful piece of the Sierras to build your family's cabin. Enjoy the cooler weather and wildlife, as you relax in the sierra breezes. Recreation is everywhere with Silver Lake only 10 minutes away, where you can kayak, swim, boat, fish--possibilities are endless. Kirkwood Resort is about 20 minutes up the highway. A must-see if you love the outdoors. Hiking is abundant, and the wildlife is amazing. Property Highlights:Silver Lake is only 10 minutes away, where you can kayak, swim, boat, fish--possibilities are endlessKirkwood Ski Resort is about 20 minutesSnow Park is less than 5 minutes awayEasy drive to Lake TahoeShenandoah Wine Country and all the Historic Gold Rush towns to explore





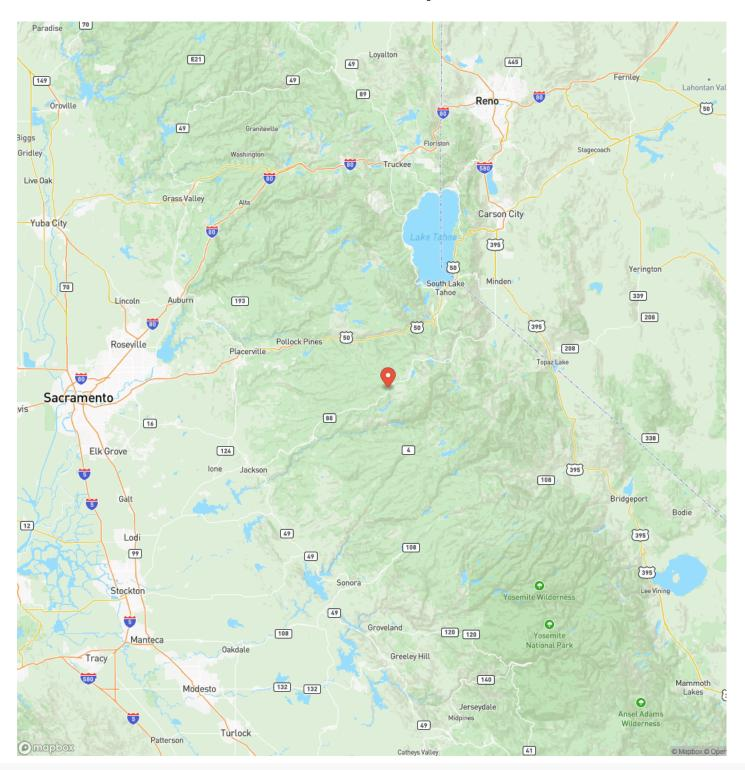


Locator Map






Locator Map





Satellite Map





LISTING REPRESENTATIVE

For more information contact:



Representative

Ed Perry

Mobile

(916) 517-9969

Email

outdoorprop@yahoo.com

Address

707 Merchant Street

City / State / Zip

Vacaville, CA 95688

<u>NOTES</u>			



<u>NOTES</u>			



DISCLAIMERS

Information in this brochure is provided solely for information purposes and does not constitute an offer to sell or advertise real estate outside the states in which broker or agent licensed. The information presented has been obtained from sources deemed to be reliable, but is not guaranteed or warranted by the agent, broker, or the sellers of these properties. This offering is subject to errors, omissions, prior sale, price change, correction or withdrawal from the market without notice. All references to age, square footage, income, expenses, acreage, carrying capacity, and land classification, etc. are approximate. Prospective buyers are chargeable with and expected to conduct their own independent investigation of the information and the property and to rely only on those results. Sellers reserve the right to accept or reject any and all offers without liability to any buyer or cooperating broker.

Maps are provided for illustration purposes only, the accuracy is not warranted. Parcels on interactive maps are not adjusted to match aerial backgrounds. This information is for reference purposes only and is not a legal document. Data maps contain errors. The seller and seller's agent are making known to all potential buyers that there may be variations between the location of the existing fence lines and the legal description of the deeded property. Seller and seller's agent make no warranties with regard to the location of the fence lines in relationship to the deeded property lines, nor does the Seller make any warranties or representations with regard to the specific acreage contained within the fenced property lines. Seller is selling the property in an "as is" condition, which includes the location of the fences as they exist. Boundaries shown on the accompanying maps are approximate, based on county parcel data. The maps are not to scale. The accuracy of the maps is not guaranteed. Prospective buyers are encouraged to verify fence lines, deeded property lines and acreages using a licensed surveyor at their own expense.



California Outdoor Properties, Inc Serving California Vacaville, CA 95688 (707) 455-4444 californiaoutdoorproperties.com

