Stutsman County Hunting acreage Tbd 88th Avenue SE Courtenay, ND 58426 **\$125,000** 137.710± Acres Stutsman County







Stutsman County Hunting acreage Courtenay, ND / Stutsman County

SUMMARY

Address Tbd 88th Avenue SE

City, State Zip Courtenay, ND 58426

County Stutsman County

Type Hunting Land

Latitude / Longitude 47.185246 / -98.636759

Taxes (Annually) 208

Acreage 137.710

Price \$125,000

Property Website

https://www.landleader.com/property/stutsman-county-hunting-acreage-stutsman-north-dakota/47855










MORE INFO ONLINE:

PROPERTY DESCRIPTION

Calling all Hunters!! You want ducks, geese and deer, this is the place; located next to McNutt waterfowl production area and also borders a large body of water on the northside that allows you to create a unique hunting spot with a peninsula island that can also double as food plots for all you whitetail deer fanatics. Throw in the occasional pheasant and your day would be made. Located NE of Jamestown and south of Courtenay in the heart of the flyway. This property is waiting for you to design it to your liking.



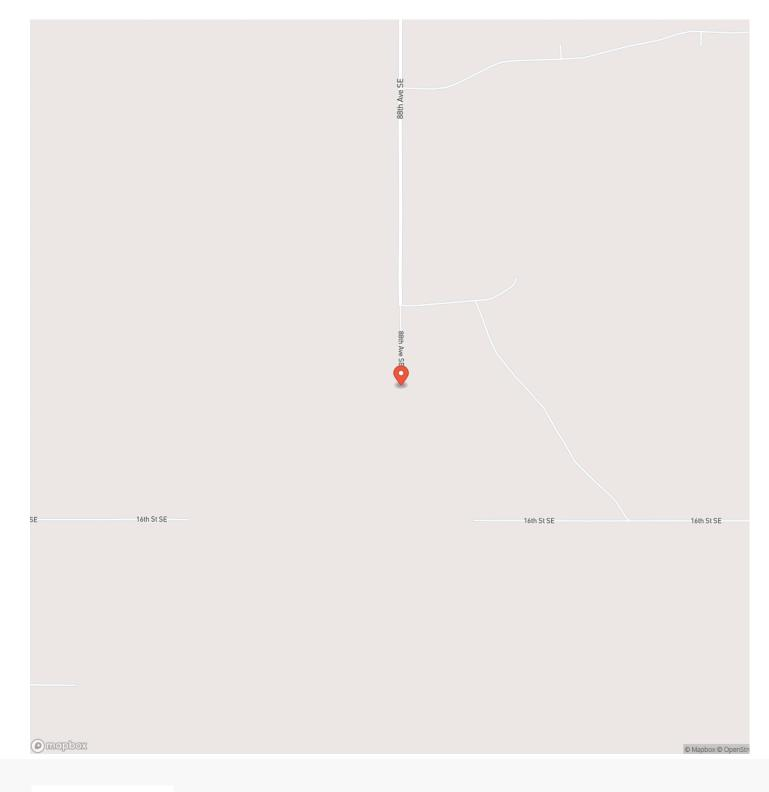
Stutsman County Hunting acreage Courtenay, ND / Stutsman County





MORE INFO ONLINE:

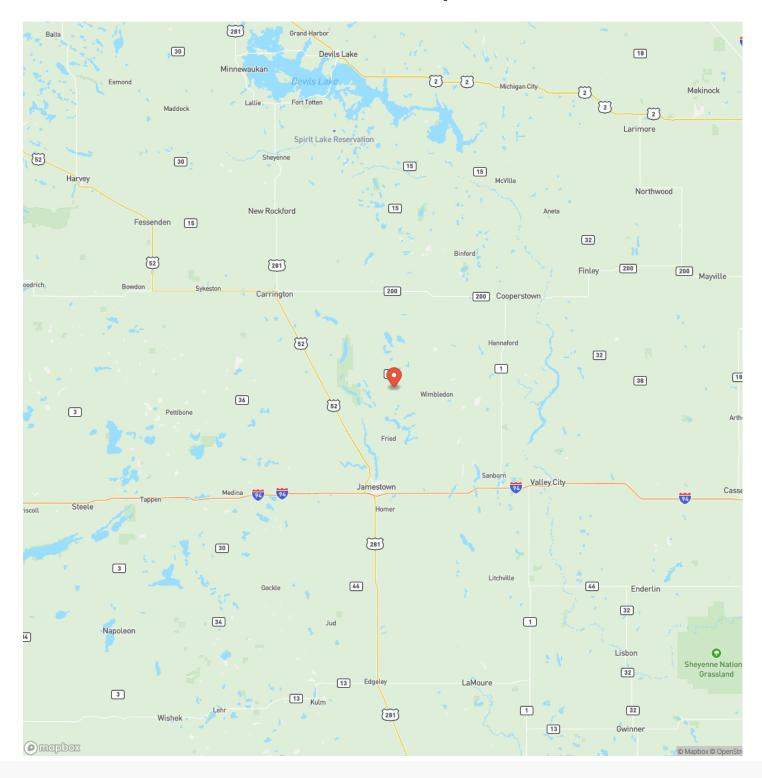
Locator Map



CARACTA PLAINS

MORE INFO ONLINE:

Locator Map





MORE INFO ONLINE:

Satellite Map





MORE INFO ONLINE:

LISTING REPRESENTATIVE For more information contact:



<u>NOTES</u>

Representative

Darin Milbrath

Mobile (701) 306-0461

Office (701) 566-7080

Email darin@dakotaplainsrealty.com

Address 679 42nd Avenue West

City / State / Zip West Fargo, ND 58078



MORE INFO ONLINE:

NOTES	



DISCLAIMERS

Information in this brochure is provided solely for information purposes and does not constitute an offer to sell or advertise real estate outside the states in which broker or agent licensed. The information presented has been obtained from sources deemed to be reliable, but is not guaranteed or warranted by the agent, broker, or the sellers of these properties. This offering is subject to errors, omissions, prior sale, price change, correction or withdrawal from the market without notice. All references to age, square footage, income, expenses, acreage, carrying capacity, and land classification, etc. are approximate. Prospective buyers are chargeable with and expected to conduct their own independent investigation of the information and the property and to rely only on those results. Sellers reserve the right to accept or reject any and all offers without liability to any buyer or cooperating broker.

Maps are provided for illustration purposes only, the accuracy is not warranted. Parcels on interactive maps are not adjusted to match aerial backgrounds. This information is for reference purposes only and is not a legal document. Data maps contain errors. The seller and seller's agent are making known to all potential buyers that there may be variations between the location of the existing fence lines and the legal description of the deeded property. Seller and seller's agent make no warranties with regard to the location of the fence lines in relationship to the deeded property lines, nor does the Seller make any warranties or representations with regard to the specific acreage contained within the fenced property lines. Seller is selling the property in an "as is" condition, which includes the location of the fences as they exist. Boundaries shown on the accompanying maps are approximate, based on county parcel data. The maps are not to scale. The accuracy of the maps is not guaranteed. Prospective buyers are encouraged to verify fence lines, deeded property lines and acreages using a licensed surveyor at their own expense.



Dakota Plains Realty, LLC Serving North Dakota and Minnesota Fargo, ND 58104 (701) 566-7080 DakotaPlainsRealty.com

