Baudette 145 Baudette, MN 56623

\$218,070 145.380± Acres Lake of the Woods County









Baudette 145 Baudette, MN / Lake of the Woods County

SUMMARY

City, State Zip

Baudette, MN 56623

County

Lake of the Woods County

Type

Hunting Land, Farms, Undeveloped Land, Recreational Land

Latitude / Longitude

48.616595 / -94.642421

Taxes (Annually)

470

Acreage

145.380

Price

\$218,070

Property Website

https://www.landleader.com/property/baudette-145-lake-of-thewoods-minnesota/47973









MORE INFO ONLINE:

DakotaPlainsRealty.com

Baudette 145 Baudette, MN / Lake of the Woods County

PROPERTY DESCRIPTION

145 +/- acres of land for sale. Great for hunting, tillable ground, buildable ground, and also could be put into a program to generate income. Located close to thousands of acres of state land as well. Great access to the property and located within 9 miles of Baudette, MN. Come take a look at this property today!



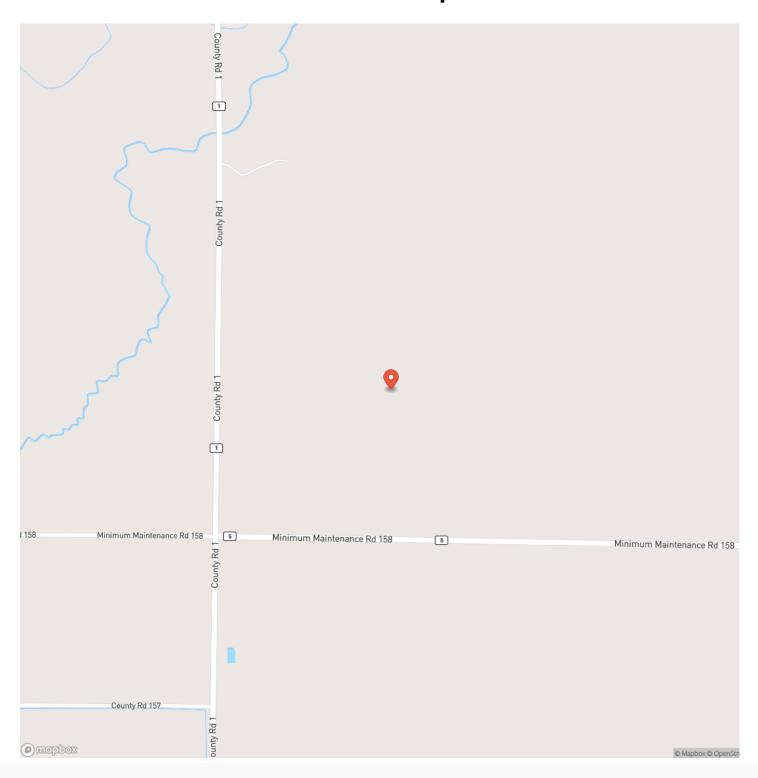
Baudette 145
Baudette, MN / Lake of the Woods County





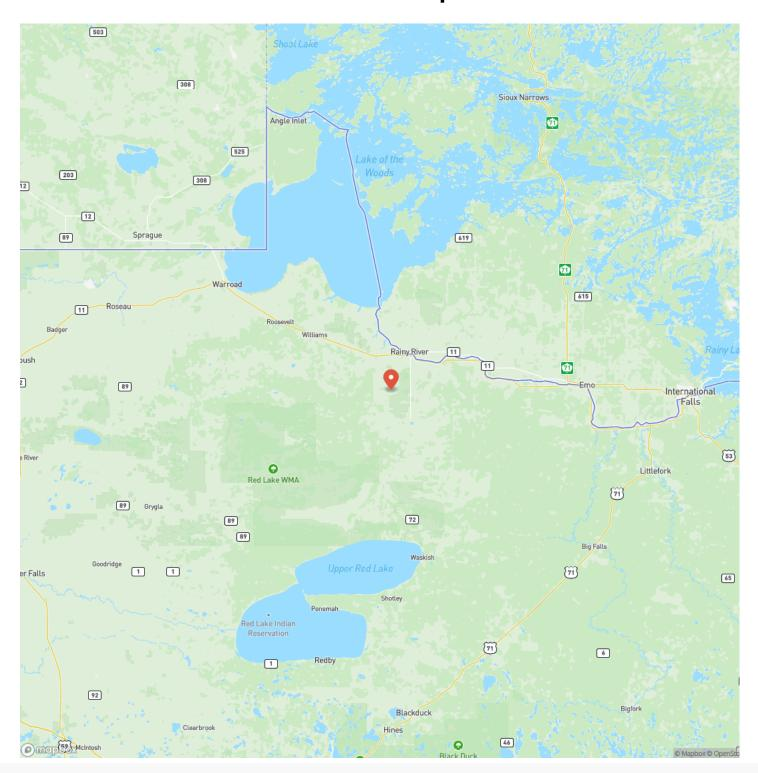
MORE INFO ONLINE: DakotaPlainsRealty.com

Locator Map






Locator Map





Satellite Map





Baudette 145 Baudette, MN / Lake of the Woods County

LISTING REPRESENTATIVE For more information contact:



NIOTEC

Representative

Grant Gagner

Mobile

(701) 866-7331

Office

(701) 866-7331

Email

Grant@dakotaplainsrealty.com

Address

5302 51 Ave S Suite B

City / State / Zip

Fargo, ND 58104

NO 1E2		



<u>NOTES</u>	



DISCLAIMERS

Information in this brochure is provided solely for information purposes and does not constitute an offer to sell or advertise real estate outside the states in which broker or agent licensed. The information presented has been obtained from sources deemed to be reliable, but is not guaranteed or warranted by the agent, broker, or the sellers of these properties. This offering is subject to errors, omissions, prior sale, price change, correction or withdrawal from the market without notice. All references to age, square footage, income, expenses, acreage, carrying capacity, and land classification, etc. are approximate. Prospective buyers are chargeable with and expected to conduct their own independent investigation of the information and the property and to rely only on those results. Sellers reserve the right to accept or reject any and all offers without liability to any buyer or cooperating broker.

Maps are provided for illustration purposes only, the accuracy is not warranted. Parcels on interactive maps are not adjusted to match aerial backgrounds. This information is for reference purposes only and is not a legal document. Data maps contain errors. The seller and seller's agent are making known to all potential buyers that there may be variations between the location of the existing fence lines and the legal description of the deeded property. Seller and seller's agent make no warranties with regard to the location of the fence lines in relationship to the deeded property lines, nor does the Seller make any warranties or representations with regard to the specific acreage contained within the fenced property lines. Seller is selling the property in an "as is" condition, which includes the location of the fences as they exist. Boundaries shown on the accompanying maps are approximate, based on county parcel data. The maps are not to scale. The accuracy of the maps is not guaranteed. Prospective buyers are encouraged to verify fence lines, deeded property lines and acreages using a licensed surveyor at their own expense.



Dakota Plains Realty, LLC Serving North Dakota and Minnesota Fargo, ND 58104 (701) 566-7080 DakotaPlainsRealty.com

