Langell Valley Ranch - Hay, Hunting and Cattle Bonanza 23411 W. Langell Valley Road Bonanza, OR 97623

\$970,000 274± Acres Klamath County









### **SUMMARY**

#### **Address**

23411 W. Langell Valley Road

### City, State Zip

Bonanza, OR 97623

### County

Klamath County

#### Туре

Farms, Hunting Land, Ranches, Recreational Land, Residential Property, Undeveloped Land, Timberland, Horse Property

### Latitude / Longitude

40.000000 / -102.744141

### **Dwelling Square Feet**

1200

#### **Bedrooms / Bathrooms**

2/2

#### **Acreage**

274

#### Price

\$970,000

### **Property Website**

https://www.landleader.com/property/langell-valley-ranch-hay-hunting-and-cattle-bonanza-klamath-oregon/32530










### **PROPERTY DESCRIPTION**

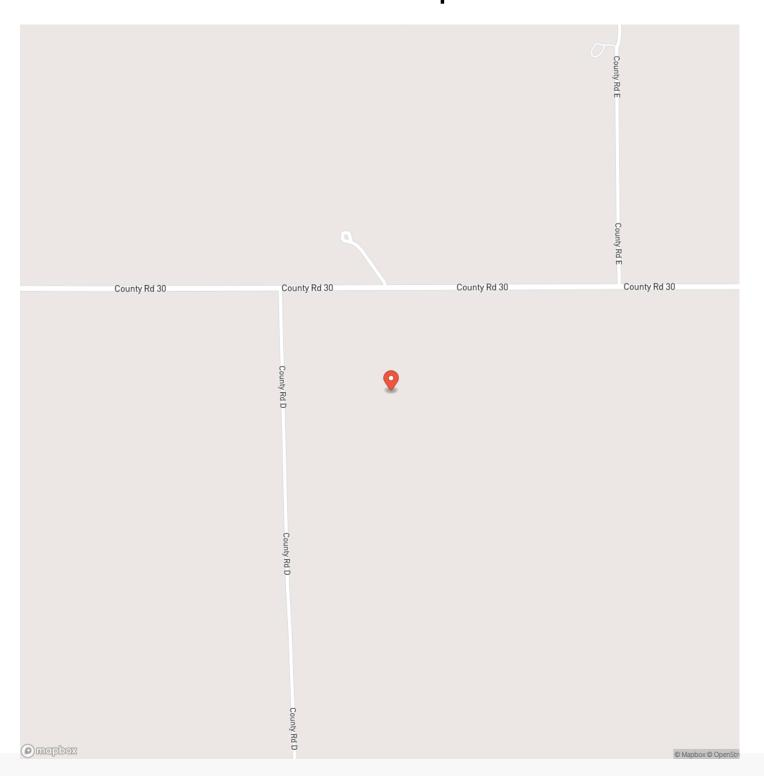
World Class Mule Deer Hunting... Seclusion is only 40 minutes from town. This beautiful ranch comes with seclusion and end-of-the-road privacy. Even though, the road is paved. Just a 40-minute drive east from Klamath Fall is the Beautiful Langell Valley. This ranch is a stone's throw from the California border on West Langell Valley Road. It grows a tremendous amount of grass with water from Clear Lake Reservoir on 88 acres of irrigated ground. Also, a newer well just went into operation for supplemental use and produces approx. 5,000 gallons a minute. See the attached well log. The Mule Deer on this ranch are monster muley genetics. Quail are very prevalent on this ranch along with Mule Deer. This ranch is eligible for 2 buck and 2 bull LOP tags. There is an old home on this ranch that could be remolded however, no added value to the property. The diversity found on this property would work well with any livestock. Here you will find sloping timber ground, native grass meadows and irrigated farm ground. There is plenty of room for a deluxe horse operation. Take a close look at this one. This beautiful ranch is a diamond in the ruff. This property is the one you always dreamed of. Shown By Appointment Only. Please call today and let us show you The Langell Valley Ranch.





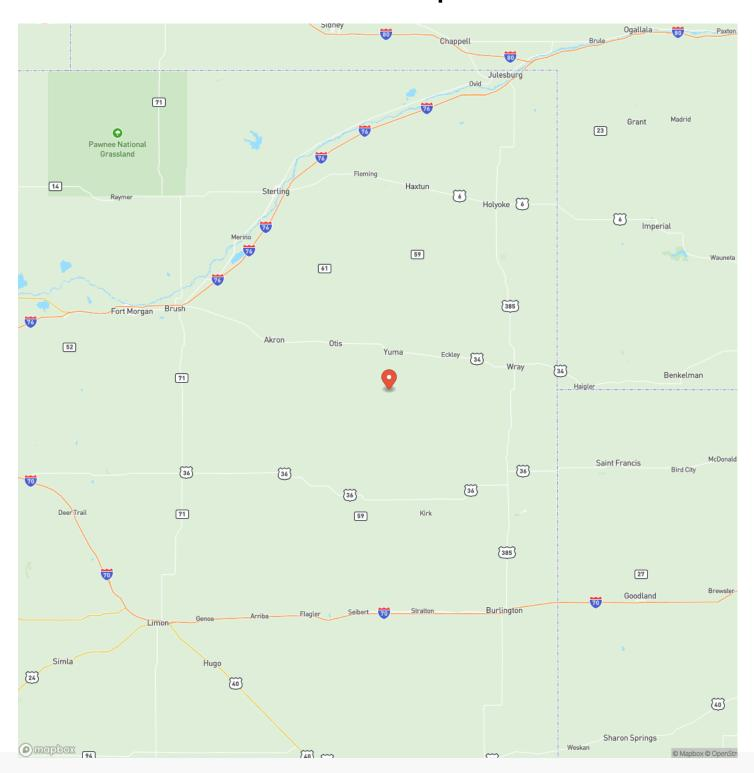


# **Locator Map**



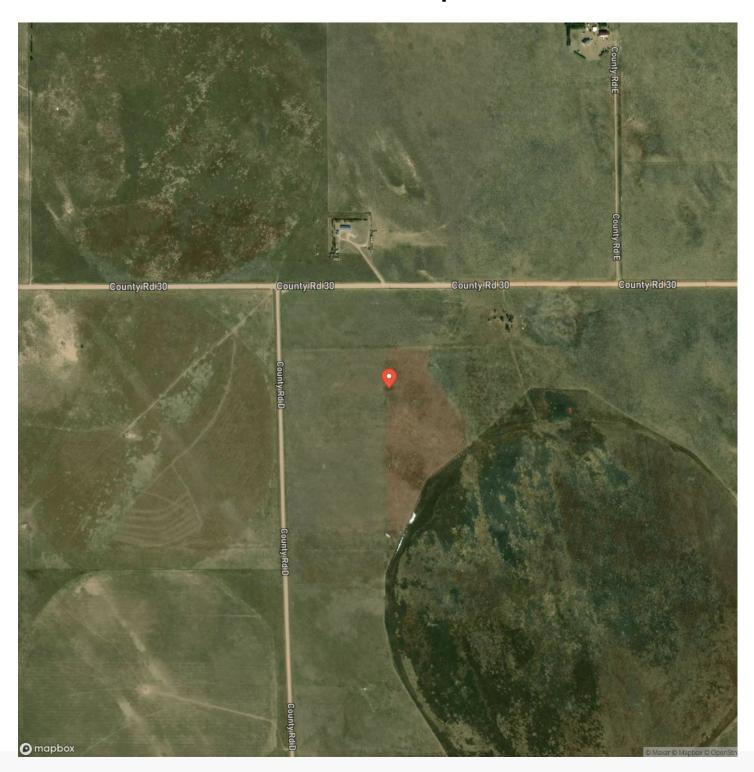


# **Locator Map**





# **Satellite Map**





# LISTING REPRESENTATIVE For more information contact:



### Representative

Timothy O'Neil

### Mobile

(541) 480-3682

### **Email**

tim@landandwildlife.com

#### **Address**

24524 Dobbs Road

City / State / Zip

Bend, OR 97701

<u>NOTES</u>		



NOTES	



### **DISCLAIMERS**

Information in this brochure is provided solely for information purposes and does not constitute an offer to sell or advertise real estate outside the states in which broker or agent licensed. The information presented has been obtained from sources deemed to be reliable, but is not guaranteed or warranted by the agent, broker, or the sellers of these properties. This offering is subject to errors, omissions, prior sale, price change, correction or withdrawal from the market without notice. All references to age, square footage, income, expenses, acreage, carrying capacity, and land classification, etc. are approximate. Prospective buyers are chargeable with and expected to conduct their own independent investigation of the information and the property and to rely only on those results. Sellers reserve the right to accept or reject any and all offers without liability to any buyer or cooperating broker.

Maps are provided for illustration purposes only, the accuracy is not warranted. Parcels on interactive maps are not adjusted to match aerial backgrounds. This information is for reference purposes only and is not a legal document. Data maps contain errors. The seller and seller's agent are making known to all potential buyers that there may be variations between the location of the existing fence lines and the legal description of the deeded property. Seller and seller's agent make no warranties with regard to the location of the fence lines in relationship to the deeded property lines, nor does the Seller make any warranties or representations with regard to the specific acreage contained within the fenced property lines. Seller is selling the property in an "as is" condition, which includes the location of the fences as they exist. Boundaries shown on the accompanying maps are approximate, based on county parcel data. The maps are not to scale. The accuracy of the maps is not guaranteed. Prospective buyers are encouraged to verify fence lines, deeded property lines and acreages using a licensed surveyor at their own expense.



Land and Wildlife LLC
Serving Oregon, Washington, and Idaho
Medford, OR 97504
(866) 559-3478
https://www.landleader.com/brokerage/land-and-wildlife-llc

