Elk Creek 474 acres Elk Creek Road Trail, OR 97541 \$649,900 474± Acres Jackson County









Elk Creek 474 acres Trail, OR / Jackson County

SUMMARY

Address

Elk Creek Road

City, State Zip

Trail, OR 97541

County

Jackson County

Турє

Hunting Land, Recreational Land, Timberland

Latitude / Longitude

42.846012 / -122.607765

Acreage

474

Price

\$649,900

Property Website

https://www.landleader.com/property/elk-creek-474-acresjackson-oregon/31763










Elk Creek 474 acres Trail, OR / Jackson County

PROPERTY DESCRIPTION

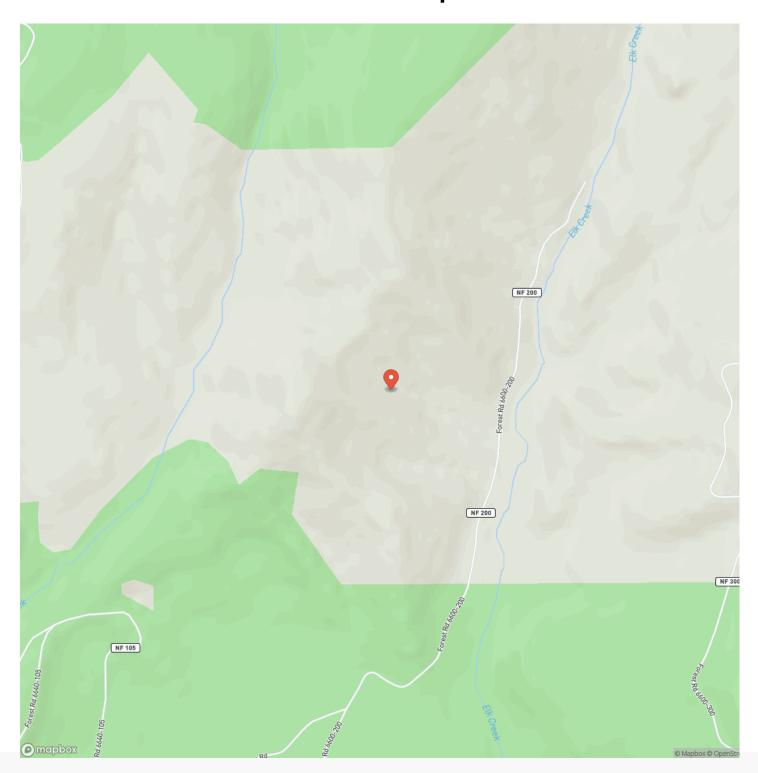
Government land surrounds these 474 acres on all sides, making it an ideal, hard to find location for complete privacy. Two, year-round creeks provide picturesque settings, perfect for camping and hiking. This property presents a prime opportunity for hunters as a variety of wildlife roam this area including, deer, elk, and bear. Just 45 minutes to downtown Shady Cove and Lost Creek Lake. Come build your dream home, or two on this beautifully wooded and secluded piece of land.





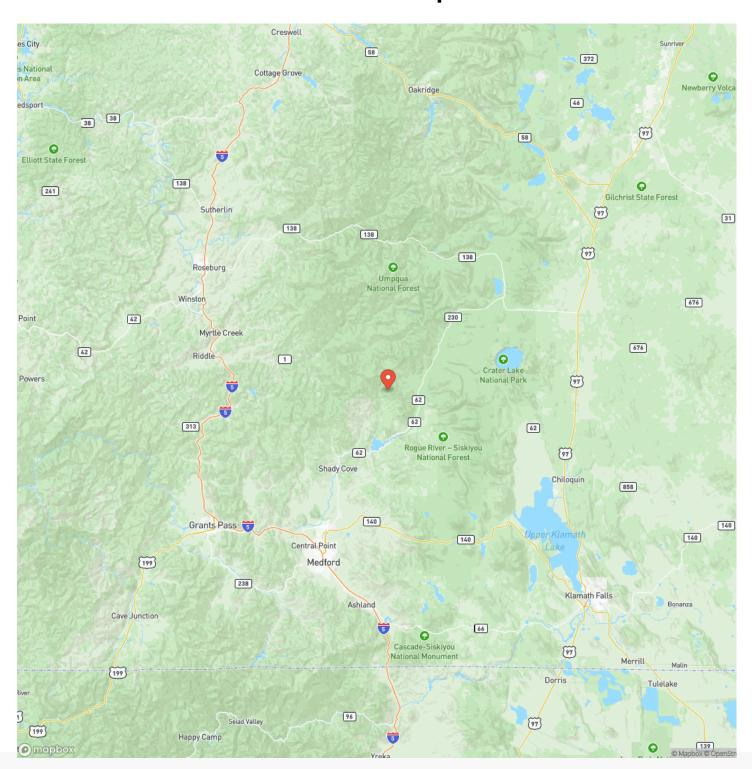


Locator Map





Locator Map





Satellite Map





Elk Creek 474 acres Trail, OR / Jackson County

LISTING REPRESENTATIVE For more information contact:



Representative

Tom Damon

Mobile

(541) 944-2344

Email

Tom@landandwildlife.com

Address

2389 Terri Drive

City / State / Zip

Medford, OR 97504

<u>NOTES</u>			



NOTES	



DISCLAIMERS

Information in this brochure is provided solely for information purposes and does not constitute an offer to sell or advertise real estate outside the states in which broker or agent licensed. The information presented has been obtained from sources deemed to be reliable, but is not guaranteed or warranted by the agent, broker, or the sellers of these properties. This offering is subject to errors, omissions, prior sale, price change, correction or withdrawal from the market without notice. All references to age, square footage, income, expenses, acreage, carrying capacity, and land classification, etc. are approximate. Prospective buyers are chargeable with and expected to conduct their own independent investigation of the information and the property and to rely only on those results. Sellers reserve the right to accept or reject any and all offers without liability to any buyer or cooperating broker.

Maps are provided for illustration purposes only, the accuracy is not warranted. Parcels on interactive maps are not adjusted to match aerial backgrounds. This information is for reference purposes only and is not a legal document. Data maps contain errors. The seller and seller's agent are making known to all potential buyers that there may be variations between the location of the existing fence lines and the legal description of the deeded property. Seller and seller's agent make no warranties with regard to the location of the fence lines in relationship to the deeded property lines, nor does the Seller make any warranties or representations with regard to the specific acreage contained within the fenced property lines. Seller is selling the property in an "as is" condition, which includes the location of the fences as they exist. Boundaries shown on the accompanying maps are approximate, based on county parcel data. The maps are not to scale. The accuracy of the maps is not guaranteed. Prospective buyers are encouraged to verify fence lines, deeded property lines and acreages using a licensed surveyor at their own expense.



Land and Wildlife LLC
Serving Oregon, Washington, and Idaho
Medford, OR 97504
(866) 559-3478
https://www.landleader.com/brokerage/land-and-wildlife-llc

