Brownsville Rd. - Tract 2 000 Brownsville Road Greers Ferry, AR 72067 \$59,000 3± Acres Cleburne County









Brownsville Rd. - Tract 2 Greers Ferry, AR / Cleburne County

SUMMARY

Address

000 Brownsville Road

City, State Zip

Greers Ferry, AR 72067

County

Cleburne County

Туре

Hunting Land, Recreational Land, Undeveloped Land, Timberland, Lot

Latitude / Longitude

35.5672811 / -92.2063788

Acreage

3

Price

\$59,000

Property Website

https://habitatlandcompany.com/property/brownsville-rd-tract-2-cleburne-arkansas/33490









PROPERTY DESCRIPTION

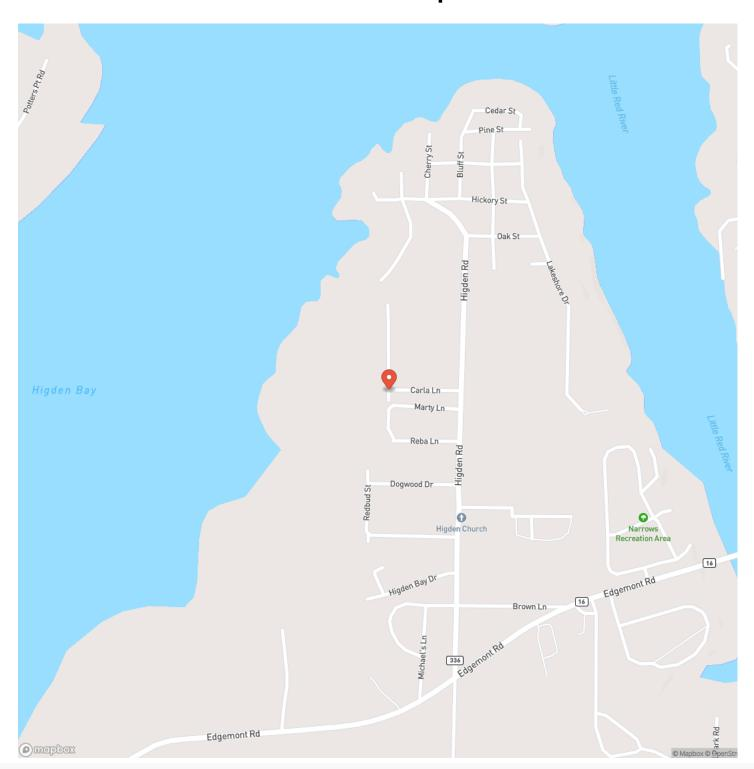
3 acres +/- located north of Greers Ferry Lake bear the community of Brownsville, AR. This wooded tract features paved road frontage with access to electric and rural water along the road. This piece would make for a great house or cabin site, especially with it being less than 2 miles from the Cherokee Park launch ramp. The topography provides a good feel being that it is flat enough to build on as you get deeper into the property, yet it feels like you're perched up on a knob looking back north. This particular tract is one of two tracts that make up 6 acres... tract 2 being the eastern tract. If desired, up to 6 acres total could be purchased. Mineral rights do not convey.





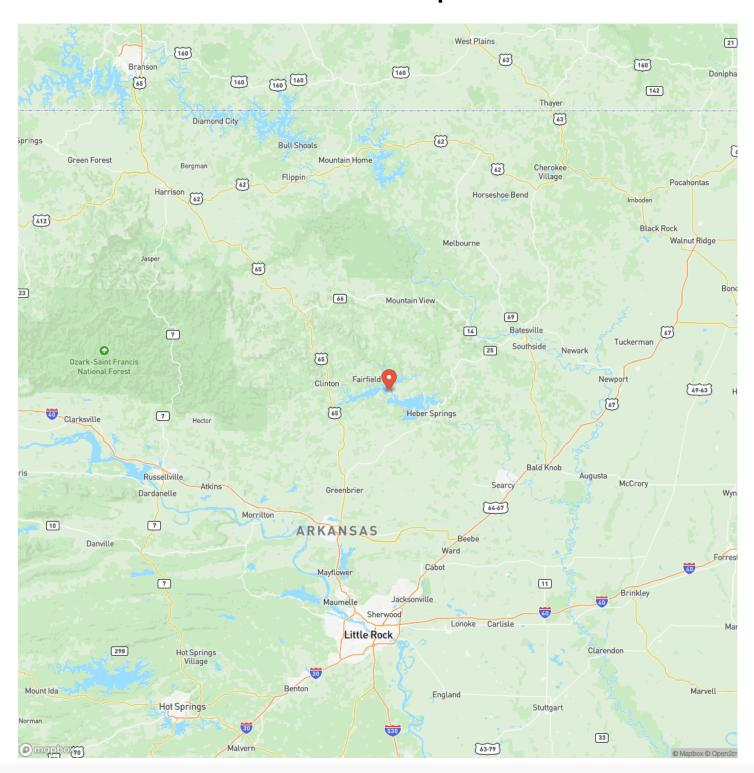


Locator Map



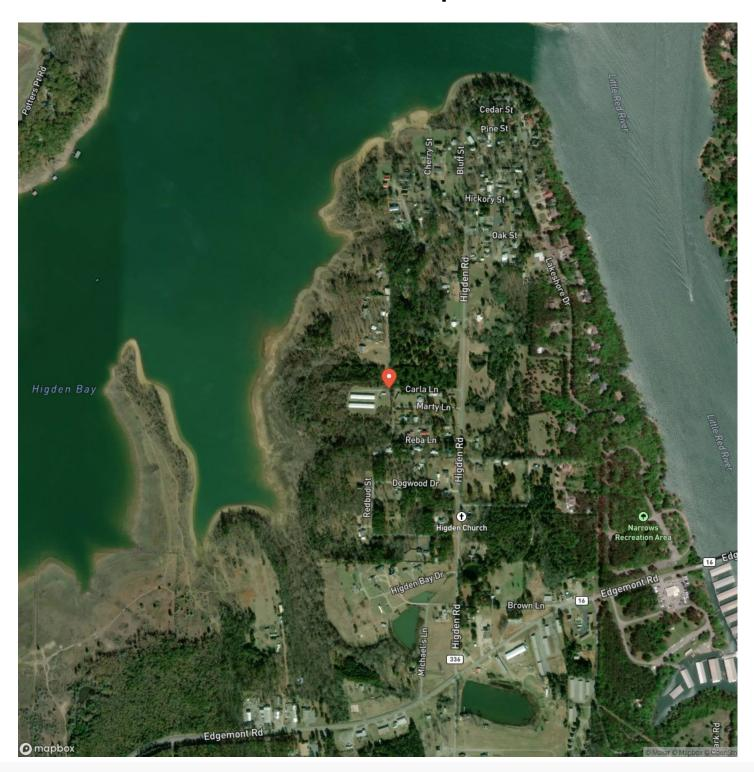


Locator Map





Satellite Map





Brownsville Rd. - Tract 2 Greers Ferry, AR / Cleburne County

LISTING REPRESENTATIVE For more information contact:



Representative

Cody Louks

Mobile

(501) 207-2609

Emai

cody@habitatlandcompany.com

Address

418 E Booth

City / State / Zip

Searcy, AR 72143

NOTES		



<u>NOTES</u>		



DISCLAIMERS

Information in this brochure is provided solely for information purposes and does not constitute an offer to sell or advertise real estate outside the states in which broker or agent licensed. The information presented has been obtained from sources deemed to be reliable, but is not guaranteed or warranted by the agent, broker, or the sellers of these properties. This offering is subject to errors, omissions, prior sale, price change, correction or withdrawal from the market without notice. All references to age, square footage, income, expenses, acreage, carrying capacity, and land classification, etc. are approximate. Prospective buyers are chargeable with and expected to conduct their own independent investigation of the information and the property and to rely only on those results. Sellers reserve the right to accept or reject any and all offers without liability to any buyer or cooperating broker.

Maps are provided for illustration purposes only, the accuracy is not warranted. Parcels on interactive maps are not adjusted to match aerial backgrounds. This information is for reference purposes only and is not a legal document. Data maps contain errors. The seller and seller's agent are making known to all potential buyers that there may be variations between the location of the existing fence lines and the legal description of the deeded property. Seller and seller's agent make no warranties with regard to the location of the fence lines in relationship to the deeded property lines, nor does the Seller make any warranties or representations with regard to the specific acreage contained within the fenced property lines. Seller is selling the property in an "as is" condition, which includes the location of the fences as they exist. Boundaries shown on the accompanying maps are approximate, based on county parcel data. The maps are not to scale. The accuracy of the maps is not guaranteed. Prospective buyers are encouraged to verify fence lines, deeded property lines and acreages using a licensed surveyor at their own expense.



Habitat Land Company 418 E. Booth Rd Searcy, AR 72143 (870) 830-5263 https://www.habitatlandcompany.com/

