Primitive Cabin on Secluded Tract 0 Von Glen Nell Rd Wellston, OH 45692 \$65,000 8± Acres Jackson County









Primitive Cabin on Secluded Tract Wellston, OH / Jackson County

SUMMARY

Address

0 Von Glen Nell Rd

City, State Zip

Wellston, OH 45692

County

Jackson County

Type

Hunting Land, Recreational Land

Acreage

8

Price

\$65,000

Property Website

https://arrowhead land company.com/property/primitive-cabin-on-secluded-tract-jackson-ohio/36660/









Primitive Cabin on Secluded Tract Wellston, OH / Jackson County

PROPERTY DESCRIPTION

Whether you're looking for a weekend getaway, hunting camp, or just a piece of dirt with public land access, this affordable property should not go unnoticed. This particular property rests at the end of a gated shared drive. There is a trail, passable with 4x4 truck, right back to the primitive cabin with space for parking. A creek winds through the lower portion of the property that includes rock faces and a small waterfall. Several rubs and scrapes indicate that whitetail deer are traveling through the property as well. The lower portion of this property has some mature timber while the upper portion boasts a high stem density of young trees perfect for cover of wildlife in the area. Possibly the most appealing feature of this beautiful property is that it is bordered on one side by a state forest affording access to more than 2,500 acres of public hunting or recreation. The state forest also has several miles of ATV/UTV trails. Just north of the state forest is more than 2,400 additional acres of wildlife area. The cabin on this property is primitive but wired for generator use, making your time here a little more cozy. The cabin has a small loft area as well as a front porch. You don't need big land to kill big deer, you just need the "Right" land and this affordable tract appears to be just that. Call Brian Whitt at 937.545.7764 or Colton Trego at 937.344.4328 for complete details and showing today!

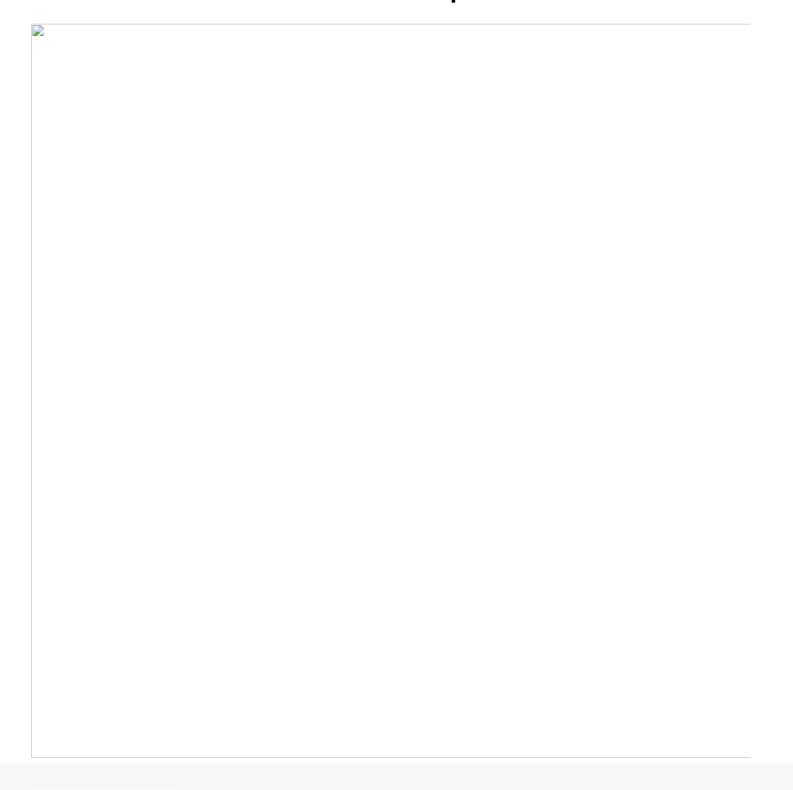


Primitive Cabin on Secluded Tract Wellston, OH / Jackson County






Locator Map



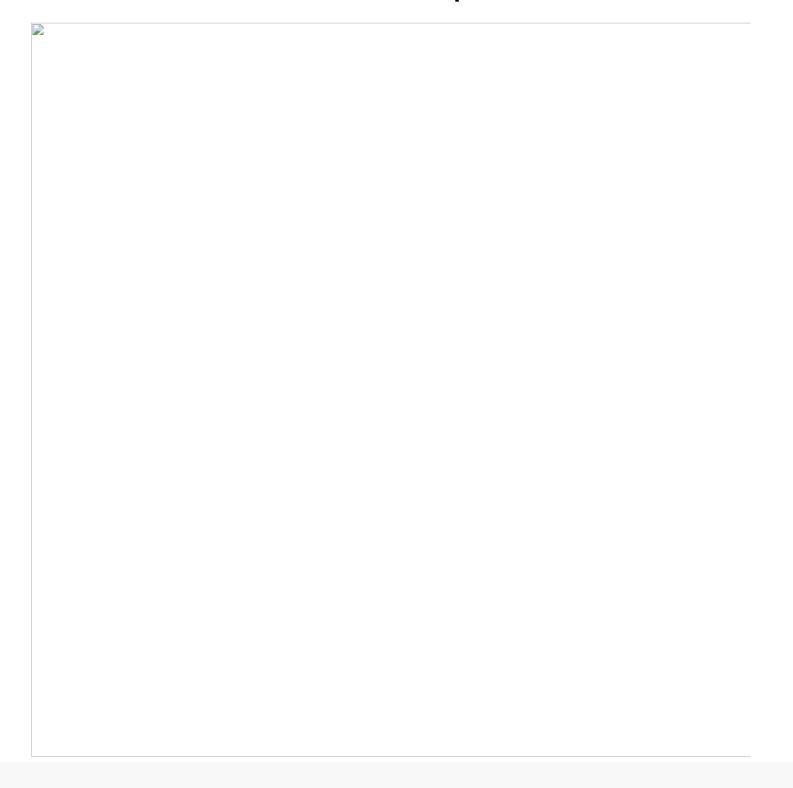


Locator Map





Satellite Map





Primitive Cabin on Secluded Tract Wellston, OH / Jackson County

LISTING REPRESENTATIVE For more information contact:



Representative

Brian Whitt

Mobile

(937) 545-7764

Emai

brian.whitt@arrowheadlandcompany.com

Address

City / State / Zip

Rarden, OH 45671

NOTES		



<u>NOTES</u>	



MORE INFO ONLINE:

DISCLAIMERS

Information in this brochure is provided solely for information purposes and does not constitute an offer to sell or advertise real estate outside the states in which broker or agent licensed. The information presented has been obtained from sources deemed to be reliable, but is not guaranteed or warranted by the agent, broker, or the sellers of these properties. This offering is subject to errors, omissions, prior sale, price change, correction or withdrawal from the market without notice. All references to age, square footage, income, expenses, acreage, carrying capacity, and land classification, etc. are approximate. Prospective buyers are chargeable with and expected to conduct their own independent investigation of the information and the property and to rely only on those results. Sellers reserve the right to accept or reject any and all offers without liability to any buyer or cooperating broker.

Maps are provided for illustration purposes only, the accuracy is not warranted. Parcels on interactive maps are not adjusted to match aerial backgrounds. This information is for reference purposes only and is not a legal document. Data maps contain errors. The seller and seller's agent are making known to all potential buyers that there may be variations between the location of the existing fence lines and the legal description of the deeded property. Seller and seller's agent make no warranties with regard to the location of the fence lines in relationship to the deeded property lines, nor does the Seller make any warranties or representations with regard to the specific acreage contained within the fenced property lines. Seller is selling the property in an "as is" condition, which includes the location of the fences as they exist. Boundaries shown on the accompanying maps are approximate, based on county parcel data. The maps are not to scale. The accuracy of the maps is not guaranteed. Prospective buyers are encouraged to verify fence lines, deeded property lines and acreages using a licensed surveyor at their own expense.



MORE INFO ONLINE:

Arrowhead Land Company 205 E Dewey Ave Sapulpa, OK 74066 (405) 415-5977 www.arrowheadlandcompany.com

