Cedar Grove on Meyer 3423 Meyer Road Festus, MO 63028 \$40,000 3.670± Acres Jefferson County









Cedar Grove on Meyer Festus, MO / Jefferson County

SUMMARY

Address

3423 Meyer Road

City, State Zip

Festus, MO 63028

County

Jefferson County

Type

Undeveloped Land

Latitude / Longitude

38.198797 / -90.471079

Taxes (Annually)

182

Acreage

3.670

Price

\$40,000

Property Website

https://livingthedreamland.com/property/cedar-grove-on-meyer-jefferson-missouri/37899/









PROPERTY DESCRIPTION

Looking for a beautiful and private piece of land to build your dream home? Look no further than this stunning 3.67ac lot located just minutes away from Festus. This property has water, electric and gas utilities that are conveniently available along the road, giving you peace of mind that your new home will have everything it needs. Plus a driveway space has already been cleared so you can start imagining your ideal entrance. This lot is truly the ideal spot for anyone looking to build their dream home in a peaceful, natural setting.



Cedar Grove on Meyer Festus, MO / Jefferson County



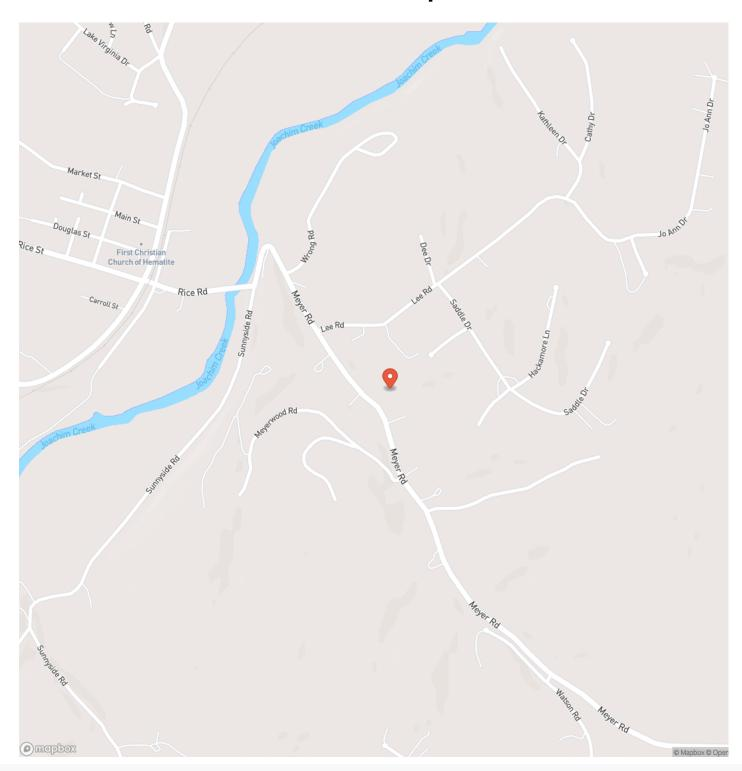






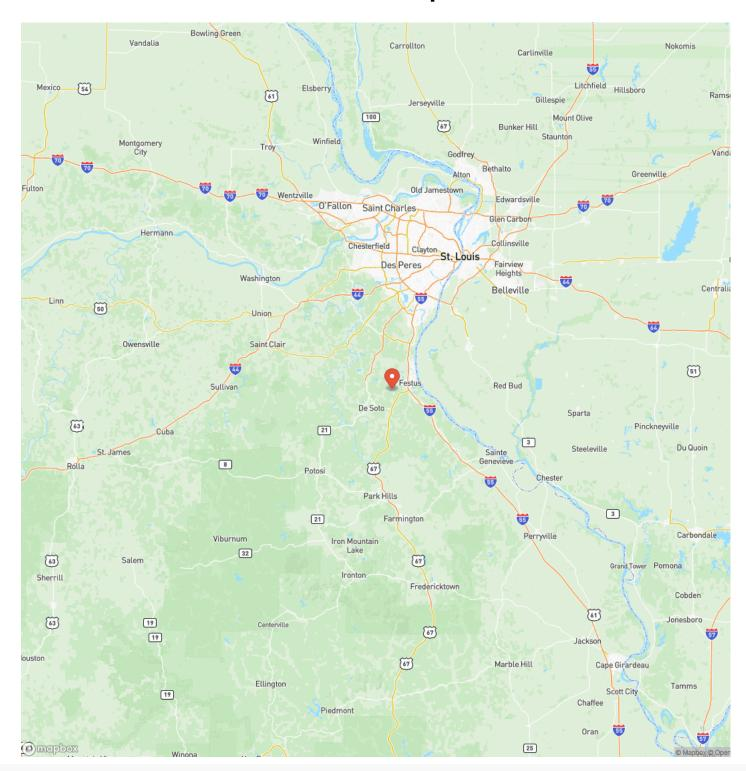


Locator Map



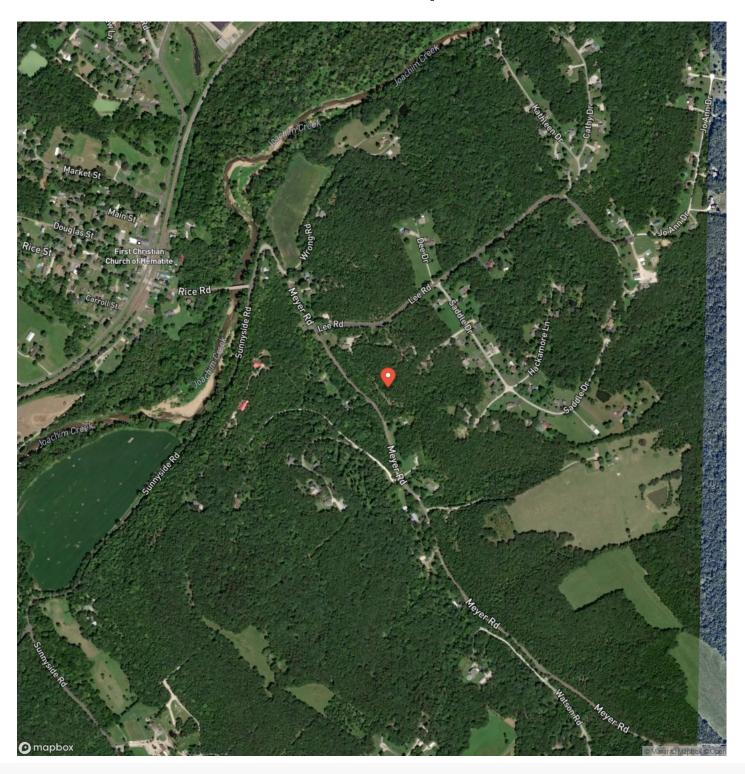


Locator Map





Satellite Map





LISTING REPRESENTATIVE

For more information contact:



Representative

John Echele

Mobile

(636) 288-7569

Email

john@livingthedreamland.com

Address

City / State / Zip

Washington, MO 63090

<u>NOTES</u>			



<u>NOTES</u>		



DISCLAIMERS

Information in this brochure is provided solely for information purposes and does not constitute an offer to sell or advertise real estate outside the states in which broker or agent licensed. The information presented has been obtained from sources deemed to be reliable, but is not guaranteed or warranted by the agent, broker, or the sellers of these properties. This offering is subject to errors, omissions, prior sale, price change, correction or withdrawal from the market without notice. All references to age, square footage, income, expenses, acreage, carrying capacity, and land classification, etc. are approximate. Prospective buyers are chargeable with and expected to conduct their own independent investigation of the information and the property and to rely only on those results. Sellers reserve the right to accept or reject any and all offers without liability to any buyer or cooperating broker.

Maps are provided for illustration purposes only, the accuracy is not warranted. Parcels on interactive maps are not adjusted to match aerial backgrounds. This information is for reference purposes only and is not a legal document. Data maps contain errors. The seller and seller's agent are making known to all potential buyers that there may be variations between the location of the existing fence lines and the legal description of the deeded property. Seller and seller's agent make no warranties with regard to the location of the fence lines in relationship to the deeded property lines, nor does the Seller make any warranties or representations with regard to the specific acreage contained within the fenced property lines. Seller is selling the property in an "as is" condition, which includes the location of the fences as they exist. Boundaries shown on the accompanying maps are approximate, based on county parcel data. The maps are not to scale. The accuracy of the maps is not guaranteed. Prospective buyers are encouraged to verify fence lines, deeded property lines and acreages using a licensed surveyor at their own expense.



Living The Dream Outdoor Properties 515 S. Franklin St Cuba, MO 65453 (855) 289-3478 https://livingthedreamland.com/

