22 Acres - Lincoln County - Homesite, Hunting, Recreation N 3500 Road Sparks, OK 74869

\$119,000 22± Acres Lincoln County



SUMMARY

Address N 3500 Road

City, State Zip Sparks, OK 74869

County Lincoln County

Туре

Hunting Land, Recreational Land, Undeveloped Land, Horse Property, Lot

Latitude / Longitude 35.548923 / -96.772632


Taxes (Annually) 100

Acreage 22

Price \$119,000

Property Website

https://oklahomalandmark.com/property/22-acres-lincoln-countyhomesite-hunting-recreation-lincoln-oklahoma/59997

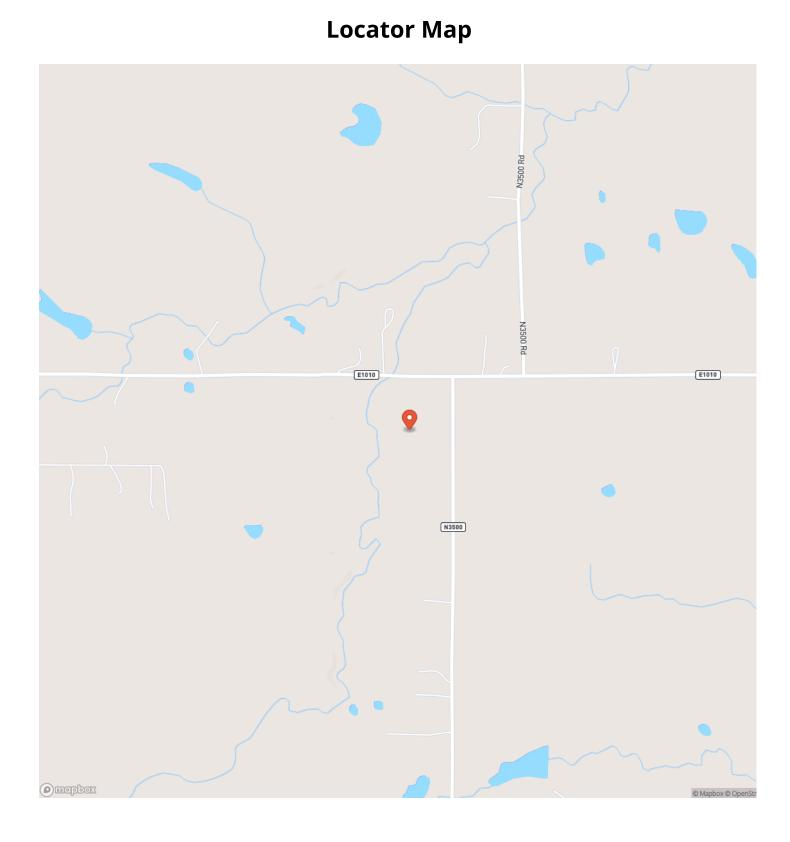


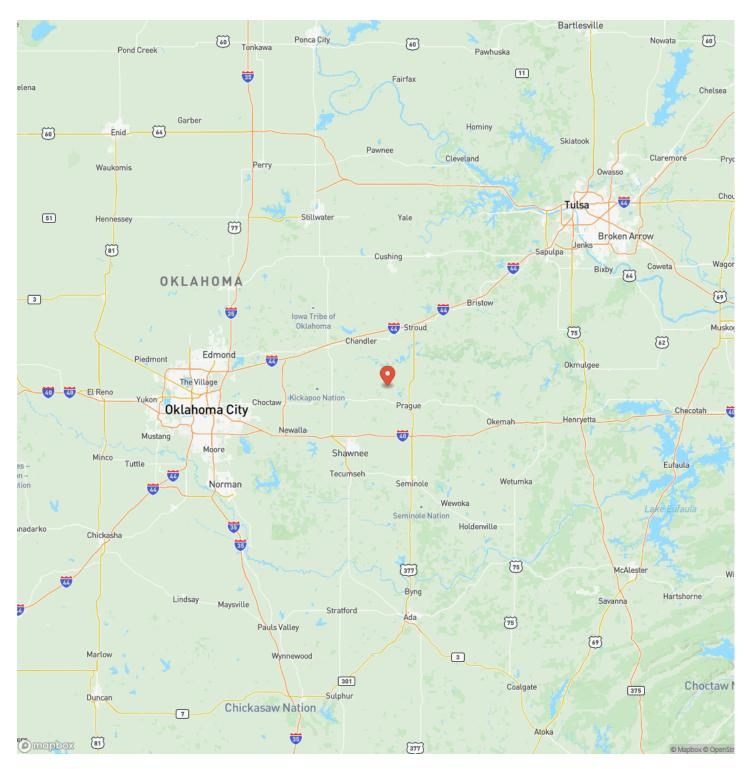
PROPERTY DESCRIPTION

Discover the perfect blend of nature and opportunity with this remarkable 22-acre property in Sparks, OK. Ideal for a homesite, hunting retreat, or recreational haven, this land offers endless possibilities. The beautiful creek bottom provides a serene and picturesque landscape, while the lush surroundings promise a peaceful escape from the hustle and bustle of everyday life. Located within the Prague school district. Adjoining land is available, allowing you to expand your vision and create the ultimate sanctuary. Embrace the beauty and potential of this exceptional acreage and make it your own. Call me and let's go take a look today.

22 Acres - Lincoln County - Homesite, Hunting, Recreation Sparks, OK / Lincoln County

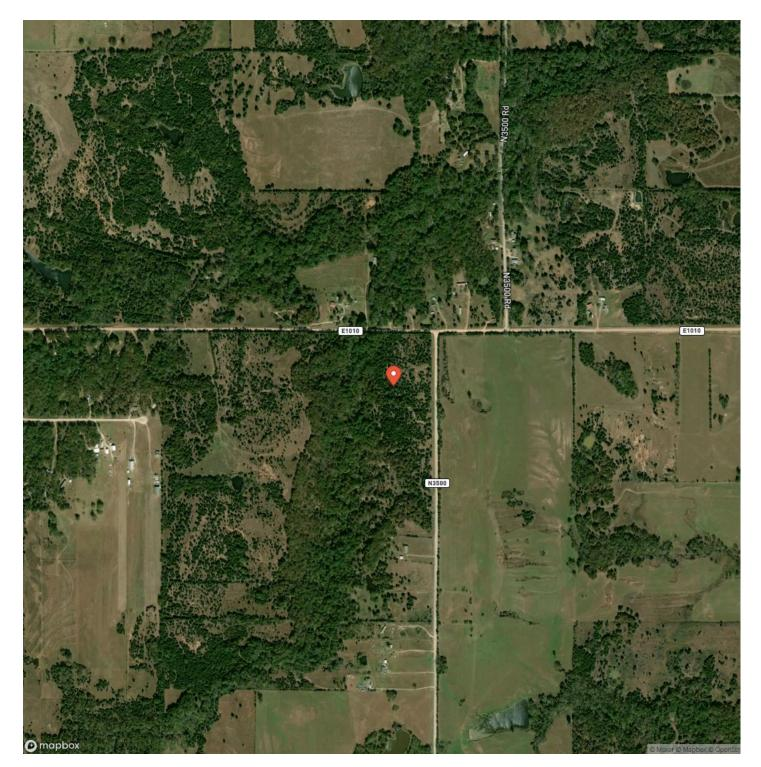






Locator Map

Satellite Map



LISTING REPRESENTATIVE For more information contact:



Representative

Blake Merritt

Mobile (405) 317-8670

Office (405) 317-8670

Email blake@OklahomaLandmark.com

Address

City / State / Zip

<u>NOTES</u>

N	ΟΤ	ES

DISCLAIMERS

Information in this brochure is provided solely for information purposes and does not constitute an offer to sell or advertise real estate outside the states in which broker or agent licensed. The information presented has been obtained from sources deemed to be reliable, but is not guaranteed or warranted by the agent, broker, or the sellers of these properties. This offering is subject to errors, omissions, prior sale, price change, correction or withdrawal from the market without notice. All references to age, square footage, income, expenses, acreage, carrying capacity, and land classification, etc. are approximate. Prospective buyers are chargeable with and expected to conduct their own independent investigation of the information and the property and to rely only on those results. Sellers reserve the right to accept or reject any and all offers without liability to any buyer or cooperating broker.

Maps are provided for illustration purposes only, the accuracy is not warranted. Parcels on interactive maps are not adjusted to match aerial backgrounds. This information is for reference purposes only and is not a legal document. Data maps contain errors. The seller and seller's agent are making known to all potential buyers that there may be variations between the location of the existing fence lines and the legal description of the deeded property. Seller and seller's agent make no warranties with regard to the location of the fence lines in relationship to the deeded property lines, nor does the Seller make any warranties or representations with regard to the specific acreage contained within the fenced property lines. Seller is selling the property in an "as is" condition, which includes the location of the fences as they exist. Boundaries shown on the accompanying maps are approximate, based on county parcel data. The maps are not to scale. The accuracy of the maps is not guaranteed. Prospective buyers are encouraged to verify fence lines, deeded property lines and acreages using a licensed surveyor at their own expense. Metro Mark Real Estate 6501 Avondale Drive Nichols Hills, OK 73116 (405) 848-8818