Arcadia 5+ Acres LOT 9 Luther, OK 73054

\$270,000 9.500± Acres Oklahoma County









SUMMARY

City, State Zip

Luther, OK 73054

County

Oklahoma County

Туре

Farms, Hunting Land, Recreational Land

Latitude / Longitude 35.639397 / -97.26163

Acreage


9.500

Price


\$270,000

Property Website

https://greatplainslandcompany.com/detail/arcadia-5-acres-lot-9-oklahoma-oklahoma/55132/









PROPERTY DESCRIPTION

This haven is nestled into mature timber and bursting with an abundance of wildlife. Located a short 13 minutes to I-35 and less than 5 minutes from turnpike access it is the perfect location for country living with the perks of being in the city. Arcadia lake is a short 10 minute drive and Will Rogers airport is just 40 minutes away. Have the joys of country living while still being on a black top road. This 9+ acres could be yours to build your dream home.

- 15 min to Oklahoma Christian School
- 1 hr 15 min to Tulsa
- OG&E Power available along Choctaw Rd.
- Must install well and septic, average local water wells produce 30-40 GPM.
- Estimated annual taxes \$340





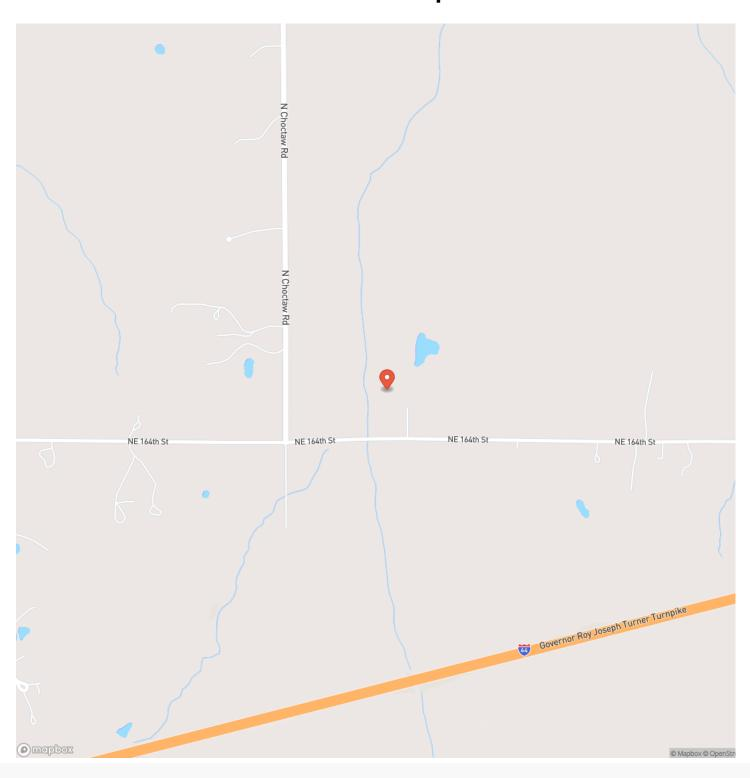








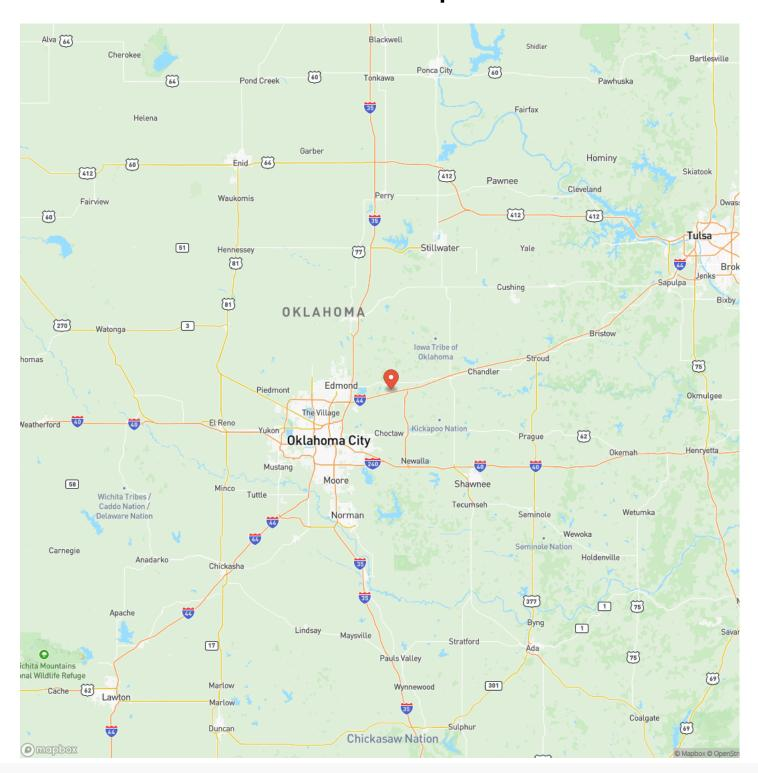
Locator Map





MORE INFO ONLINE:

Locator Map





MORE INFO ONLINE:

Satellite Map





LISTING REPRESENTATIVE For more information contact:



Representative

Kale Crocker

Mobile

(580) 216-8160

Email

kale@greatplains.land

Address

City / State / Zip

Stillwater, OK 74074

NOTES		



NOTES	



DISCLAIMERS

Information in this brochure is provided solely for information purposes and does not constitute an offer to sell or advertise real estate outside the states in which broker or agent licensed. The information presented has been obtained from sources deemed to be reliable, but is not guaranteed or warranted by the agent, broker, or the sellers of these properties. This offering is subject to errors, omissions, prior sale, price change, correction or withdrawal from the market without notice. All references to age, square footage, income, expenses, acreage, carrying capacity, and land classification, etc. are approximate. Prospective buyers are chargeable with and expected to conduct their own independent investigation of the information and the property and to rely only on those results. Sellers reserve the right to accept or reject any and all offers without liability to any buyer or cooperating broker.

Maps are provided for illustration purposes only, the accuracy is not warranted. Parcels on interactive maps are not adjusted to match aerial backgrounds. This information is for reference purposes only and is not a legal document. Data maps contain errors. The seller and seller's agent are making known to all potential buyers that there may be variations between the location of the existing fence lines and the legal description of the deeded property. Seller and seller's agent make no warranties with regard to the location of the fence lines in relationship to the deeded property lines, nor does the Seller make any warranties or representations with regard to the specific acreage contained within the fenced property lines. Seller is selling the property in an "as is" condition, which includes the location of the fences as they exist. Boundaries shown on the accompanying maps are approximate, based on county parcel data. The maps are not to scale. The accuracy of the maps is not guaranteed. Prospective buyers are encouraged to verify fence lines, deeded property lines and acreages using a licensed surveyor at their own expense.



Great Plains Land Company 501 N. Walker St. Oklahoma City, OK 73102 (405) 255-0051 greatplainslandcompany.com

