Banner Rd 60 Banner, OK 73099

\$975,000 60± Acres Canadian County









Banner Rd 60 Banner, OK / Canadian County

SUMMARY

City, State Zip

Banner, OK 73099

County

Canadian County

Type

Farms, Hunting Land, Recreational Land, Undeveloped Land, Lot, Business Opportunity

Latitude / Longitude

35.642178 / -97.844684

Taxes (Annually)

350

Acreage

60

Price

\$975,000

Property Website

https://greatplainslandcompany.com/detail/banner-rd-60-canadian-oklahoma/56220/









Banner Rd 60 Banner, OK / Canadian County


PROPERTY DESCRIPTION

This 60 Acres is an amazing opporutnity to build your dream home, or an invesment opportunity for future development. It borders NW Hwy 3 and 164th just East of Banner Rd. Surveyed, Fully fenced with small pond and lots of trees. Wildlife, Beautiful sunrises and sunsets.164th is newly graveled. Piedmont/Okarche school district. A must see to appreciate with no ugly high lines or oil wells in your view. Just beautiful land, pond and trees. (This property won't last long.) Serious inquiries only please.

- 12 min to the Turnpike
- 10 min to Piedmont
- 10 min to Yukon
- 1 Acre Pond
- Beautiful Sunsets
- Power available

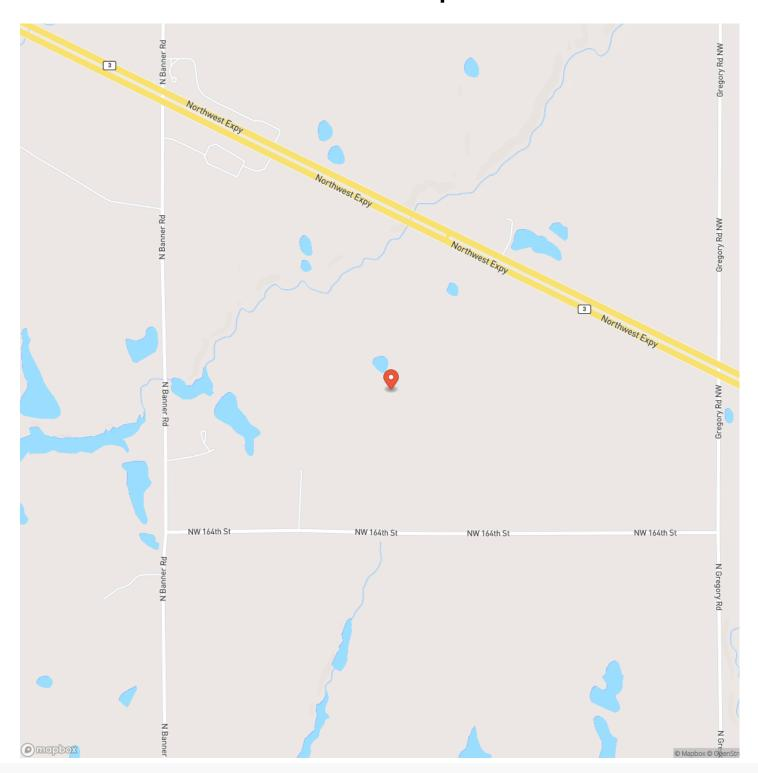
When purchasing a property listed by Great Plains Land Company, a Buyer's Broker, if applicable, must be identified on the first contact and must be present at the initial showing of the property in order to participate in a real estate commission. If these conditions are not met, compensation, if any, will be at the sole discretion of Great Plains Land Company.





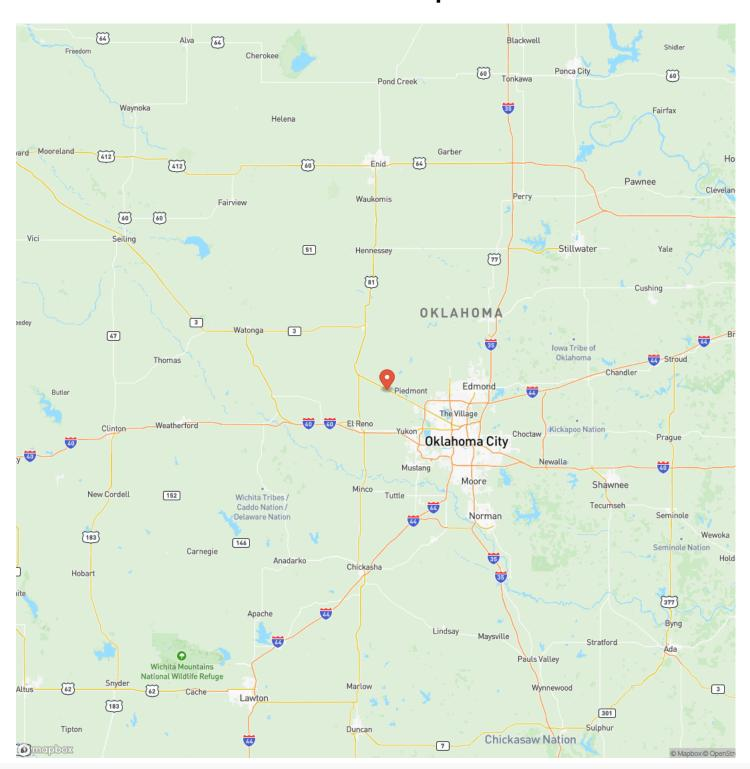


Locator Map





Locator Map





Satellite Map





Banner Rd 60 Banner, OK / Canadian County

LISTING REPRESENTATIVE For more information contact:



Representative

Kale Crocker

Mobile

(580) 216-8160

Email

kale@greatplains.land

Address

City / State / Zip

Stillwater, OK 74074

<u>NOTES</u>		



NOTES	



DISCLAIMERS

Information in this brochure is provided solely for information purposes and does not constitute an offer to sell or advertise real estate outside the states in which broker or agent licensed. The information presented has been obtained from sources deemed to be reliable, but is not guaranteed or warranted by the agent, broker, or the sellers of these properties. This offering is subject to errors, omissions, prior sale, price change, correction or withdrawal from the market without notice. All references to age, square footage, income, expenses, acreage, carrying capacity, and land classification, etc. are approximate. Prospective buyers are chargeable with and expected to conduct their own independent investigation of the information and the property and to rely only on those results. Sellers reserve the right to accept or reject any and all offers without liability to any buyer or cooperating broker.

Maps are provided for illustration purposes only, the accuracy is not warranted. Parcels on interactive maps are not adjusted to match aerial backgrounds. This information is for reference purposes only and is not a legal document. Data maps contain errors. The seller and seller's agent are making known to all potential buyers that there may be variations between the location of the existing fence lines and the legal description of the deeded property. Seller and seller's agent make no warranties with regard to the location of the fence lines in relationship to the deeded property lines, nor does the Seller make any warranties or representations with regard to the specific acreage contained within the fenced property lines. Seller is selling the property in an "as is" condition, which includes the location of the fences as they exist. Boundaries shown on the accompanying maps are approximate, based on county parcel data. The maps are not to scale. The accuracy of the maps is not guaranteed. Prospective buyers are encouraged to verify fence lines, deeded property lines and acreages using a licensed surveyor at their own expense.



Great Plains Land Company 501 N. Walker St. Oklahoma City, OK 73102 (405) 255-0051 greatplainslandcompany.com

