(197 Acres) FM 548, Forney, TX 197 Acres FM 548 Forney, TX 75126 \$21,538,736 197.780± Acres Kaufman County







(197 Acres) FM 548, Forney, TX Forney, TX / Kaufman County

SUMMARY

Address

197 Acres FM 548

City, State Zip

Forney, TX 75126

County

Kaufman County

Type

Undeveloped Land, Ranches, Hunting Land, Recreational Land

Latitude / Longitude

32.78556 / -96.393569

Acreage

197.780

Price

\$21,538,736

Property Website

https://northtexasrealestate.com/property/197-acres-fm-548-forney-tx-kaufman-texas/75304/









PROPERTY DESCRIPTION

197.785 Acres in a prime growth area in Forney, TX! Property is just North of the new North Forney High School with several new subdivisions being built nearby and is outside city limits. There is approximately 1800 feet of frontage on FM 548 and property is over 5000' deep. Ag exempt with no floodplain. Currently all crop. There are new water and gas lines currently being installed on FM 548. For more information on utilities, contact the City of Forney.



(197 Acres) FM 548, Forney, TX Forney, TX / Kaufman County





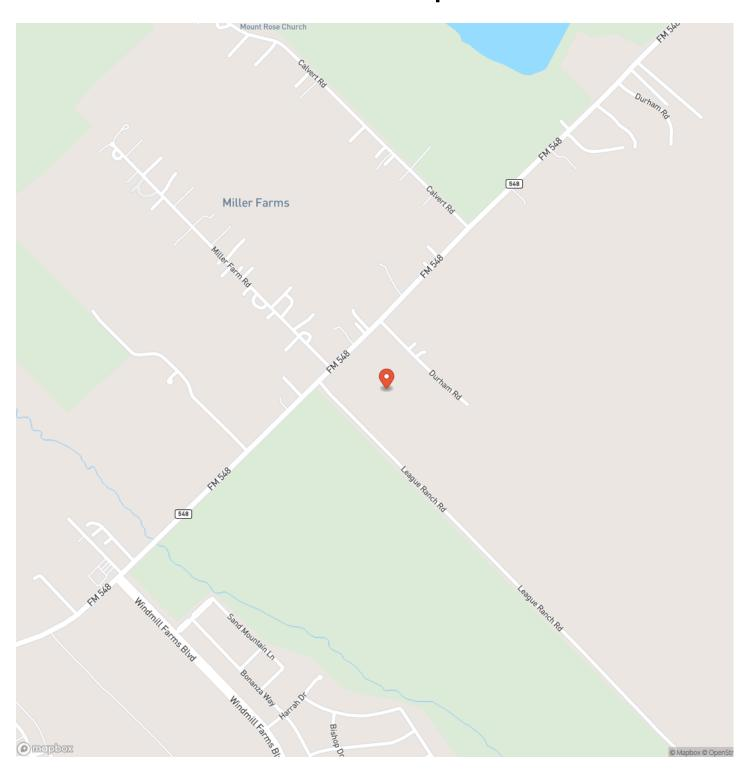






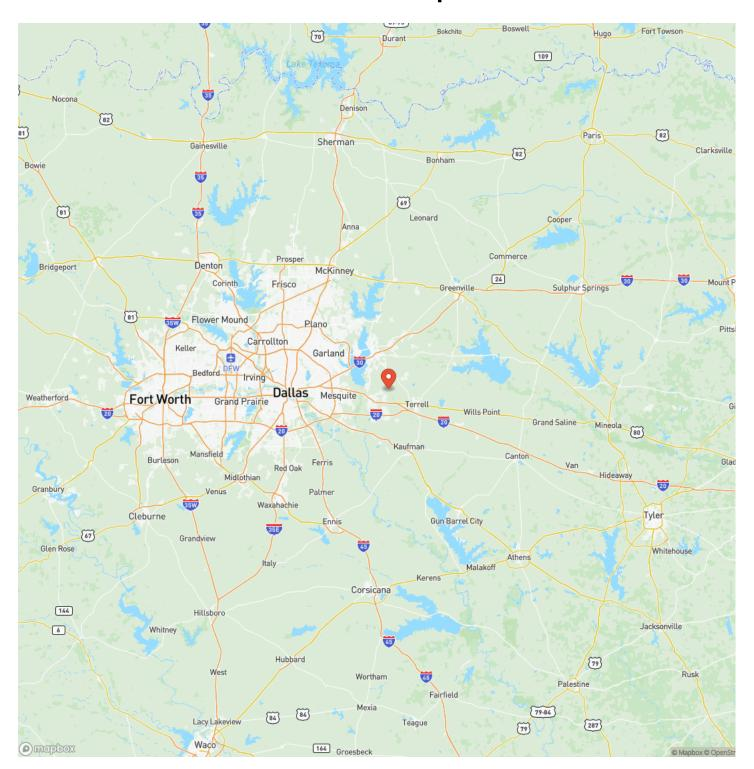


Locator Map






Locator Map





Satellite Map





(197 Acres) FM 548, Forney, TX Forney, TX / Kaufman County

LISTING REPRESENTATIVE For more information contact:



Representative

Jeff Higgs

Mobile

(940) 206-7540

Email

jhiggs@northtexasrealestate.com

Address

3311 I-35

City / State / Zip

<u>NOTES</u>			



<u>NOTES</u>	



DISCLAIMERS

Information in this brochure is provided solely for information purposes and does not constitute an offer to sell or advertise real estate outside the states in which broker or agent licensed. The information presented has been obtained from sources deemed to be reliable, but is not guaranteed or warranted by the agent, broker, or the sellers of these properties. This offering is subject to errors, omissions, prior sale, price change, correction or withdrawal from the market without notice. All references to age, square footage, income, expenses, acreage, carrying capacity, and land classification, etc. are approximate. Prospective buyers are chargeable with and expected to conduct their own independent investigation of the information and the property and to rely only on those results. Sellers reserve the right to accept or reject any and all offers without liability to any buyer or cooperating broker.

Maps are provided for illustration purposes only, the accuracy is not warranted. Parcels on interactive maps are not adjusted to match aerial backgrounds. This information is for reference purposes only and is not a legal document. Data maps contain errors. The seller and seller's agent are making known to all potential buyers that there may be variations between the location of the existing fence lines and the legal description of the deeded property. Seller and seller's agent make no warranties with regard to the location of the fence lines in relationship to the deeded property lines, nor does the Seller make any warranties or representations with regard to the specific acreage contained within the fenced property lines. Seller is selling the property in an "as is" condition, which includes the location of the fences as they exist. Boundaries shown on the accompanying maps are approximate, based on county parcel data. The maps are not to scale. The accuracy of the maps is not guaranteed. Prospective buyers are encouraged to verify fence lines, deeded property lines and acreages using a licensed surveyor at their own expense.



Newland Real Estate 3311 I 35 Denton, TX 76207 (940) 594-9882 www.northtexasrealestate.com

