Auburn 3.36-Acre Investment Property 161xx Lakeland Hills Wy Auburn, WA 98092

\$250,000 3.360± Acres King County





Auburn 3.36-Acre Investment Property Auburn, WA / King County

SUMMARY

Address 161xx Lakeland Hills Wy

City, State Zip Auburn, WA 98092

County King County

Type Undeveloped Land, Lot, Business Opportunity

Latitude / Longitude 47.260943 / -122.226607

Taxes (Annually) 1963

Acreage 3.360

Price \$250,000

Property Website

https://kwland.com/property/auburn-3-36-acre-investment-property-king-washington/58983/





PROPERTY DESCRIPTION

Auburn 3.36 acres located on the hill, close to the entrance to desirable Auburn Lakeland Hills! Highest and best appears to be one single family home. Talk to City as they may allow septic system for one home on septic. Roughed in existing driveway that is overgrown but you can walk into the property and it is the legal access. Not easy to divide but zoning allows 5 homes per acre. This parcel is zoned residential (R-1). It is slightly sloped/terraced. Sewer, water, power, phone, cable, gas, all available in the street, survey map. Access Point Lakeland Hills Way and off of 51st St SE--see map in listing. Park and walk in. Centrally located and easy to access Hwys 167 & 18 with local shopping close by.

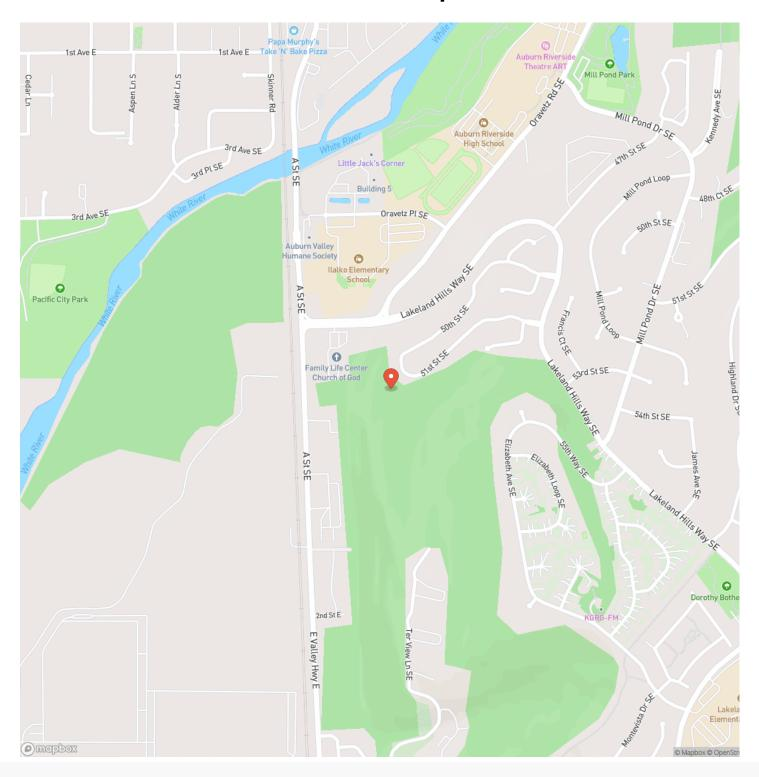


Auburn 3.36-Acre Investment Property Auburn, WA / King County

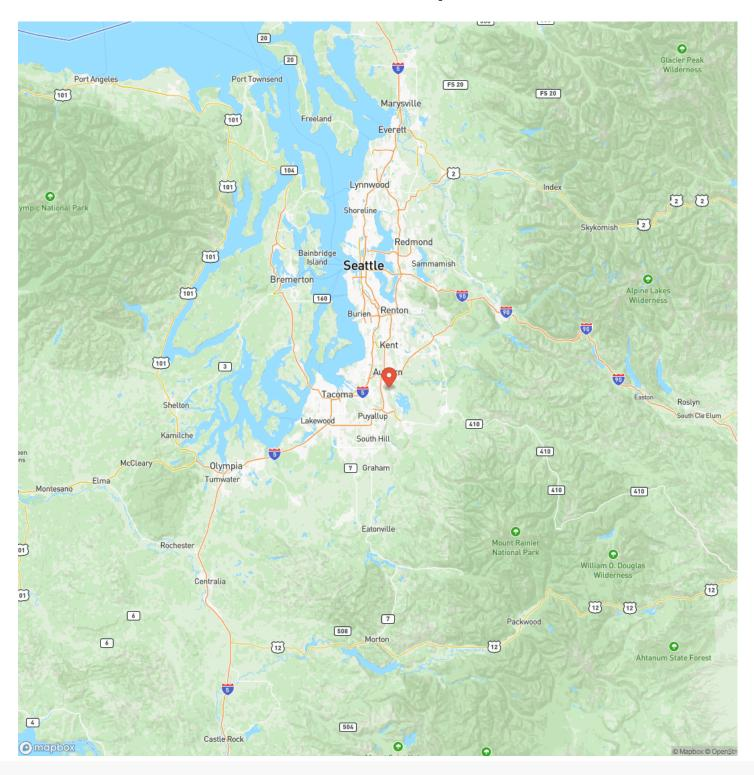




Locator Map




Locator Map



Satellite Map



LISTING REPRESENTATIVE For more information contact:



<u>NOTES</u>

Representative David Knight

David Kright

Mobile (253) 631-9545

Office (253) 220-8371

Email davidlandman@kw.com

Address 15215 SE 272nd Street

City / State / Zip Kent, WA 98042



<u>NOTES</u>			



DISCLAIMERS

Information in this brochure is provided solely for information purposes and does not constitute an offer to sell or advertise real estate outside the states in which broker or agent licensed. The information presented has been obtained from sources deemed to be reliable, but is not guaranteed or warranted by the agent, broker, or the sellers of these properties. This offering is subject to errors, omissions, prior sale, price change, correction or withdrawal from the market without notice. All references to age, square footage, income, expenses, acreage, carrying capacity, and land classification, etc. are approximate. Prospective buyers are chargeable with and expected to conduct their own independent investigation of the information and the property and to rely only on those results. Sellers reserve the right to accept or reject any and all offers without liability to any buyer or cooperating broker.

Maps are provided for illustration purposes only, the accuracy is not warranted. Parcels on interactive maps are not adjusted to match aerial backgrounds. This information is for reference purposes only and is not a legal document. Data maps contain errors. The seller and seller's agent are making known to all potential buyers that there may be variations between the location of the existing fence lines and the legal description of the deeded property. Seller and seller's agent make no warranties with regard to the location of the fence lines in relationship to the deeded property lines, nor does the Seller make any warranties or representations with regard to the specific acreage contained within the fenced property lines. Seller is selling the property in an "as is" condition, which includes the location of the fences as they exist. Boundaries shown on the accompanying maps are approximate, based on county parcel data. The maps are not to scale. The accuracy of the maps is not guaranteed. Prospective buyers are encouraged to verify fence lines, deeded property lines and acreages using a licensed surveyor at their own expense.



Keller Williams Mountains to Sound Realty 15215 SE 272nd Street Kent, WA 98042 (253) 220-8371

