Tacoma 0.49-Acre Investment Property 4516 Kennedy Rd NE Tacoma, WA 98422 \$449,000 0.490± Acres Pierce County



**KELLER**WILLIAMS

### Tacoma 0.49-Acre Investment Property Tacoma, WA / Pierce County

### **SUMMARY**

**Address** 4516 Kennedy Rd NE

**City, State Zip** Tacoma, WA 98422

**County** Pierce County

**Type** Residential Property, Business Opportunity

Latitude / Longitude 47.298171 / -122.431402

**Taxes (Annually)** 5411

**Dwelling Square Feet** 21344

**Acreage** 0.490

**Price** \$449,000

#### Property Website

https://kwland.com/property/tacoma-0-49-acre-investment-property-pierce-washington/46009/





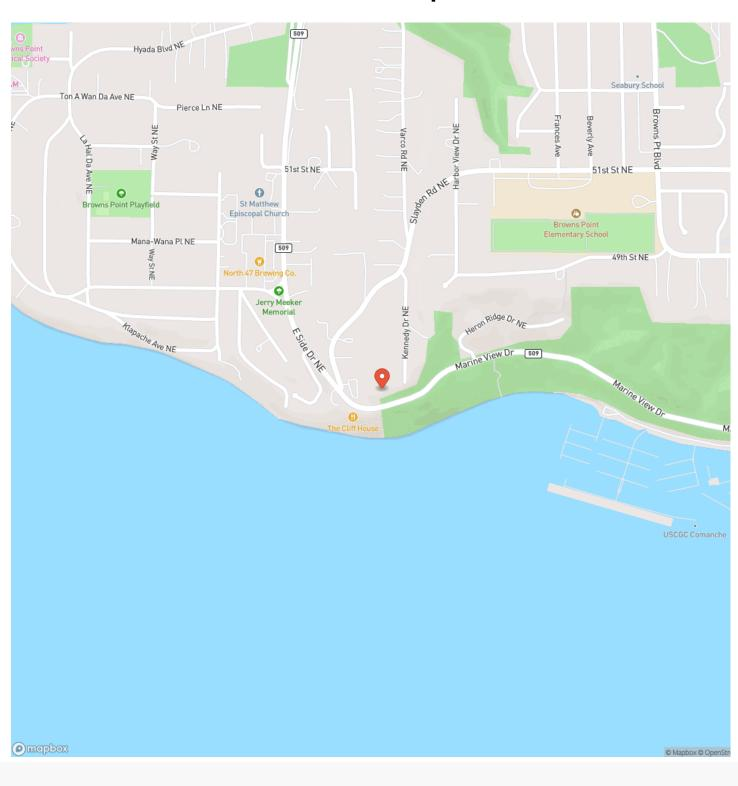




### **PROPERTY DESCRIPTION**

Northeast Tacoma/Browns Point--custom home view property. Tract 3 is 0.49 acre with spectacular 180--unobstructed panoramic views of Mt Rainier, Puget Sound, City of Tacoma, and sunsets! Your dream estate awaits! Stunning--one of the last buildable lots in Browns Point with endless opportunity! Ideal estate setting for three separate custom buildable lots on a dead-end private road, close to schools, overlooking the iconic Cliff House Restaurant, and Tyee Marina. Recorded easement from Kennedy Rd NE for access. Note City of Tacoma 25' height restriction. All utilities on the property are available: sewer, water, power, phone, cable. Buyers to verify for their own satisfaction.

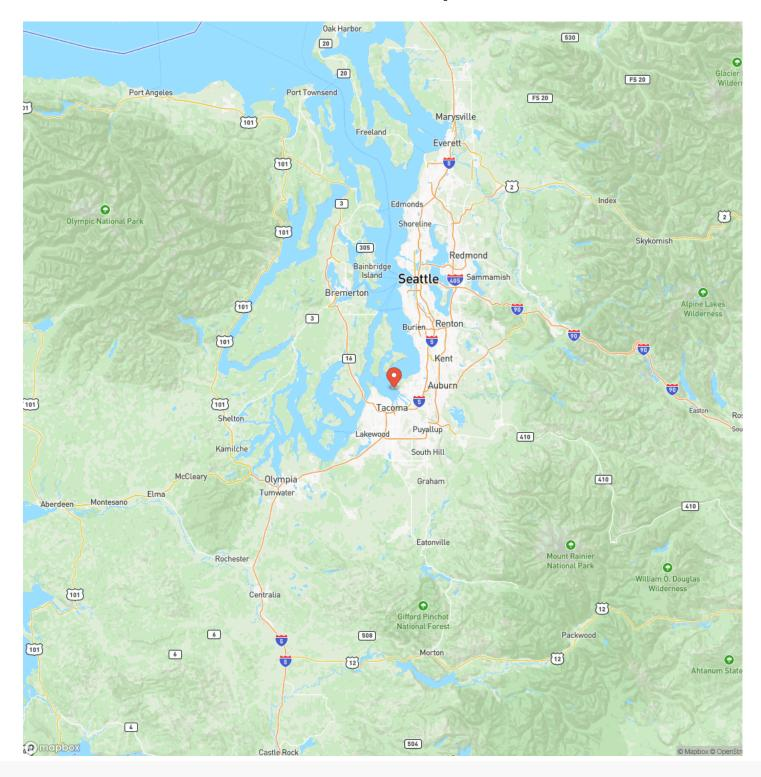




# **Locator Map**


**KELLER**WILLIAMS

# **Locator Map**





# Satellite Map





#### LISTING REPRESENTATIVE For more information contact:



<u>NOTES</u>

**Representative** David Knight

Mobile

(253) 631-9545 **Office** 

(253) 220-8371

Email davidlandman@kw.com

Address 15215 SE 272nd Street

**City / State / Zip** Kent, WA 98042



<u>NOTES</u>		



## **DISCLAIMERS**

Information in this brochure is provided solely for information purposes and does not constitute an offer to sell or advertise real estate outside the states in which broker or agent licensed. The information presented has been obtained from sources deemed to be reliable, but is not guaranteed or warranted by the agent, broker, or the sellers of these properties. This offering is subject to errors, omissions, prior sale, price change, correction or withdrawal from the market without notice. All references to age, square footage, income, expenses, acreage, carrying capacity, and land classification, etc. are approximate. Prospective buyers are chargeable with and expected to conduct their own independent investigation of the information and the property and to rely only on those results. Sellers reserve the right to accept or reject any and all offers without liability to any buyer or cooperating broker.

Maps are provided for illustration purposes only, the accuracy is not warranted. Parcels on interactive maps are not adjusted to match aerial backgrounds. This information is for reference purposes only and is not a legal document. Data maps contain errors. The seller and seller's agent are making known to all potential buyers that there may be variations between the location of the existing fence lines and the legal description of the deeded property. Seller and seller's agent make no warranties with regard to the location of the fence lines in relationship to the deeded property lines, nor does the Seller make any warranties or representations with regard to the specific acreage contained within the fenced property lines. Seller is selling the property in an "as is" condition, which includes the location of the fences as they exist. Boundaries shown on the accompanying maps are approximate, based on county parcel data. The maps are not to scale. The accuracy of the maps is not guaranteed. Prospective buyers are encouraged to verify fence lines, deeded property lines and acreages using a licensed surveyor at their own expense.



Keller Williams Mountains to Sound Realty 15215 SE 272nd Street Kent, WA 98042 (253) 220-8371

