15 Acres on Bold Springs Rd Bold Springs Rd McEwen, TN 37101 **\$225,000** 15.020± Acres Humphreys County





**MORE INFO ONLINE:** 

www.mcewengroup.com

## 15 Acres on Bold Springs Rd McEwen, TN / Humphreys County

#### **SUMMARY**

Address Bold Springs Rd

**City, State Zip** McEwen, TN 37101

**County** Humphreys County

#### Туре

Farms, Ranches, Recreational Land, Undeveloped Land, Riverfront, Horse Property

Latitude / Longitude 36.080462 / -87.641373

**Taxes (Annually)** 58

**Dwelling Square Feet** 0

Acreage 15.020

**Price** \$225,000

#### **Property Website**

https://mcewengroup.com/property/15-acres-on-bold-springs-rdhumphreys-tennessee/66349/





**MORE INFO ONLINE:** 

www.mcewengroup.com

## **PROPERTY DESCRIPTION**

Gorgeous 15 acre tract ready for your dream house! This piece is perfect for a private homestead with plenty of room for your toys and animals! Stunning building site on top of the hill or build closer to the road. City water and a stream on the property. This piece really is a must see!



FARMS | RECREATIONAL PROPERTIES | ESTATES

3

**MORE INFO ONLINE:** 

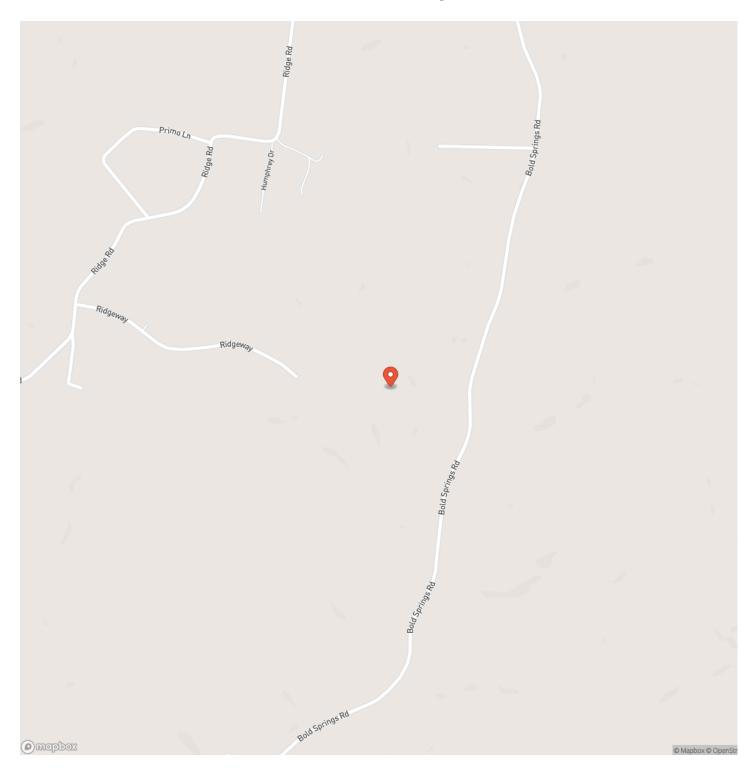




**MORE INFO ONLINE:** 

www.mcewengroup.com

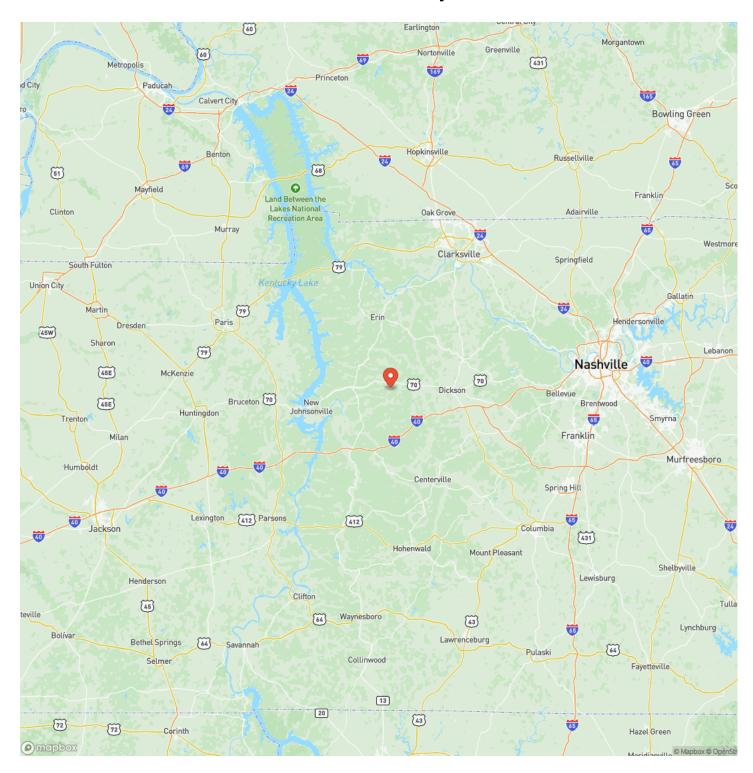
# **Locator Map**



# MCEWEN GROUP

FARMS | RECREATIONAL PROPERTIES | ESTATES

# **MORE INFO ONLINE:**



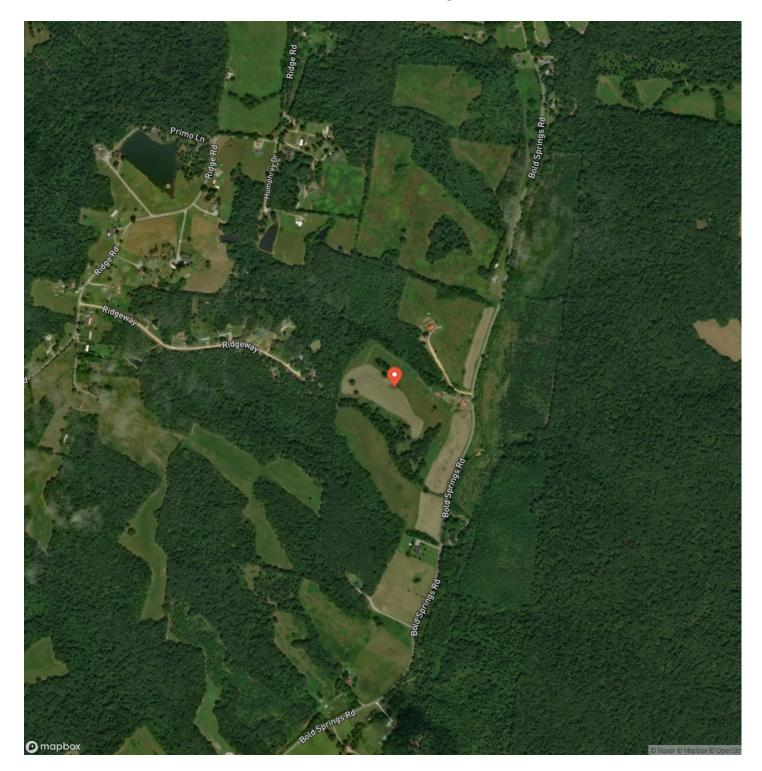
# **Locator Map**

MCEWEN GROUP

**MORE INFO ONLINE:** 

www.mcewengroup.com

# Satellite Map



7





www.mcewengroup.com

#### LISTING REPRESENTATIVE For more information contact:



**Representative** Nora Chalifoux

Mobile

(615) 707-1061

Email nora@mcewengroup.com

Address

City / State / Zip

## <u>NOTES</u>



FARMS | RECREATIONAL PROPERTIES | ESTATES

# **MORE INFO ONLINE:**

<b>NOTES</b>	




FARMS | RECREATIONAL PROPERTIES | ESTATES

**MORE INFO ONLINE:** 

## **DISCLAIMERS**

Information in this brochure is provided solely for information purposes and does not constitute an offer to sell or advertise real estate outside the states in which broker or agent licensed. The information presented has been obtained from sources deemed to be reliable, but is not guaranteed or warranted by the agent, broker, or the sellers of these properties. This offering is subject to errors, omissions, prior sale, price change, correction or withdrawal from the market without notice. All references to age, square footage, income, expenses, acreage, carrying capacity, and land classification, etc. are approximate. Prospective buyers are chargeable with and expected to conduct their own independent investigation of the information and the property and to rely only on those results. Sellers reserve the right to accept or reject any and all offers without liability to any buyer or cooperating broker.

Maps are provided for illustration purposes only, the accuracy is not warranted. Parcels on interactive maps are not adjusted to match aerial backgrounds. This information is for reference purposes only and is not a legal document. Data maps contain errors. The seller and seller's agent are making known to all potential buyers that there may be variations between the location of the existing fence lines and the legal description of the deeded property. Seller and seller's agent make no warranties with regard to the location of the fence lines in relationship to the deeded property lines, nor does the Seller make any warranties or representations with regard to the specific acreage contained within the fenced property lines. Seller is selling the property in an "as is" condition, which includes the location of the fences as they exist. Boundaries shown on the accompanying maps are approximate, based on county parcel data. The maps are not to scale. The accuracy of the maps is not guaranteed. Prospective buyers are encouraged to verify fence lines, deeded property lines and acreages using a licensed surveyor at their own expense.



**MORE INFO ONLINE:** 

www.mcewengroup.com

McEwen Group, LLC 17A Public Sq Columbia, TN 38401 (931) 381-1808 www.mcewengroup.com



**MORE INFO ONLINE:** 

www.mcewengroup.com