
320 Acres Wheeler County TX TBD I-40 Shamrock, TX 79079 **\$576,000** 320± Acres Wheeler County





MORE INFO ONLINE:

320 Acres Wheeler County TX Shamrock, TX / Wheeler County

SUMMARY

Address TBD I-40

City, State Zip Shamrock, TX 79079

County Wheeler County

Туре

Hunting Land, Ranches, Recreational Land, Undeveloped Land, Farms

Latitude / Longitude 35.229049 / -100.142941

Acreage 320

Price \$576,000

Property Website

https://moreoftexas.com/detail/320-acres-wheeler-county-tx-wheeler-texas/41830/





MORE INFO ONLINE:

PROPERTY DESCRIPTION

For more information regarding this listing please contact Keaton Livingston at <u>469-734-3112</u> at the Headquarters office or call <u>833-466-</u> <u>7389</u> and dial 700

This ranch is well managed whitetail paradise located just North East of Shamrock Texas. This is an excellent opportunity to own a premier cattle and hunting ranch in the panhandle of Texas. This ranch has been a part of an established and successful hunting outfit that has been in operation for 35 years and has provided exceptional hunting opportunities. The grass has been well managed and the ranch is set up to run cattle or continue hunting whitetail deer, turkey, hogs and quail. The owner put emphasis on maximizing the deer and quail populations on the property to enhance the wildlife. There are 3 different established food plots that are planted each year with whitetails in mind. This property is rich in character, full of wildlife and and has been strictly managed for hunting and grazing. There is additional acerage avaliable.

LOCATION:

- Located in Wheeler County
- 95 miles from Amarillo
- -166 miles from Oklahoma City
- 193 miles from Lubbock
- 305 miles from Dallas

WILDLIFE:

- Trophy whitetail deer and turkey hunting.
- This property has been owned by a hunting outfitter that has been managing deer and turkey populations for the past 33 years. He has

implemented a strict management plan that has produced great whitetails over the years.

- Quail can be found throughout the property
- Hogs, Coyotes, bobcats

WATER:

- 1 water trough in place. A water well will need to be drilled.

CLIMATE:

- 38 inches of rain per year

- 257 Sunny days per year



MORE INFO ONLINE:

MINERALS:

- No minerals convey with property

VEGETATION:

- Mix of hardwood, mesquites and native grasses

TERRAIN:

- 30ft of elevation change

SOILS:

- Mixtures of sandy loam can be found on the property

IMPROVEMENTS:

- Cross fenced
- Improved grasses for grazing or cutting hay.
- -Established food plots

CURRENT USE:

- Fully operational hunting outfitter for 33 years
- Cattle ranch

POTENTIAL USE:

- Cattle ranch
- Hunting paradise
- Full time residence
- Weekend getaway

FENCING:

- Good to fair condition



MORE INFO ONLINE:

ACCESS:

- Access off I-40 service road

SHOWINGS:

Buyers agent must be identified on first contact and must be present at initial showing of the property listing to the prospective buyer in order to participate in real estate commission. If this condition is not met, fee participation will be at sole discretion of the listing agent.

For more information on the property

Keaton Livingston: 469-734-3112

Disclaimer: Buyers are responsible for verifying all information and to conduct their own due diligence to their satisfaction regarding the information contained herein. No representation is made as to the accuracy of the information, including the possible value of this Real Property, type of use, zoning, amenities or rights (including without limitation, oil, gas, other minerals and/or water rights) that may or may not be available. Buyers are encouraged to consult with their tax, financial and/or legal advisors before making a final determination regarding the purchase of Real Property, and further recommends that an information, which is of special interest or importance to Buyers, should be obtained through Buyers own independent verification.



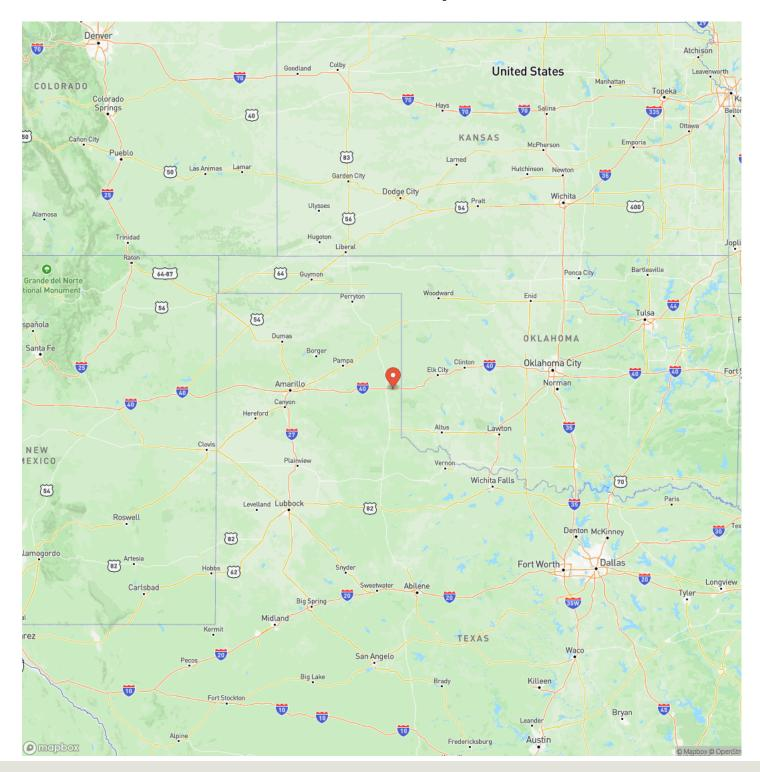
MORE INFO ONLINE:

320 Acres Wheeler County TX Shamrock, TX / Wheeler County





MORE INFO ONLINE:



Locator Map





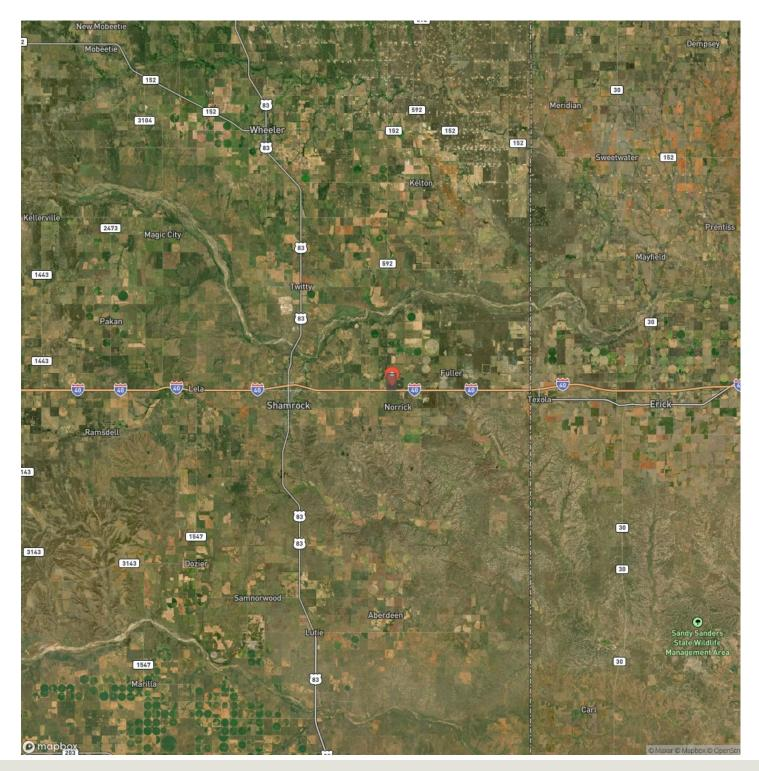
Woodward Mooreland Follett 412 283 412 Perryton 15 15 15 15 Shattuck Gruver Spearman 60 Vici Seiling 60 83 Higgins 60 183 3 1453 60 70 Canadian Leedey 283 47 136 70 Thoma 83 Miami Borger Reydon Fritch Butler 60 Cheyenne Skellyto 592 Pampa Clinton-Weath 283 Mobeetie 40 Wheeler White Deer Elk City Panhandle New Cordell Sayre 40 183 McLean_ 40 40 Erick 40 Shamrock 40 287 83 6 287 Hobart 283 Granite Clarendon 203 183 83 207 Mangum Hedley 70 83 Memphis Wichita Hollis 256 National W 62 Snyder 62 62 Altus 62.83 183 283 Tipton 86 Silverton 86 Childress Turkey Frederick Quitaque Quanah 70 97 Vernon 62.83 70 Electra © Mapbox © OpenSt 70 70 mapbox Paducah Matador -





MORE INFO ONLINE:

Satellite Map





MORE INFO ONLINE:

LISTING REPRESENTATIVE For more information contact:



<u>NOTES</u>

Representative

Keaton Livingston

Mobile (469) 734-3112

Office (469) 734-3112

Email klivingston@mossyoakproperties.com

Address 4000 W University Dr

City / State / Zip Denton, TX 76207



MORE INFO ONLINE:

NOTES	



MORE INFO ONLINE:

DISCLAIMERS

Information in this brochure is provided solely for information purposes and does not constitute an offer to sell or advertise real estate outside the states in which broker or agent licensed. The information presented has been obtained from sources deemed to be reliable, but is not guaranteed or warranted by the agent, broker, or the sellers of these properties. This offering is subject to errors, omissions, prior sale, price change, correction or withdrawal from the market without notice. All references to age, square footage, income, expenses, acreage, carrying capacity, and land classification, etc. are approximate. Prospective buyers are chargeable with and expected to conduct their own independent investigation of the information and the property and to rely only on those results. Sellers reserve the right to accept or reject any and all offers without liability to any buyer or cooperating broker.

Maps are provided for illustration purposes only, the accuracy is not warranted. Parcels on interactive maps are not adjusted to match aerial backgrounds. This information is for reference purposes only and is not a legal document. Data maps contain errors. The seller and seller's agent are making known to all potential buyers that there may be variations between the location of the existing fence lines and the legal description of the deeded property. Seller and seller's agent make no warranties with regard to the location of the fence lines in relationship to the deeded property lines, nor does the Seller make any warranties or representations with regard to the specific acreage contained within the fenced property lines. Seller is selling the property in an "as is" condition, which includes the location of the fences as they exist. Boundaries shown on the accompanying maps are approximate, based on county parcel data. The maps are not to scale. The accuracy of the maps is not guaranteed. Prospective buyers are encouraged to verify fence lines, deeded property lines and acreages using a licensed surveyor at their own expense.



MORE INFO ONLINE:

Mossy Oak Properties of Texas 4000 W University Dr Denton, TX 76207 (833) 466-7389 MoreofTexas.com



MORE INFO ONLINE: