Alder Creek 160 Deeded easement access via Lillie Ln. Pleasant Grove, AR 72567

\$249,600 160± Acres Stone County









Alder Creek 160 Pleasant Grove, AR / Stone County

SUMMARY

Address

Deeded easement access via Lillie Ln.

City, State Zip

Pleasant Grove, AR 72567

County

Stone County

Туре

Hunting Land, Recreational Land, Timberland

Latitude / Longitude

35.823339 / -91.887485

Taxes (Annually)

165

Acreage

160

Price

\$249,600

Property Website

https://habitatlandcompany.com/property/alder-creek-160-stone-arkansas/30635









Alder Creek 160 Pleasant Grove, AR / Stone County

PROPERTY DESCRIPTION

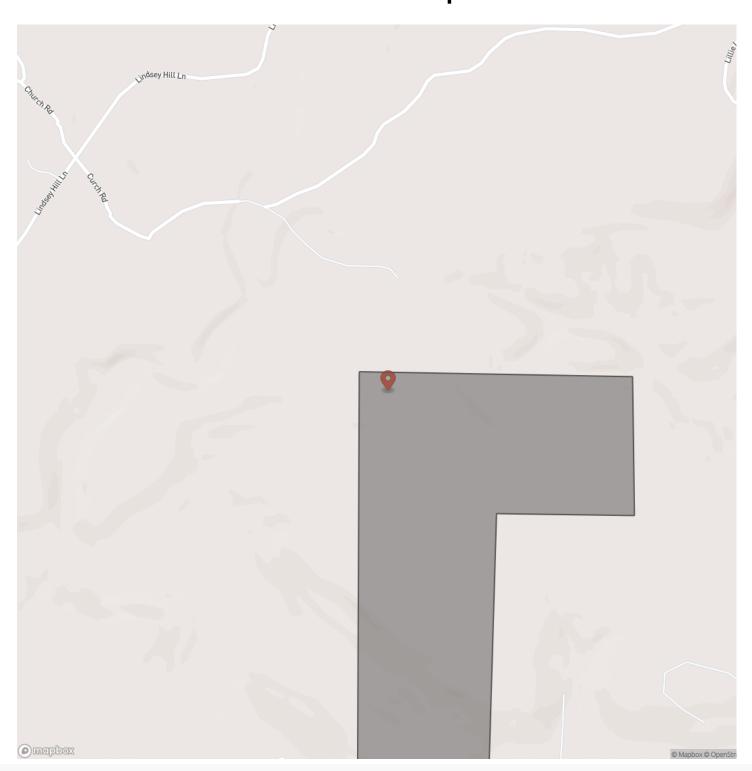
Price improvement! The Alder Creek timber tract is a recreational property in Stone County, AR near the White River. Its' 160+/- acres are protected by a gated deeded easement. The easement is a nice rural trail with views and scenery that prepare you for the sanctuary feel the property. Being on the fringe of the Ozarks, this property does have some roll but not enough to keep you from accessing all the property. The highest elevations are blanketed with Pines that were planted nearly 20 years ago. They are growing well and the density providing a lot of cover for the deer. The slopes and Alder Creek bottom have a strong population of mature oaks producing mast for the turkey and whitetail. When you enter the property on the northwest there is a really good spot with a view of the White River valley for a off grid cabin, camper or tent that would be very minimal disturbance to the wildlife. A convenient concrete launch into the river is just a mile or so before the turn off into the property, giving you access to some beautiful trout water. This Alder Creek tract is extremely priva connects with a vast amount of timbered hills and is positioned perfectly to be a hub for enjoying the outdoors.





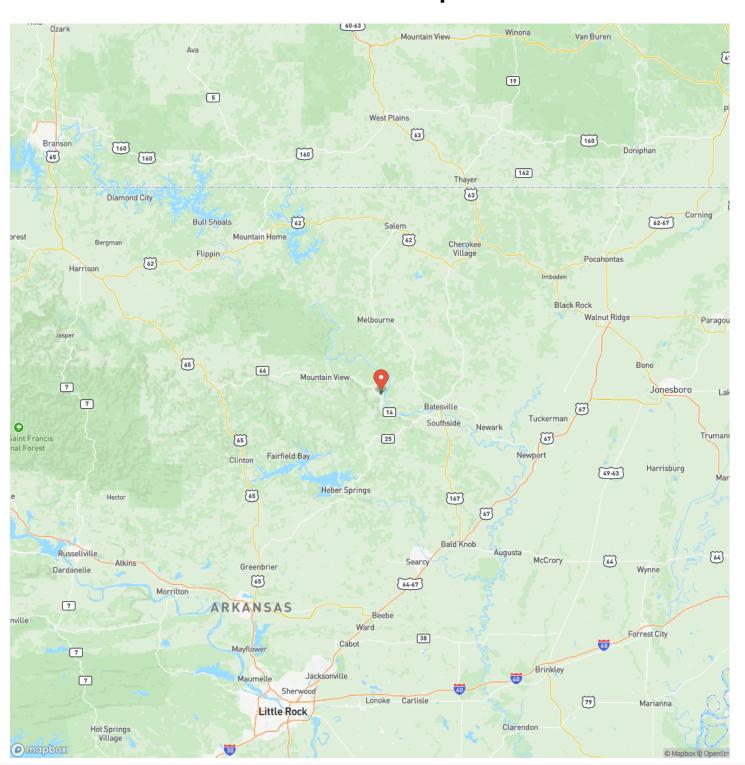


Locator Map





Locator Map






Satellite Map





Alder Creek 160 Pleasant Grove, AR / Stone County

LISTING REPRESENTATIVE For more information contact:



Representative

Will Hardin

Mobile

(870) 512-9298

Email

will@habitatlandcompany.com

Address

City / State / Zip

Bald Knob, AR 72010

| NOTES | | |
|-------|--|--|
| | | |
| | | |
| | | |
| | | |
| | | |
| | | |
| | | |
| | | |
| | | |
| | | |
| | | |
| | | |
| | | |
| | | |
| | | |



| <u>NOTES</u> | |
|--------------|--|
| | |
| | |
| | |
| | |
| | |
| | |
| | |
| | |
| | |
| | |
| | |
| | |
| | |
| | |
| | |
| | |
| | |
| | |
| | |
| | |
| | |
| | |
| | |
| | |
| | |
| | |
| | |
| | |
| | |
| | |
| | |
| | |
| | |
| | |
| | |
| | |



DISCLAIMERS

Information in this brochure is provided solely for information purposes and does not constitute an offer to sell or advertise real estate outside the states in which broker or agent licensed. The information presented has been obtained from sources deemed to be reliable, is not guaranteed or warranted by the agent, broker, or the sellers of these properties. This offering is subject to errors, omissions, prior sale, price change, correction or withdrawal from the market without notice. All references to age, square footage, income, expenses, acreage, carrying capacity, and land classification, etc. are approximate. Prospective buyers are chargeable with and expected to conduct their own independent investigation of the information and the property and to rely only on those results. Sellers reserve the right to acc or reject any and all offers without liability to any buyer or cooperating broker.

Maps are provided for illustration purposes only, the accuracy is not warranted. Parcels on interactive maps are not adjusted to match at backgrounds. This information is for reference purposes only and is not a legal document. Data maps contain errors. The seller and selle agent are making known to all potential buyers that there may be variations between the location of the existing fence lines and the lega description of the deeded property. Seller and seller's agent make no warranties with regard to the location of the fence lines in relations to the deeded property lines, nor does the Seller make any warranties or representations with regard to the specific acreage contained within the fenced property lines. Seller is selling the property in an "as is" condition, which includes the location of the fences as they exis Boundaries shown on the accompanying maps are approximate, based on county parcel data. The maps are not to scale. The accuracy o the maps is not guaranteed. Prospective buyers are encouraged to verify fence lines, deeded property lines and acreages using a license surveyor at their own expense.



Habitat Land Company 418 E. Booth Rd Searcy, AR 72143 (870) 830-5263 https://www.habitatlandcompany.com/

