
Historic Penn Bay on the Cache River 000 Penn Bay Road Augusta, AR 72081

\$2,500,000 162.540 +/- acres Woodruff County









SUMMARY

Address

000 Penn Bay Road

City, State Zip

Augusta, AR 72081

County

Woodruff County

Type

Hunting Land, Recreational Land, Riverfront, Undeveloped Land, Timberland, Commercial

Latitude / Longitude

35.2062639 / -91.2765778

Acreage

162.540

Price

\$2,500,000

Property Website

https://habitatlandcompany.com/property/historic-penn-bay-on-the-cache-river-woodruff-arkansas/24364









PROPERTY DESCRIPTION

The Historic Penn Bay on the Cache River is a one of a kind property with 3 lodges on the banks of the Cache River. The opportunity to own a property like Penn Bay does not come along often. Penn Bay has exclusive access to thousands of acres of public ground with the closest public boat launch located 3 river miles to the north. Penn Bay borders Black Swamp WMA on the southern border, and the Cache NWR on the north, east, and west borders.

The diversity of duck hunting includes flooded green timber hunting, slough hunting, and wide open big spread hunting on the Cache River channel. In addition, this property provides year round recreational opportunities with outstanding trophy deer hunting, small game hunting, and crappie and flathead catfish fishing.

The amenities include 3 cabins, a new boat and equipment storage shed, 4 permanent duck blinds, and a large dock that extends out into Penn Bay. Just leave your boat hooked up to the dock, and head to your blind just a few minutes before legal shooting light.

The main clubhouse is 1,712 sq. ft. It includes a large kitchen, entertainment area with a fireplace, two bunk bed rooms with 8 beds, a laundry room, and a bathroom. The main clubhouse also has a large screened in porch, and a deck that extends into Penn Bay. Boats are tied up on the dock for easy access when you are ready to go to the woods.

There's also a newer 1,700 sq. ft. two-bedroom cabin. This cabin has two bedrooms, a loft with two beds, full kitchen, and one bathroom. This cabin also has a porch that overlooks Penn Bay.

The third lodge has 600 sq. ft., 4 bedrooms, and one full bathroom.

All of these living areas are fully furnished and turn key.



MORE INFO ONLINE:

Page 3







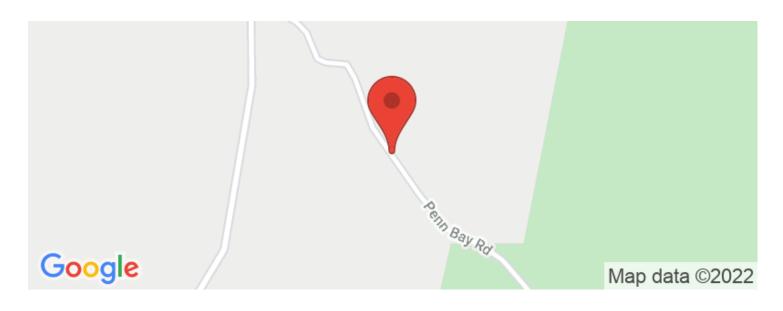








Locator Maps







Aerial Maps








LISTING REPRESENTATIVE

For more information contact:



Representative

Luke Cullins

Mobile

(501) 593-8009

Email

luke@habitatlandcompany.com

Address

270 Riverview Road

City / State / Zip

Searcy, AR 72143

<u>NOTES</u>		



<u>NOTES</u>		



DISCLAIMERS

Information in this brochure is provided solely for information purposes and does not constitute an offer to sell or advertise real estate outside the states in which broker or agent licensed. The information presented has been obtained from sources deemed to be reliable, but is not guaranteed or warranted by the agent, broker, or the sellers of these properties. This offering is subject to errors, omissions, prior sale, price change, correction or withdrawal from the market without notice. All references to age, square footage, income, expenses, acreage, carrying capacity, and land classification, etc. are approximate. Prospective buyers are chargeable with and expected to conduct their own independent investigation of the information and the property and to rely only on those results. Sellers reserve the right to accept or reject any and all offers without liability to any buyer or cooperating broker.

Maps are provided for illustration purposes only, the accuracy is not warranted. Parcels on interactive maps are not adjusted to match aerial backgrounds. This information is for reference purposes only and is not a legal document. Data maps contain errors. The seller and seller's agent are making known to all potential buyers that there may be variations between the location of the existing fence lines and the legal description of the deeded property. Seller and seller's agent make no warranties with regard to the location of the fence lines in relationship to the deeded property lines, nor does the Seller make any warranties or representations with regard to the specific acreage contained within the fenced property lines. Seller is selling the property in an "as is" condition, which includes the location of the fences as they exist. Boundaries shown on the accompanying maps are approximate, based on county parcel data. The maps are not to scale. The accuracy of the maps is not guaranteed. Prospective buyers are encouraged to verify fence lines, deeded property lines and acreages using a licensed surveyor at their own expense.



MORE INFO ONLINE:

Page 9

Habitat Land Company 403 Llama Drive Searcy, AR 72143 (870) 830-5263 https://www.habitatlandcompany.com/

