4.57 Acres Sunman, IN County Road 800 North Sunman, IN 47031 **\$85,000** 4.570± Acres Ripley County





MORE INFO ONLINE:

https://indianalandandlifestyle.com/

1

SUMMARY

Address County Road 800 North

City, State Zip Sunman, IN 47031

County Ripley County

Type Hunting Land, Recreational Land, Lot

Latitude / Longitude 39.191938 / -85.155198

Taxes (Annually) 267

Acreage

4.570

Price \$85,000

Property Website

https://indianalandandlifestyle.com/property/4-57-acres-sunmanin-ripley-indiana/40937/

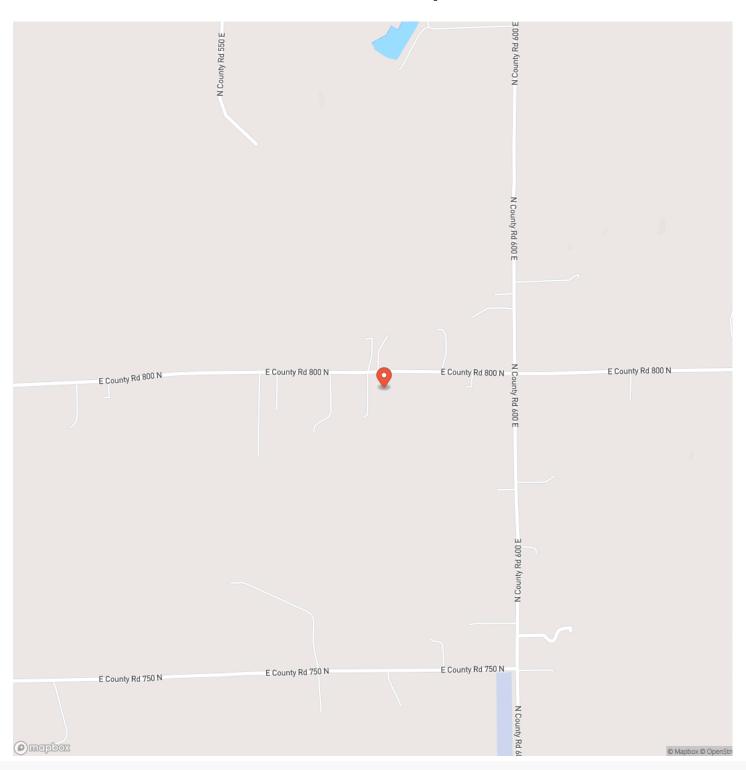


PROPERTY DESCRIPTION

Discover the allure of Sunman, Indiana with this exceptional 4.57-acre wooded building lot. Surrounded by nature's beauty, this prime real estate offers endless possibilities for creating your dream home in a serene and picturesque setting. Embrace the tranquility and seize this rare opportunity today. For more information, contact Land Specialist, Dylan Badinghaus, at <u>513.508.6490</u>.

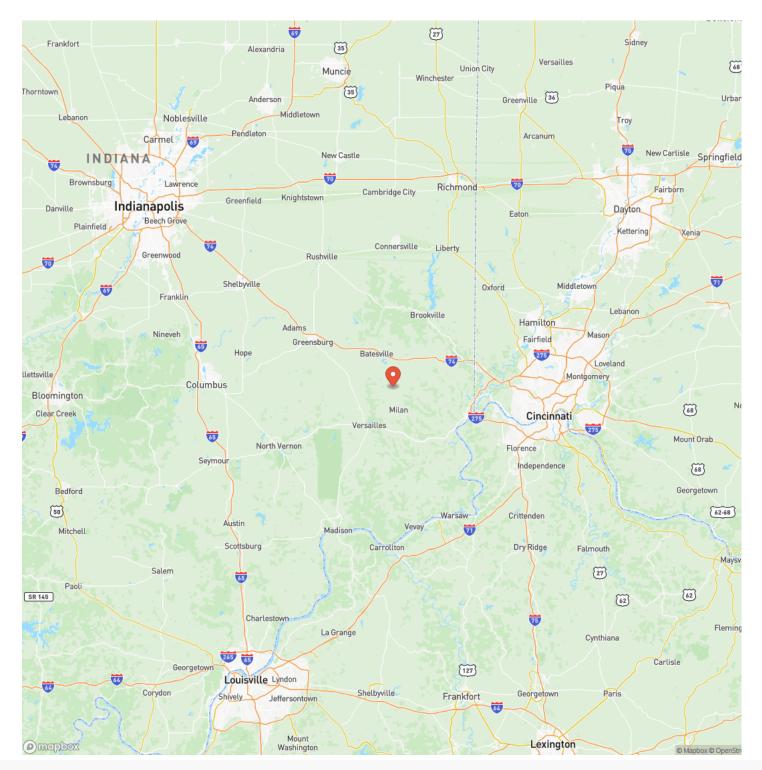


Locator Map



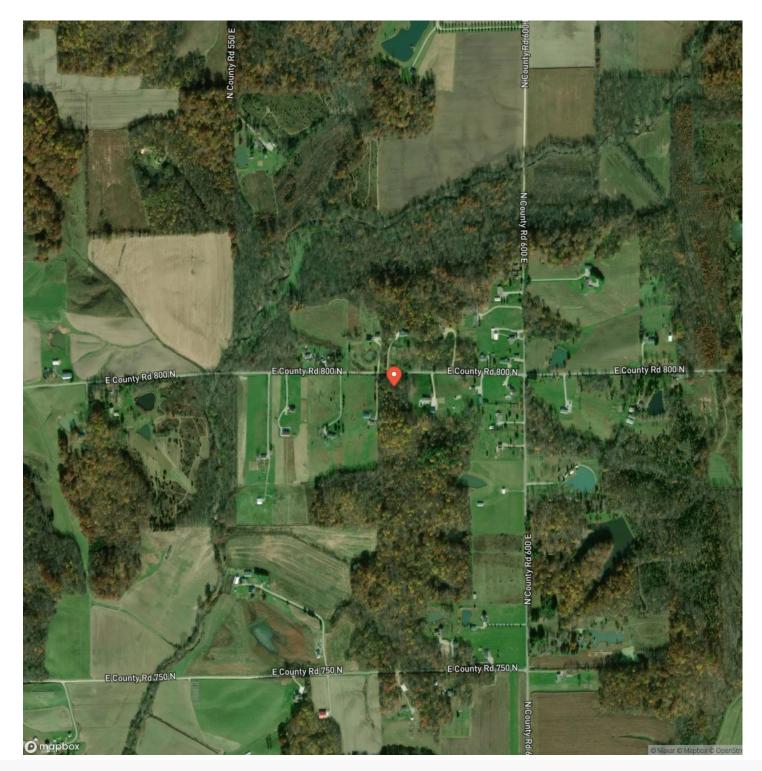


Locator Map





Satellite Map





MORE INFO ONLINE:

https://indianalandandlifestyle.com/

LISTING REPRESENTATIVE For more information contact:



<u>NOTES</u>

Representative

Dylan Badinghaus

Mobile (513) 508-6490

Office (765) 505-4155

Email dbadinghaus@mossyoakproperties.com

Address 921 North US 41

City / State / Zip Rockville, IN 47842



MORE INFO ONLINE:

https://indianalandandlifestyle.com/

NOTES	



DISCLAIMERS

Information in this brochure is provided solely for information purposes and does not constitute an offer to sell or advertise real estate outside the states in which broker or agent licensed. The information presented has been obtained from sources deemed to be reliable, but is not guaranteed or warranted by the agent, broker, or the sellers of these properties. This offering is subject to errors, omissions, prior sale, price change, correction or withdrawal from the market without notice. All references to age, square footage, income, expenses, acreage, carrying capacity, and land classification, etc. are approximate. Prospective buyers are chargeable with and expected to conduct their own independent investigation of the information and the property and to rely only on those results. Sellers reserve the right to accept or reject any and all offers without liability to any buyer or cooperating broker.

Maps are provided for illustration purposes only, the accuracy is not warranted. Parcels on interactive maps are not adjusted to match aerial backgrounds. This information is for reference purposes only and is not a legal document. Data maps contain errors. The seller and seller's agent are making known to all potential buyers that there may be variations between the location of the existing fence lines and the legal description of the deeded property. Seller and seller's agent make no warranties with regard to the location of the fence lines in relationship to the deeded property lines, nor does the Seller make any warranties or representations with regard to the specific acreage contained within the fenced property lines. Seller is selling the property in an "as is" condition, which includes the location of the fences as they exist. Boundaries shown on the accompanying maps are approximate, based on county parcel data. The maps are not to scale. The accuracy of the maps is not guaranteed. Prospective buyers are encouraged to verify fence lines, deeded property lines and acreages using a licensed surveyor at their own expense.



Mossy Oak Properties Indiana Land and Lifestyle PO Box 10 Clinton, IN 47842 (765) 505-4155 https://indianalandandlifestyle.com/



MORE INFO ONLINE:

https://indianalandandlifestyle.com/