Maddox Bay Lot with Metal Boat Dock 201 Lower Maddox Bay Road Holly Grove, AR 72069

\$75,000 0.780± Acres Monroe County









Maddox Bay Lot with Metal Boat Dock Holly Grove, AR / Monroe County

SUMMARY

Address

201 Lower Maddox Bay Road

City, State Zip

Holly Grove, AR 72069

County

Monroe County

Type

Lakefront, Residential Property

Latitude / Longitude

34.4904 / -91.181148

Acreage

0.780

Price

\$75,000

Property Website

https://arkansaslandforsale.com/property/maddox-bay-lot-with-metal-boat-dock-monroe-arkansas/47809/










Maddox Bay Lot with Metal Boat Dock Holly Grove, AR / Monroe County

PROPERTY DESCRIPTION

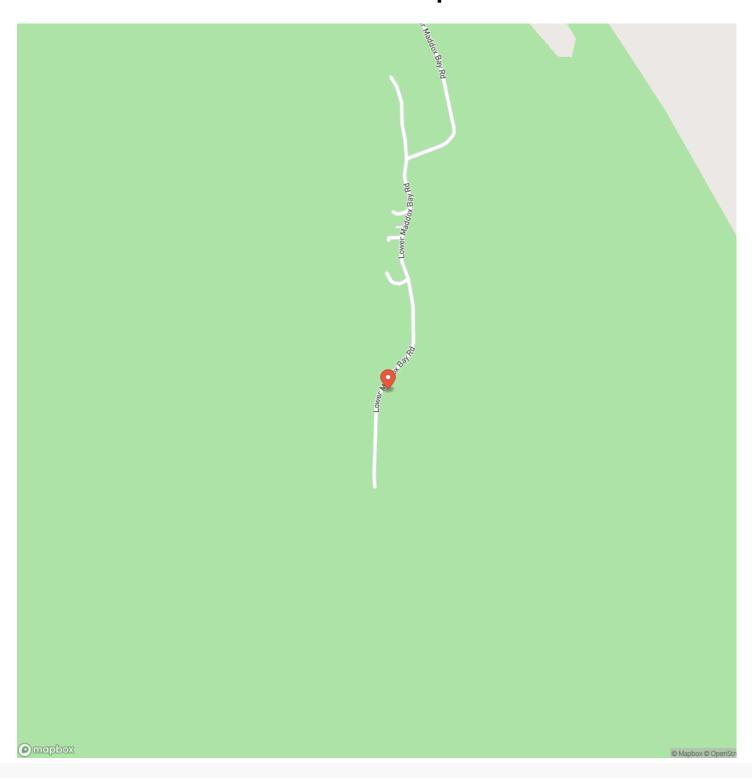
Rare opportunity to find a buildable lot on Maddox Bay! This property consists of .78 acres on Lower Maddox Bay Road. The lot features gravel parking with water and electric access. This property includes White River Refuge frontage to the east and Maddox Bay frontage to the west. The property has a 2 stall metal boat dock in place with large rock along the bank. This lot is ready for building a cabin; or you can park a camper and start hunting! The White River refuge and Maddox Bay are known for flooded green timber duck hunting, monster whitetail deer and endless fishing opportunities.





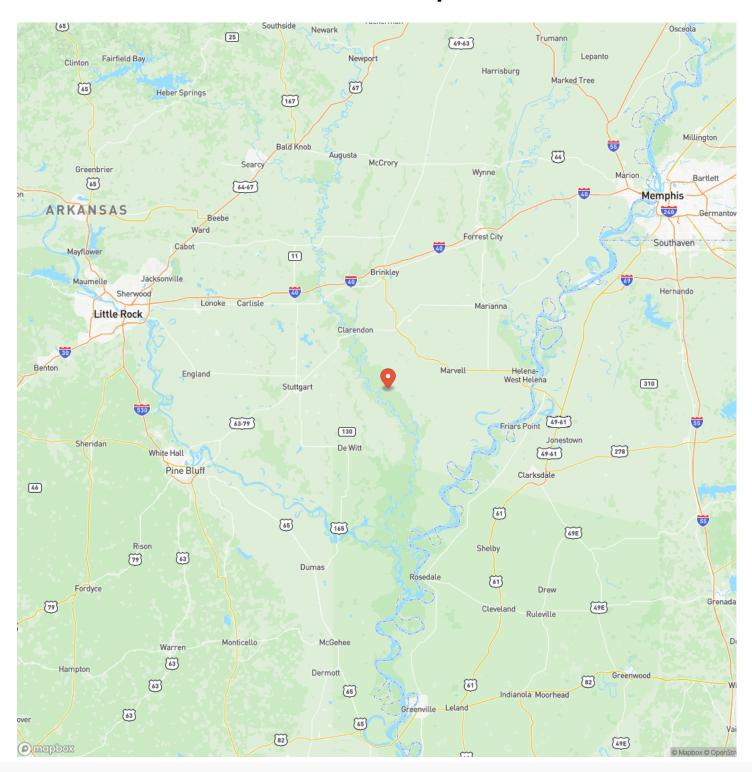


Locator Map






Locator Map





Satellite Map





Maddox Bay Lot with Metal Boat Dock Holly Grove, AR / Monroe County

LISTING REPRESENTATIVE For more information contact:



NIOTEC

Representative

Robert Eason

Mobile

(501) 416-6923

Office

(501) 416-6923

Email

reason@mossyoakproperties.com

Address

2024 North Main Street

City / State / Zip

North Little Rock, AR 72114

NOTES			



<u>NOTES</u>



DISCLAIMERS

Information in this brochure is provided solely for information purposes and does not constitute an offer to sell or advertise real estate outside the states in which broker or agent licensed. The information presented has been obtained from sources deemed to be reliable, but is not guaranteed or warranted by the agent, broker, or the sellers of these properties. This offering is subject to errors, omissions, prior sale, price change, correction or withdrawal from the market without notice. All references to age, square footage, income, expenses, acreage, carrying capacity, and land classification, etc. are approximate. Prospective buyers are chargeable with and expected to conduct their own independent investigation of the information and the property and to rely only on those results. Sellers reserve the right to accept or reject any and all offers without liability to any buyer or cooperating broker.

Maps are provided for illustration purposes only, the accuracy is not warranted. Parcels on interactive maps are not adjusted to match aerial backgrounds. This information is for reference purposes only and is not a legal document. Data maps contain errors. The seller and seller's agent are making known to all potential buyers that there may be variations between the location of the existing fence lines and the legal description of the deeded property. Seller and seller's agent make no warranties with regard to the location of the fence lines in relationship to the deeded property lines, nor does the Seller make any warranties or representations with regard to the specific acreage contained within the fenced property lines. Seller is selling the property in an "as is" condition, which includes the location of the fences as they exist. Boundaries shown on the accompanying maps are approximate, based on county parcel data. The maps are not to scale. The accuracy of the maps is not guaranteed. Prospective buyers are encouraged to verify fence lines, deeded property lines and acreages using a licensed surveyor at their own expense.



Mossy Oak Properties Delta Land Management Co. LLC 2024 North Main Street
North Little Rock, AR 72114
(501) 604-4565
ArkansasLandForSale.com

