3.6 Acres in Hickman County 1687 Highway 100 Centerville, TN 37033 **\$574,900** 3.600± Acres Hickman County





**MORE INFO ONLINE:** 

www.mcewengroup.com

1

#### 3.6 Acres in Hickman County Centerville, TN / Hickman County

#### **SUMMARY**

**Address** 1687 Highway 100

**City, State Zip** Centerville, TN 37033

**County** Hickman County

**Type** Residential Property, Lot, Single Family

Latitude / Longitude 35.833679 / -87.434868

Taxes (Annually) 1271

**Dwelling Square Feet** 1725

**Acreage** 3.600

**Price** \$574,900

#### Property Website

https://mcewen.realstackweb.com/detail/3-6-acres-in-hickman-county-hickman-tennessee/41664









## **MORE INFO ONLINE:**

#### **PROPERTY DESCRIPTION**

This gorgeous two-bed, two-bath home is a dream come true. Situated on an expansive 3.6 parklike acres, with level pasture, a stocked 1 acre pond, and a convenient northside location in Centerville, this one-level home has been completely renovated and offers a modern open-concept floor plan with chef's kitchen, granite countertops, and a bright breakfast nook. The living/dining room combo offers plent space for family gatherings and a natural stone fireplace to keep you warm in the cooler months. The primary bathroom offers a luxuriou experience, with a large soaking tub, double vanities, and walk-in shower. Additionally, an 800 +/- sq ft heated & cooled studio/flex space full bath & kitchen provide potential for an additional bedroom. A must see to appreciate all the detail.



FARMS | RECREATIONAL PROPERTIES | ESTATES

## **MORE INFO ONLINE:**

#### 3.6 Acres in Hickman County Centerville, TN / Hickman County











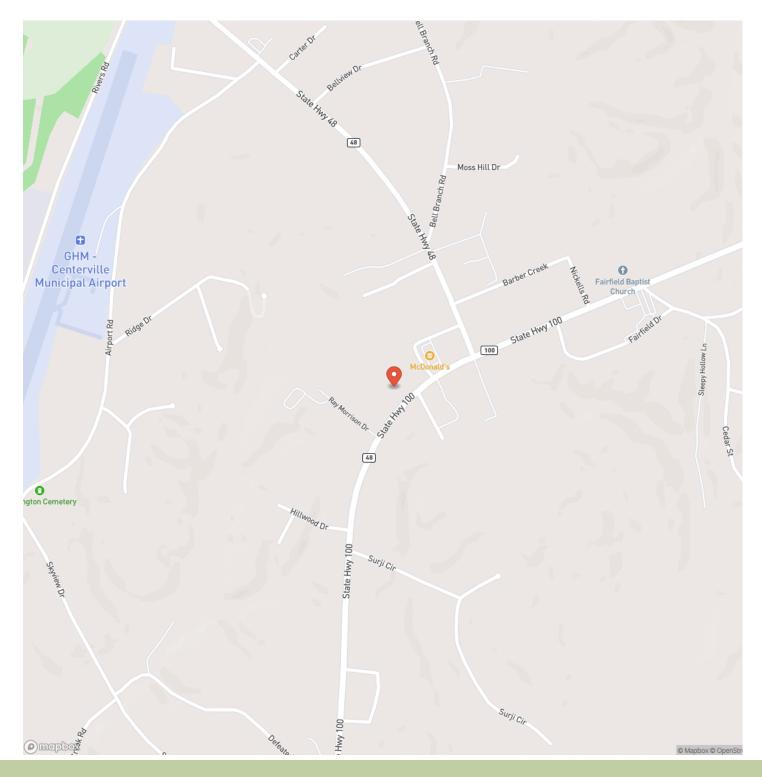






FARMS | RECREATIONAL PROPERTIES | ESTATES

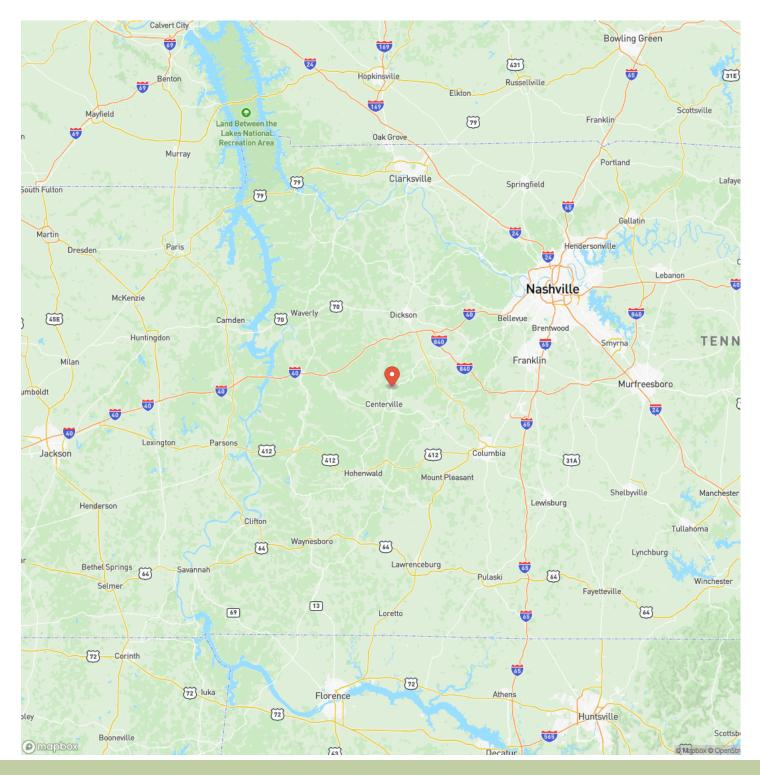
# **Locator Map**



**MORE INFO ONLINE:** 



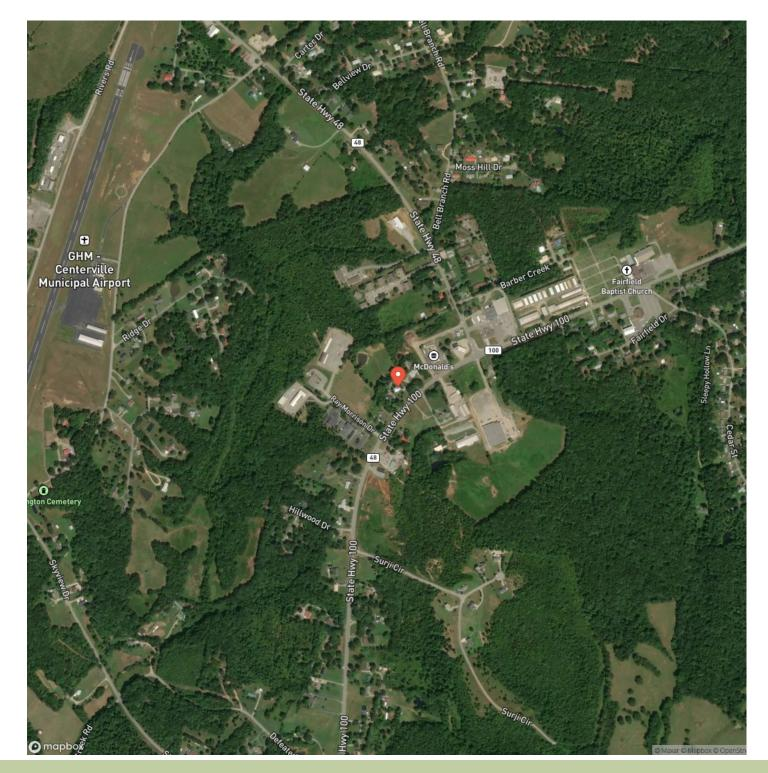
## **Locator Map**





## **MORE INFO ONLINE:**

# Satellite Map





## **MORE INFO ONLINE:**

#### LISTING REPRESENTATIVE For more information contact:



<u>NOTES</u>

**Representative** John McEwen

**Mobile** (931) 628-1749

**Office** (931) 381-1808

**Email** john@mcewengroup.com

**Address** 17A Public Square

**City / State / Zip** Columbia, TN 38401



FARMS | RECREATIONAL PROPERTIES | ESTATES

## **MORE INFO ONLINE:**

NOTES	

9



FARMS | RECREATIONAL PROPERTIES | ESTATES

## **MORE INFO ONLINE:**

#### **DISCLAIMERS**

Information in this brochure is provided solely for information purposes and does not constitute an offer to sell or advertise real estate outside the states in which broker or agent licensed. The information presented has been obtained from sources deemed to be reliable, is not guaranteed or warranted by the agent, broker, or the sellers of these properties. This offering is subject to errors, omissions, prior sale, price change, correction or withdrawal from the market without notice. All references to age, square footage, income, expenses, acreage, carrying capacity, and land classification, etc. are approximate. Prospective buyers are chargeable with and expected to conduct their own independent investigation of the information and the property and to rely only on those results. Sellers reserve the right to acc or reject any and all offers without liability to any buyer or cooperating broker.

Maps are provided for illustration purposes only, the accuracy is not warranted. Parcels on interactive maps are not adjusted to match at backgrounds. This information is for reference purposes only and is not a legal document. Data maps contain errors. The seller and selle agent are making known to all potential buyers that there may be variations between the location of the existing fence lines and the lega description of the deeded property. Seller and seller's agent make no warranties with regard to the location of the fence lines in relations to the deeded property lines, nor does the Seller make any warranties or representations with regard to the specific acreage contained within the fenced property lines. Seller is selling the property in an "as is" condition, which includes the location of the fences as they exis Boundaries shown on the accompanying maps are approximate, based on county parcel data. The maps are not to scale. The accuracy o the maps is not guaranteed. Prospective buyers are encouraged to verify fence lines, deeded property lines and acreages using a license surveyor at their own expense.



FARMS | RECREATIONAL PROPERTIES | ESTATES

### **MORE INFO ONLINE:**

McEwen Group, LLC 17A Public Sq Columbia, TN 38401 (931) 381-1808 www.mcewengroup.com



FARMS | RECREATIONAL PROPERTIES | ESTATES

**MORE INFO ONLINE:** 

www.mcewengroup.com

11