
42 Acres in Perry County 3293 Highway 438 W Linden, TN 37096

\$379,900 42.600± Acres Perry County







42 Acres in Perry County Linden, TN / Perry County

SUMMARY

Address

3293 Highway 438 W

City, State Zip

Linden, TN 37096

County

Perry County

Турє

Residential Property, Recreational Land, Single Family, Lot, Hunting Land

Latitude / Longitude

35.729824 / -87.867539

Dwelling Square Feet

1380

Bedrooms / Bathrooms

3/2

Acreage

42.600

Price

\$379,900

Property Website

https://mcewengroup.com/detail/42-acres-in-perry-county-perry-tennessee/37009









42 Acres in Perry County Linden, TN / Perry County

PROPERTY DESCRIPTION

Rare offering on Tom's Creek with all brick 3 bedroom, 2 bathroom home and 42 +/- acres. Featuring over 1,000 feet of Tom's Creek frontage and 3+ acres of pasture, antique storage shed and storm shelter. Excellent property for a family wanting privacy and a moving a creek, garden areas, & forest land. Property is unrestricted and move in ready. Near Tennessee River and Buffalo Rivers.

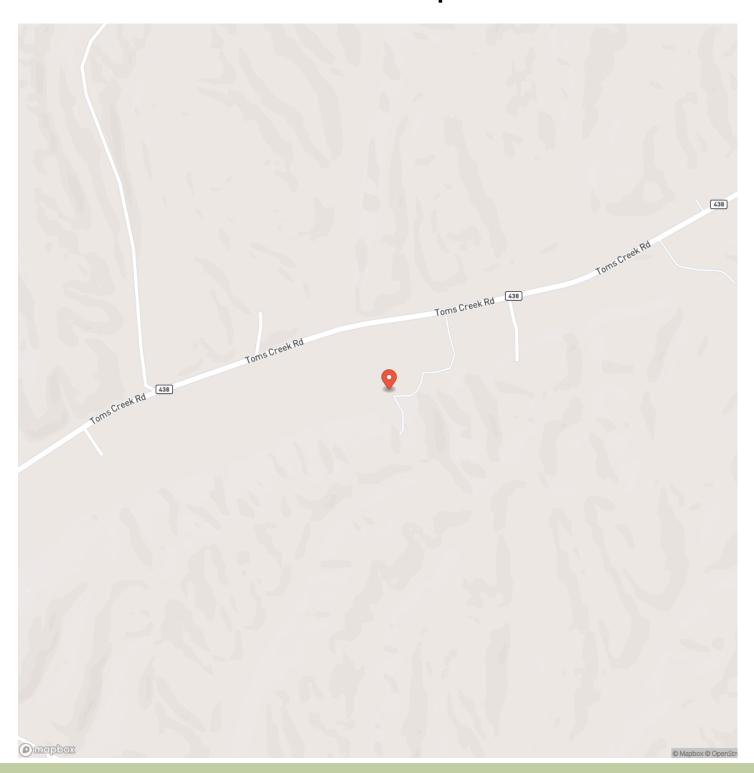


42 Acres in Perry County Linden, TN / Perry County



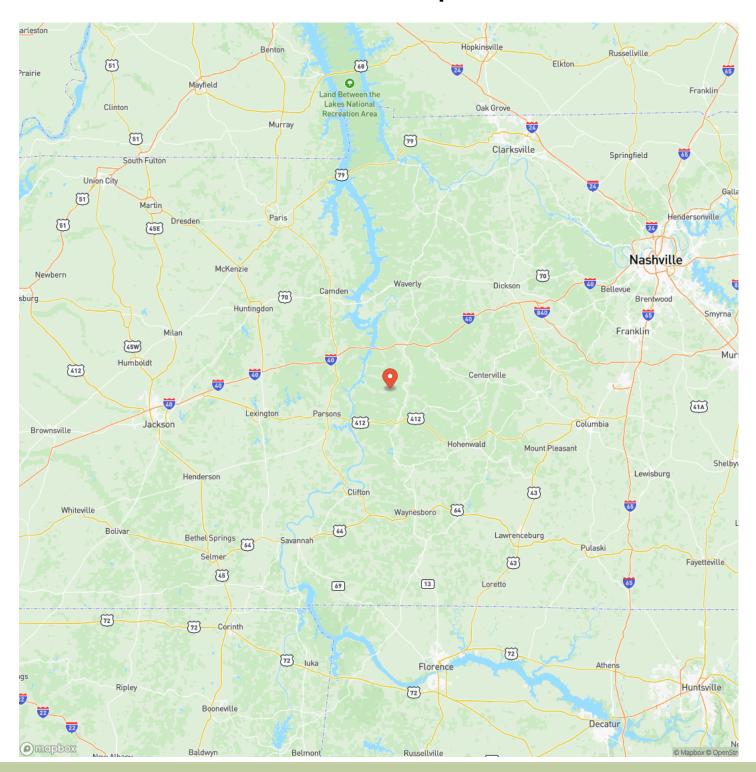


Locator Map



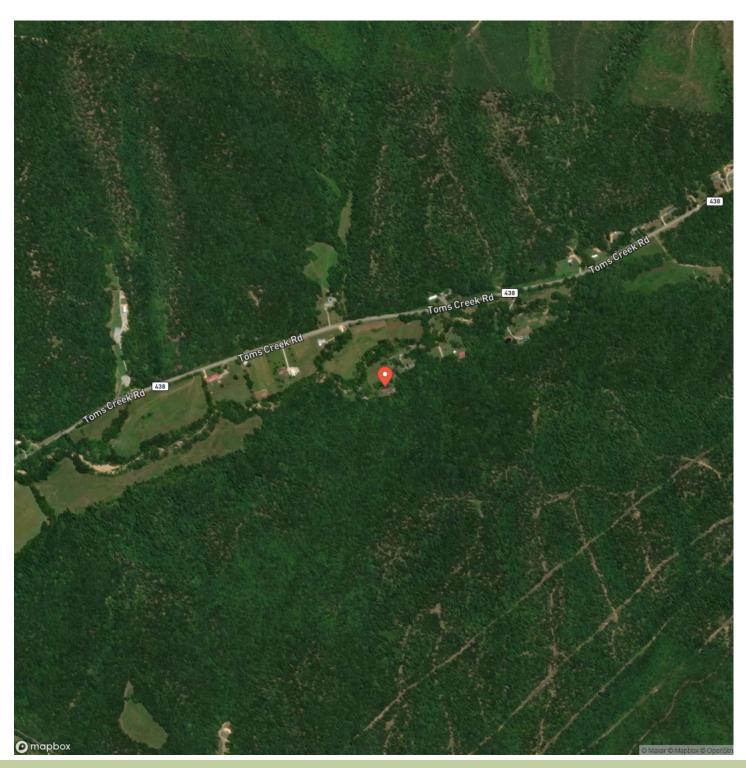


Locator Map





Satellite Map





42 Acres in Perry County Linden, TN / Perry County

LISTING REPRESENTATIVE For more information contact:



NIOTEC

Representative

John McEwen

Mobile

(931) 628-1749

Office

(931) 381-1808

Email

john@mcewengroup.com

Address

17A Public Square

City / State / Zip

Columbia, TN 38401

NOTES		



<u>NOTES</u>



DISCLAIMERS

Information in this brochure is provided solely for information purposes and does not constitute an offer to sell or advertise real estate outside the states in which broker or agent licensed. The information presented has been obtained from sources deemed to be reliable, but is not guaranteed or warranted by the agent, broker, or the sellers of these properties. This offering is subject to errors, omissions, prior sale, price change, correction or withdrawal from the market without notice. All references to age, square footage, income, expenses, acreage, carrying capacity, and land classification, etc. are approximate. Prospective buyers are chargeable with and expected to conduct their own independent investigation of the information and the property and to rely only on those results. Sellers reserve the right to accept or reject any and all offers without liability to any buyer or cooperating broker.

Maps are provided for illustration purposes only, the accuracy is not warranted. Parcels on interactive maps are not adjusted to match aerial backgrounds. This information is for reference purposes only and is not a legal document. Data maps contain errors. The seller and seller's agent are making known to all potential buyers that there may be variations between the location of the existing fence lines and the legal description of the deeded property. Seller and seller's agent make no warranties with regard to the location of the fence lines in relationship to the deeded property lines, nor does the Seller make any warranties or representations with regard to the specific acreage contained within the fenced property lines. Seller is selling the property in an "as is" condition, which includes the location of the fences as they exist. Boundaries shown on the accompanying maps are approximate, based on county parcel data. The maps are not to scale. The accuracy of the maps is not guaranteed. Prospective buyers are encouraged to verify fence lines, deeded property lines and acreages using a licensed surveyor at their own expense.



McEwen Group, LLC 17A Public Sq Columbia, TN 38401 (931) 381-1808 www.mcewengroup.com

