Sam Jones Rd - 35 acres - Scioto County 638 SAM JONES RD Wheelersburg, OH 45694 **\$194,900** 35.440± Acres Scioto County





# **MORE INFO ONLINE:**

www.mossyoakproperties.com/landfor-sale/ohio/

1

### Sam Jones Rd - 35 acres - Scioto County Wheelersburg, OH / Scioto County

### **SUMMARY**

Address 638 SAM JONES RD

**City, State Zip** Wheelersburg, OH 45694

**County** Scioto County

**Type** Recreational Land, Hunting Land

Latitude / Longitude 38.74986 / -82.75824

**Dwelling Square Feet** 924

Bedrooms / Bathrooms 2 / 1

**Acreage** 35.440

**Price** \$194,900

#### **Property Website**

https://www.mossyoakproperties.com/property/sam-jones-rd-35-acres-scioto-county-scioto-ohio/41042/







## **MORE INFO ONLINE:**

### **PROPERTY DESCRIPTION**

35.44 acres for sale in Scioto County Ohio. This property has a 2-bedroom, 1 full bath home that could be used for a full time residence or hunting camp. If you're looking for a quiet secluded property, this one is situated on a dead-end road. County water, septic, and newer 200-amp service. Scheduled showings only.

Property features include:

- Mostly rolling with some steep topography
- Young with some mature timber
- Loaded with deer and turkey
- Approx. 1500 feet of road frontage
- Trails throughout

Call today to set up your showing. Current annual taxes are approx. \$551.00 and any mineral interest owned by the seller will transfer.



## **MORE INFO ONLINE:**

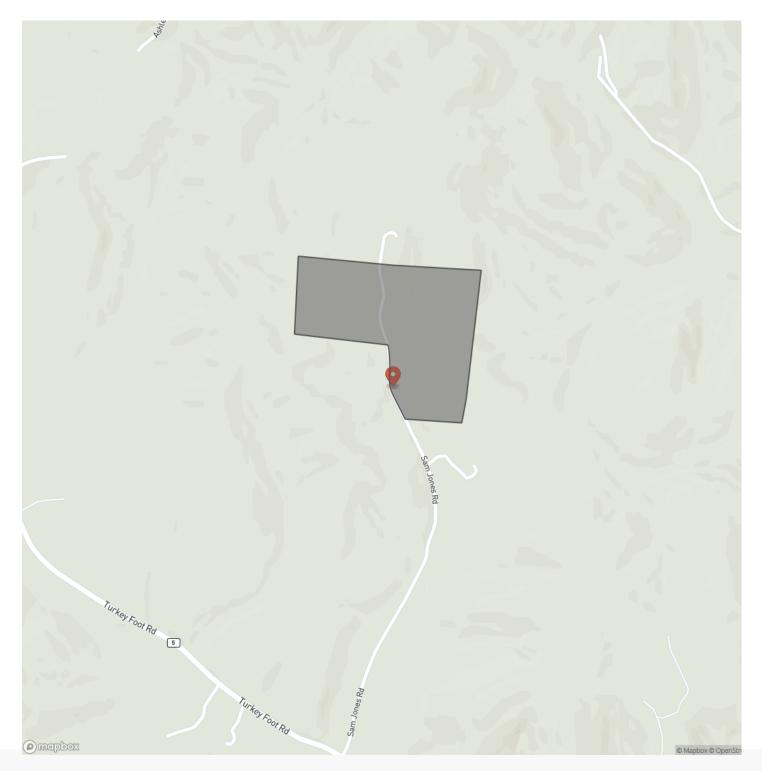
### Sam Jones Rd - 35 acres - Scioto County Wheelersburg, OH / Scioto County





# **MORE INFO ONLINE:**

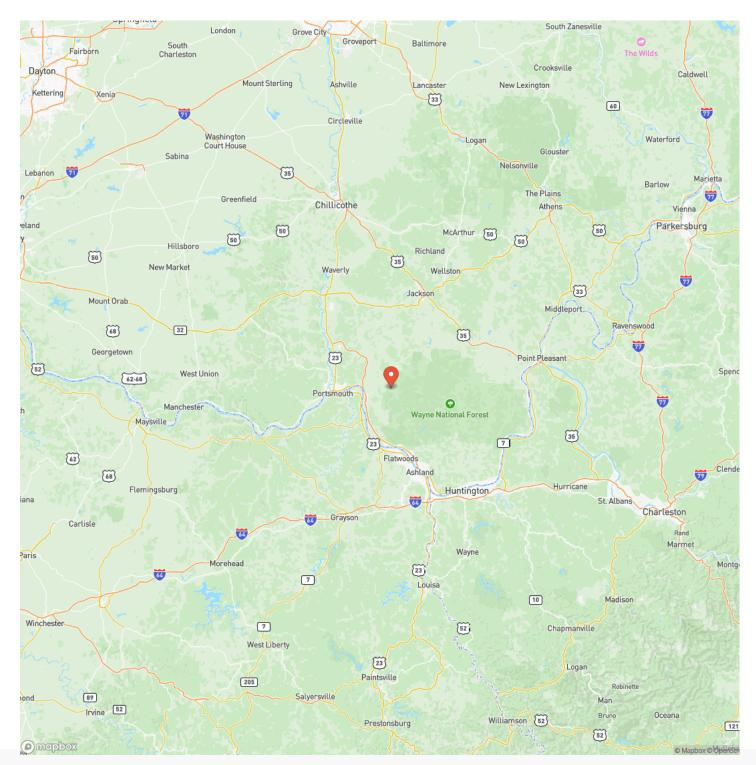
# **Locator Map**





# **MORE INFO ONLINE:**

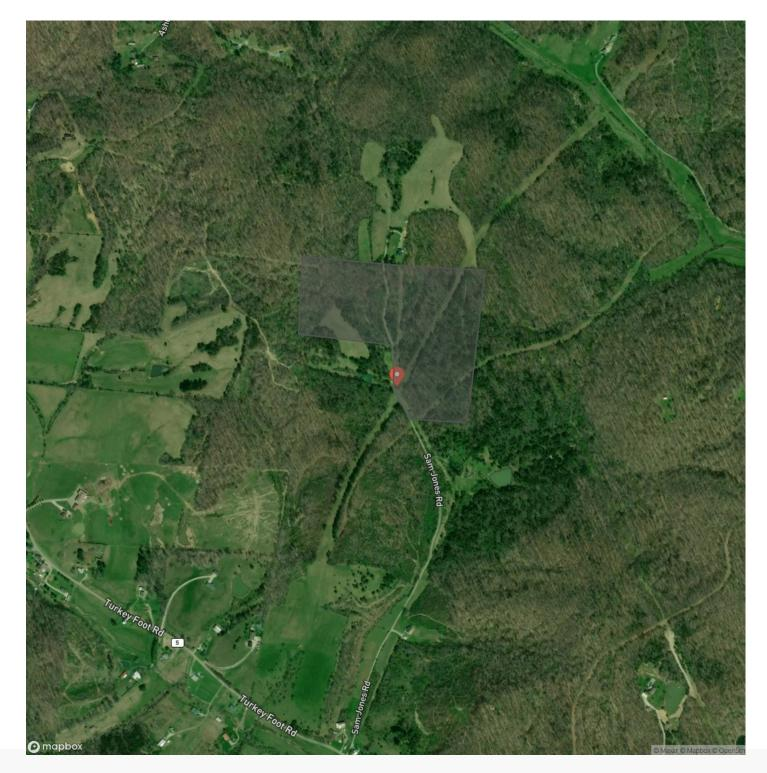
**Locator Map** 





# MORE INFO ONLINE:

# Satellite Map





# **MORE INFO ONLINE:**

#### LISTING REPRESENTATIVE For more information contact:



### Representative

Matt Collins

**Mobile** (614) 679-6560

Email mattc@mossyoakproperties.com

Address PO Box 896

**City / State / Zip** Pickerington, OH 43147

### <u>NOTES</u>



## **MORE INFO ONLINE:**

NOTES	
	<u> </u>
	,



# **MORE INFO ONLINE:**

### **DISCLAIMERS**

Information in this brochure is provided solely for information purposes and does not constitute an offer to sell or advertise real estate outside the states in which broker or agent licensed. The information presented has been obtained from sources deemed to be reliable, but is not guaranteed or warranted by the agent, broker, or the sellers of these properties. This offering is subject to errors, omissions, prior sale, price change, correction or withdrawal from the market without notice. All references to age, square footage, income, expenses, acreage, carrying capacity, and land classification, etc. are approximate. Prospective buyers are chargeable with and expected to conduct their own independent investigation of the information and the property and to rely only on those results. Sellers reserve the right to accept or reject any and all offers without liability to any buyer or cooperating broker.

Maps are provided for illustration purposes only, the accuracy is not warranted. Parcels on interactive maps are not adjusted to match aerial backgrounds. This information is for reference purposes only and is not a legal document. Data maps contain errors. The seller and seller's agent are making known to all potential buyers that there may be variations between the location of the existing fence lines and the legal description of the deeded property. Seller and seller's agent make no warranties with regard to the location of the fence lines in relationship to the deeded property lines, nor does the Seller make any warranties or representations with regard to the specific acreage contained within the fenced property lines. Seller is selling the property in an "as is" condition, which includes the location of the fences as they exist. Boundaries shown on the accompanying maps are approximate, based on county parcel data. The maps are not to scale. The accuracy of the maps is not guaranteed. Prospective buyers are encouraged to verify fence lines, deeded property lines and acreages using a licensed surveyor at their own expense.



# **MORE INFO ONLINE:**

Mossy Oak Properties Bauer Real Estate PO BOX 896 Pickerington, OH 43147 (614) 949-6764 www.mossyoakproperties.com/land-for-sale/ohio/



# **MORE INFO ONLINE:**