Affordable 10 Acre Recreational Property TBD Gold Mine Hollow Rd Cushing, TX 75760

\$65,000 10± Acres Nacogdoches County









MORE INFO ONLINE:

SUMMARY

Address

TBD Gold Mine Hollow Rd

City, State Zip

Cushing, TX 75760

County

Nacogdoches County

Type

Hunting Land, Recreational Land, Undeveloped Land

Latitude / Longitude

31.843617 / -94.767698

Taxes (Annually)

732

Acreage

10


Price


\$65,000

Property Website

https://moreoftexas.com/detail/affordable-10-acre-recreational-property-nacogdoches-texas/26711/









MORE INFO ONLINE:

PROPERTY DESCRIPTION

This affordable recreational property is located in NW Nacogdoches County. The property is secluded and has great potential as a hunting property and weekend getaway and has historically been used as such. Jones creek runs along the western boundary of this property offering year round water for wildlife, and great stand locations as well. Elevation of the property runs from 340ft ASL to 310 ft ASL and a portion of this property near the creek is in a flood zone. Additionally, a gas well and pipeline easement is located on the property.

Additional Property Details

- 500 ft water well
- Electric available in the area
- No Owner Financing

Directions

From Hwy 259 North of Nacogdoches travel west on Hwy 204 to CR 935. Continue on CR 935 then slight left on CR 817. Continue on CR 817 to Gold Mine Hollow Rd. Property is on the left at the end of road.

The information contained herein is deemed reliable but is not warranted or guaranteed by the Broker or Seller. The Broker (G2 Outdoors Brokerage, LLC) does not assume liability for typographical errors, misprints, nor for misinformation that may have been given us. All property is subject to change, withdrawal, or prior sale. Buyers' agent must be identified on first contact with Broker and must accompany the buyer on showings to receive full fee participation. Otherwise, the fee participation will be at the sole discretion of G2 Outdoors Brokerage, LLC.



MORE INFO ONLINE:











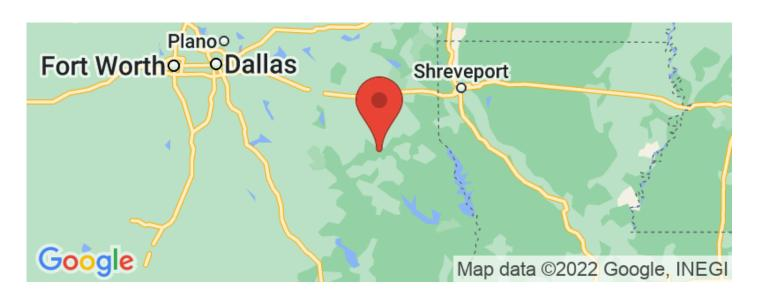






MORE INFO ONLINE:

Locator Maps



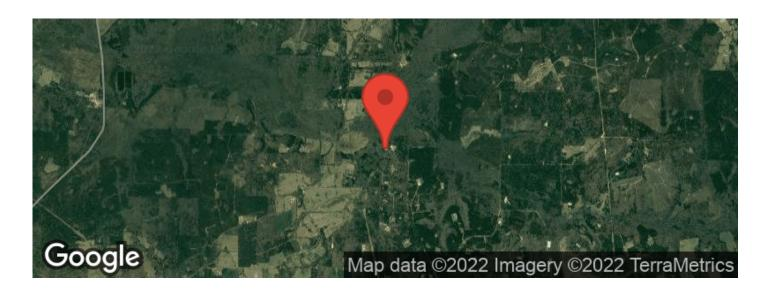




MORE INFO ONLINE:

Aerial Maps








LISTING REPRESENTATIVE

For more information contact:



Representative

Steven Arreguin

Mobile

(936) 552-1816

Email

sarreguin@mossyoakproperties.com

Address

800 S John Redditt Drive #1801

City / State / Zip

Lufkin, TX 75902

NOTES			



MORE INFO ONLINE:

<u>NOTES</u>		



DISCLAIMERS

Information in this brochure is provided solely for information purposes and does not constitute an offer to sell or advertise real estate outside the states in which broker or agent licensed. The information presented has been obtained from sources deemed to be reliable, but is not guaranteed or warranted by the agent, broker, or the sellers of these properties. This offering is subject to errors, omissions, prior sale, price change, correction or withdrawal from the market without notice. All references to age, square footage, income, expenses, acreage, carrying capacity, and land classification, etc. are approximate. Prospective buyers are chargeable with and expected to conduct their own independent investigation of the information and the property and to rely only on those results. Sellers reserve the right to accept or reject any and all offers without liability to any buyer or cooperating broker.

Maps are provided for illustration purposes only, the accuracy is not warranted. Parcels on interactive maps are not adjusted to match aerial backgrounds. This information is for reference purposes only and is not a legal document. Data maps contain errors. The seller and seller's agent are making known to all potential buyers that there may be variations between the location of the existing fence lines and the legal description of the deeded property. Seller and seller's agent make no warranties with regard to the location of the fence lines in relationship to the deeded property lines, nor does the Seller make any warranties or representations with regard to the specific acreage contained within the fenced property lines. Seller is selling the property in an "as is" condition, which includes the location of the fences as they exist. Boundaries shown on the accompanying maps are approximate, based on county parcel data. The maps are not to scale. The accuracy of the maps is not guaranteed. Prospective buyers are encouraged to verify fence lines, deeded property lines and acreages using a licensed surveyor at their own expense.



MORE INFO ONLINE:

Mossy Oak Properties of Texas 4000 W University Dr Denton, TX 76207 (833) 466-7389 MoreofTexas.com



MORE INFO ONLINE: