SR 154 - 7 acres - Columbiana County State Route 154 Rogers, OH 44455

\$40,000 7.900± Acres Columbiana County









MORE INFO ONLINE:

OhioLandForSale.com

SR 154 - 7 acres - Columbiana County Rogers, OH / Columbiana County

SUMMARY

Address

State Route 154

City, State Zip

Rogers, OH 44455

County

Columbiana County

Type

Hunting Land, Recreational Land

Latitude / Longitude

40.797968 / -80.589921

Taxes (Annually)

292

Acreage

7.900

Price

\$40,000

Property Website

https://ohiolandforsale.com/property/sr-154-7-acres-columbiana-county-columbiana-ohio/25840/









SR 154 - 7 acres - Columbiana County Rogers, OH / Columbiana County

PROPERTY DESCRIPTION

Land for Sale in Columbiana County. Located along SR 154 in Rogers, Ohio, this 7.9-acre tract would make a great land investment.

Property features include:

- All wooded
- Flat topography
- Bull Creek runs through the property
- Deer signs throughout
- 1 hour from Canton and 20 minutes from Lisbon
- Any mineral rights the seller owns transfer

This affordable piece of land will not last long. Annual taxes are \$292.04. Call today with any questions or to schedule a time to see the property.



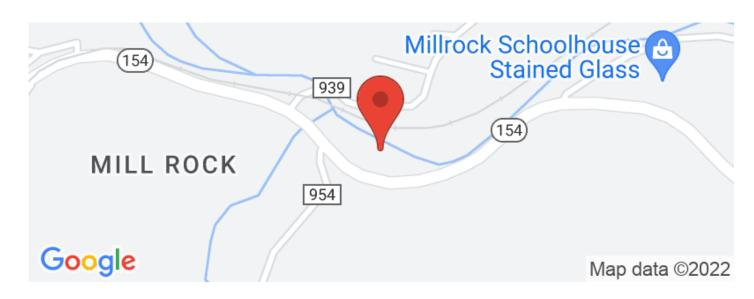
MORE INFO ONLINE:

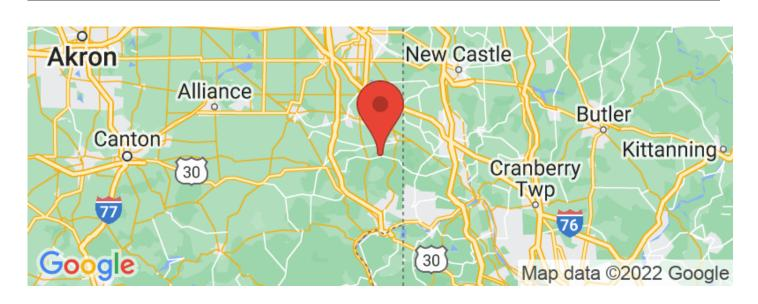
SR 154 - 7 acres - Columbiana County Rogers, OH / Columbiana County





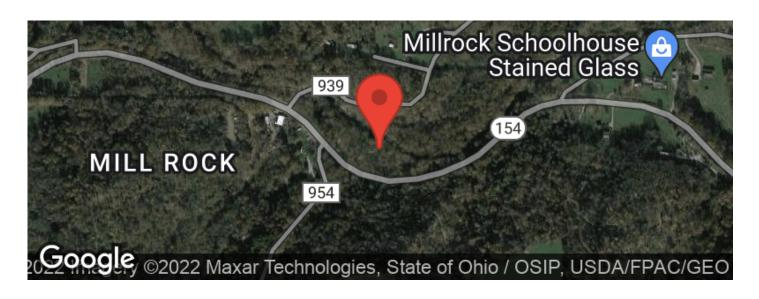
Locator Maps







Aerial Maps







SR 154 - 7 acres - Columbiana County Rogers, OH / Columbiana County

LISTING REPRESENTATIVE

For more information contact:



Representative

Jonathan Davis

Mobile

(614) 330-5902

Email

jdavis@mossyoakproperties.com

Address

6465 LITHOPOLIS ROAD NW

City / State / Zip

CARROLL, OH 43112

<u>NOTES</u>			



NOTES	



DISCLAIMERS

Information in this brochure is provided solely for information purposes and does not constitute an offer to sell or advertise real estate outside the states in which broker or agent licensed. The information presented has been obtained from sources deemed to be reliable, but is not guaranteed or warranted by the agent, broker, or the sellers of these properties. This offering is subject to errors, omissions, prior sale, price change, correction or withdrawal from the market without notice. All references to age, square footage, income, expenses, acreage, carrying capacity, and land classification, etc. are approximate. Prospective buyers are chargeable with and expected to conduct their own independent investigation of the information and the property and to rely only on those results. Sellers reserve the right to accept or reject any and all offers without liability to any buyer or cooperating broker.

Maps are provided for illustration purposes only, the accuracy is not warranted. Parcels on interactive maps are not adjusted to match aerial backgrounds. This information is for reference purposes only and is not a legal document. Data maps contain errors. The seller and seller's agent are making known to all potential buyers that there may be variations between the location of the existing fence lines and the legal description of the deeded property. Seller and seller's agent make no warranties with regard to the location of the fence lines in relationship to the deeded property lines, nor does the Seller make any warranties or representations with regard to the specific acreage contained within the fenced property lines. Seller is selling the property in an "as is" condition, which includes the location of the fences as they exist. Boundaries shown on the accompanying maps are approximate, based on county parcel data. The maps are not to scale. The accuracy of the maps is not guaranteed. Prospective buyers are encouraged to verify fence lines, deeded property lines and acreages using a licensed surveyor at their own expense.



MORE INFO ONLINE:

Mossy Oak Properties Bauer Real Estate
PO BOX 896
Pickerington, OH 43147
(614) 949-6764
OhioLandForSale.com



MORE INFO ONLINE:

OhioLandForSale.com