Robinhood Rd - 61 acres - Tuscarawas County 0 SE ROBINHOOD RD Dennison, OH 44621 \$299,900 61.530± Acres Tuscarawas County









MORE INFO ONLINE:

OhioLandForSale.com

Robinhood Rd - 61 acres - Tuscarawas County Dennison, OH / Tuscarawas County

SUMMARY

Address

0 SE ROBINHOOD RD

City, State Zip

Dennison, OH 44621

County

Tuscarawas County

Type

Hunting Land, Recreational Land

Latitude / Longitude

40.4325 / -81.2119

Taxes (Annually)

1650

Acreage

61.530

Price

\$299,900

Property Website

https://ohiolandforsale.com/property/robinhood-rd-61-acres-tuscarawas-county-tuscarawas-ohio/33868/









Robinhood Rd - 61 acres - Tuscarawas County Dennison, OH / Tuscarawas County

PROPERTY DESCRIPTION

Land for sale in Tuscarawas County, Ohio. This property is located in Union township, in Central Eastern Tuscarawas County. The views from this property are absolutely amazing! Over 3 miles of well-maintained trail system, and a beautiful stream, make this property perfect for the outdoor enthusiast.


Property features include

- Primitive RV/Camper pad overlooks the property
- Over 3 miles of well-maintained trails throughout the property
- Deer sign is plentiful
- Newer box blind overlooks the hillside
- Several clearings for food plots or camp sites
- Beautiful stream runs along the entire length of the property
- Some marketable timber
- A good mix of thick brush, open woods, and fields make this a perfect property for wildlife

Properties like this do not hit the market often, contact list agent TODAY! Current annual taxes are \$1649.62.




Robinhood Rd - 61 acres - Tuscarawas County Dennison, OH / Tuscarawas County






Locator Maps







Aerial Maps







Robinhood Rd - 61 acres - Tuscarawas County Dennison, OH / Tuscarawas County

LISTING REPRESENTATIVE

For more information contact:



Representative

Josh Shreve

Mobile

(740) 407-7380

Email

jshreve@mossyoakproperties.com

Address

9745 RAIDERS ROAD

City / State / Zip

Frazeysburg, OH 43822

| <u>NOTES</u> | | | |
|--------------|--|--|--|
| | | | |
| | | | |
| | | | |
| | | | |
| | | | |



| NOTES | |
|-------|--|
| | |
| | |
| | |
| | |
| | |
| | |
| | |
| | |
| | |
| | |
| | |
| | |
| | |
| | |
| | |
| | |
| | |
| | |
| | |



DISCLAIMERS

Information in this brochure is provided solely for information purposes and does not constitute an offer to sell or advertise real estate outside the states in which broker or agent licensed. The information presented has been obtained from sources deemed to be reliable, but is not guaranteed or warranted by the agent, broker, or the sellers of these properties. This offering is subject to errors, omissions, prior sale, price change, correction or withdrawal from the market without notice. All references to age, square footage, income, expenses, acreage, carrying capacity, and land classification, etc. are approximate. Prospective buyers are chargeable with and expected to conduct their own independent investigation of the information and the property and to rely only on those results. Sellers reserve the right to accept or reject any and all offers without liability to any buyer or cooperating broker.

Maps are provided for illustration purposes only, the accuracy is not warranted. Parcels on interactive maps are not adjusted to match aerial backgrounds. This information is for reference purposes only and is not a legal document. Data maps contain errors. The seller and seller's agent are making known to all potential buyers that there may be variations between the location of the existing fence lines and the legal description of the deeded property. Seller and seller's agent make no warranties with regard to the location of the fence lines in relationship to the deeded property lines, nor does the Seller make any warranties or representations with regard to the specific acreage contained within the fenced property lines. Seller is selling the property in an "as is" condition, which includes the location of the fences as they exist. Boundaries shown on the accompanying maps are approximate, based on county parcel data. The maps are not to scale. The accuracy of the maps is not guaranteed. Prospective buyers are encouraged to verify fence lines, deeded property lines and acreages using a licensed surveyor at their own expense.



MORE INFO ONLINE:

Mossy Oak Properties Bauer Real Estate
PO BOX 896
Pickerington, OH 43147
(614) 949-6764
OhioLandForSale.com



MORE INFO ONLINE:

OhioLandForSale.com