18 acres in Mathews Beautiful homesites Mathews, AL 36052

\$165,000 18± Acres Montgomery County







### **SUMMARY**

City, State Zip

Mathews, AL 36052

County

**Montgomery County** 

Type

Farms, Ranches, Recreational Land, Hunting Land, Undeveloped Land, Timberland, Horse Property, Single Family, Lot, Business Opportunity

Latitude / Longitude

32.2652564 / -86.0038841

Acreage

18

Price

\$165,000

**Property Website** 

https://thelandcrafters.com/detail/18-acres-in-mathews-beautiful-homesites-montgomery-alabama/32208/










### **PROPERTY DESCRIPTION**

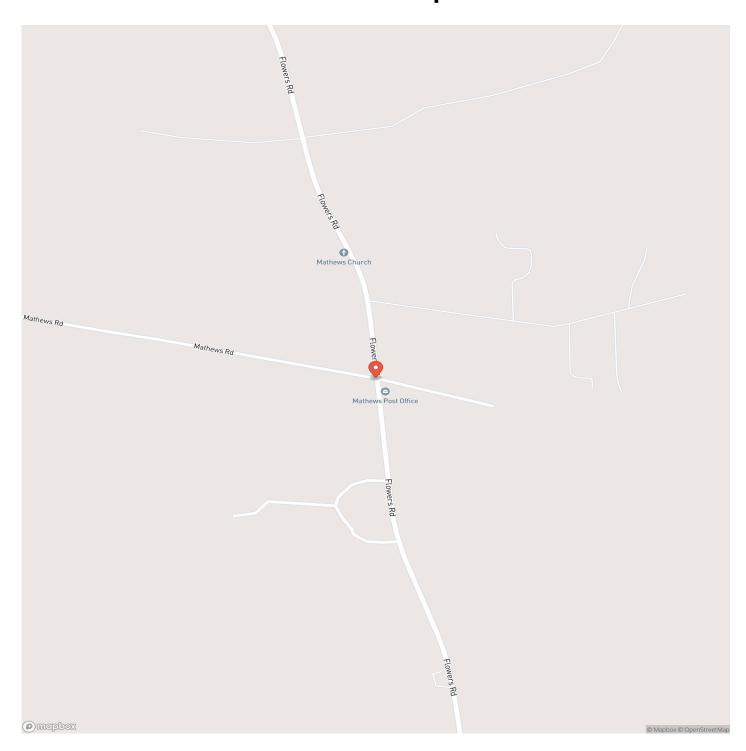
Beautiful 18+- acres located in Mathews, AL. This property has it all! Beautiful meadows, mature hardwood and pine timber, Old Panther Creek meandering through and a nice secluded field used for a wildlife food plot! The possibilities are endless for potential home sites! The property is fenced and ready for horses or cows! Additional adjoining land is also available. Call any time to set up a showing!





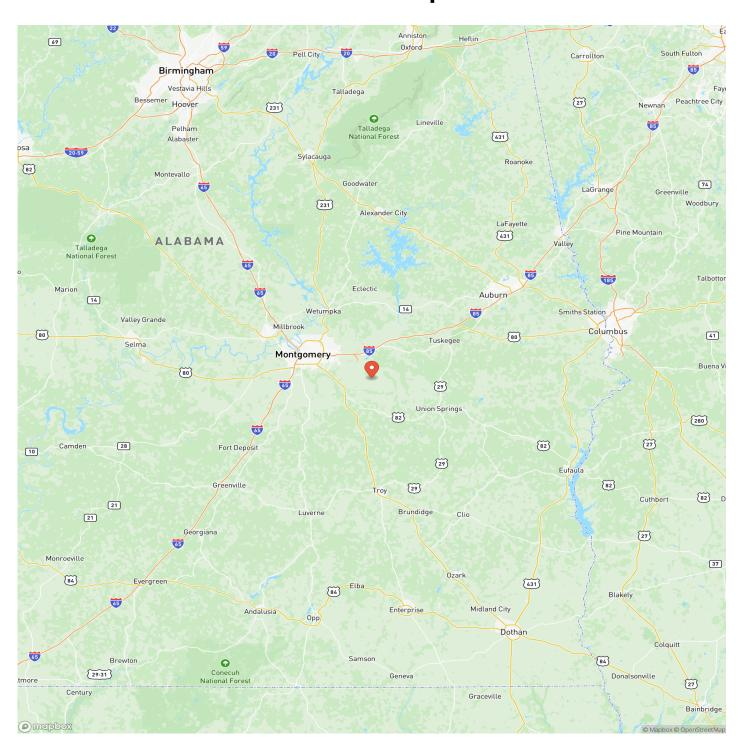


### **Locator Map**






### **Locator Map**





### **Satellite Map**





### LISTING REPRESENTATIVE

For more information contact:



#### Representative

Jacob Walker

#### Mobile

(334) 202-8388

#### **Email**

jwalker@mossyoakproperties.com

#### Address

4373 Marler Road

#### City / State / Zip

Pike Road, AL 36064

<u>NOTES</u>			
-			



<u>NOTES</u>			



### **DISCLAIMERS**

Information in this brochure is provided solely for information purposes and does not constitute an offer to sell or advertise real estate outside the states in which broker or agent licensed. The information presented has been obtained from sources deemed to be reliable, but is not guaranteed or warranted by the agent, broker, or the sellers of these properties. This offering is subject to errors, omissions, prior sale, price change, correction or withdrawal from the market without notice. All references to age, square footage, income, expenses, acreage, carrying capacity, and land classification, etc. are approximate. Prospective buyers are chargeable with and expected to conduct their own independent investigation of the information and the property and to rely only on those results. Sellers reserve the right to accept or reject any and all offers without liability to any buyer or cooperating broker.

Maps are provided for illustration purposes only, the accuracy is not warranted. Parcels on interactive maps are not adjusted to match aerial backgrounds. This information is for reference purposes only and is not a legal document. Data maps contain errors. The seller and seller's agent are making known to all potential buyers that there may be variations between the location of the existing fence lines and the legal description of the deeded property. Seller and seller's agent make no warranties with regard to the location of the fence lines in relationship to the deeded property lines, nor does the Seller make any warranties or representations with regard to the specific acreage contained within the fenced property lines. Seller is selling the property in an "as is" condition, which includes the location of the fences as they exist. Boundaries shown on the accompanying maps are approximate, based on county parcel data. The maps are not to scale. The accuracy of the maps is not guaranteed. Prospective buyers are encouraged to verify fence lines, deeded property lines and acreages using a licensed surveyor at their own expense.



**MORE INFO ONLINE:** 

Mossy Oak Properties Alabama Land Crafters
4373 Marler Road
Pike Road, AL 36064
(334) 277-6501
www.thelandcrafters.com

