20 Acre Potential Homesite in Prattville 20 Prattville, AL 36067

\$150,000 20± Acres Autauga County





MORE INFO ONLINE:

www.thelandcrafters.com

1

SUMMARY

Address

20

City, State Zip Prattville, AL 36067

County Autauga County

Туре

Recreational Land, Undeveloped Land

Latitude / Longitude 32.46973 / -86.463563

Acreage 20

20

Price \$150,000

Property Website

https://thelandcrafters.com/detail/20-acre-potential-homesite-in-prattville-autauga-alabama/61262/









MORE INFO ONLINE:

PROPERTY DESCRIPTION

Beautiful 20 acre home site in the heart of Prattville! This property consist of mature towering oak trees with a beautiful creek meandering through the west portion. The land is gently rolling with a beautiful hill towards the middle of the property making a beautiful location for a home site. Wildlife is abundant on this on this 20 acres. There are several possibilities with this property. Call any time with any questions!



MORE INFO ONLINE:

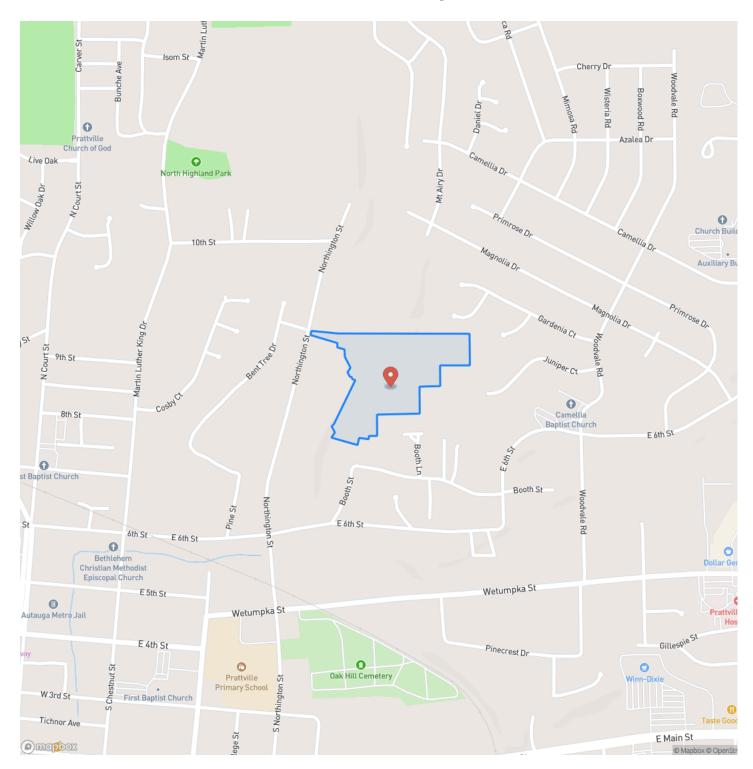
20 Acre Potential Homesite in Prattville Prattville, AL / Autauga County





MORE INFO ONLINE:

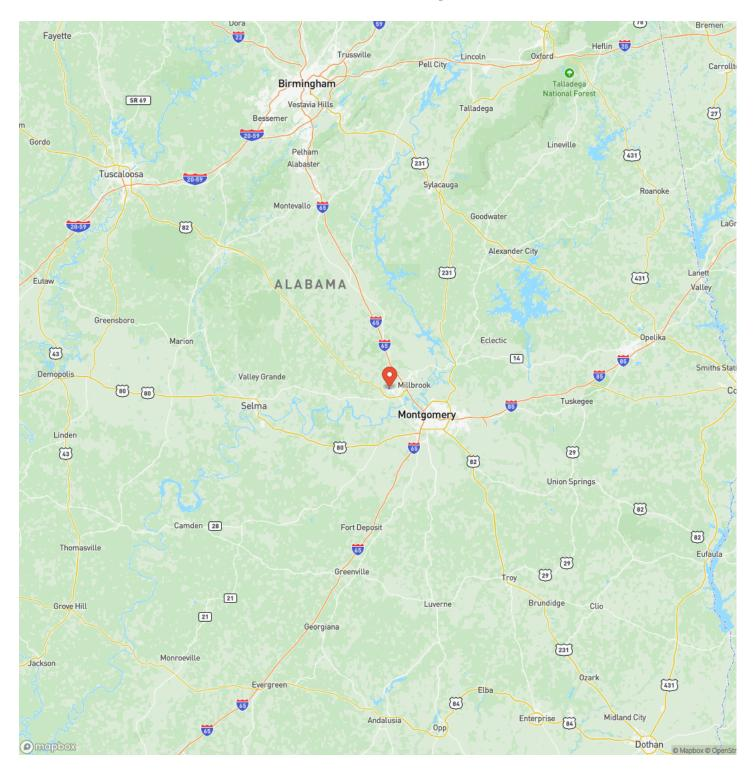
Locator Map





MORE INFO ONLINE:

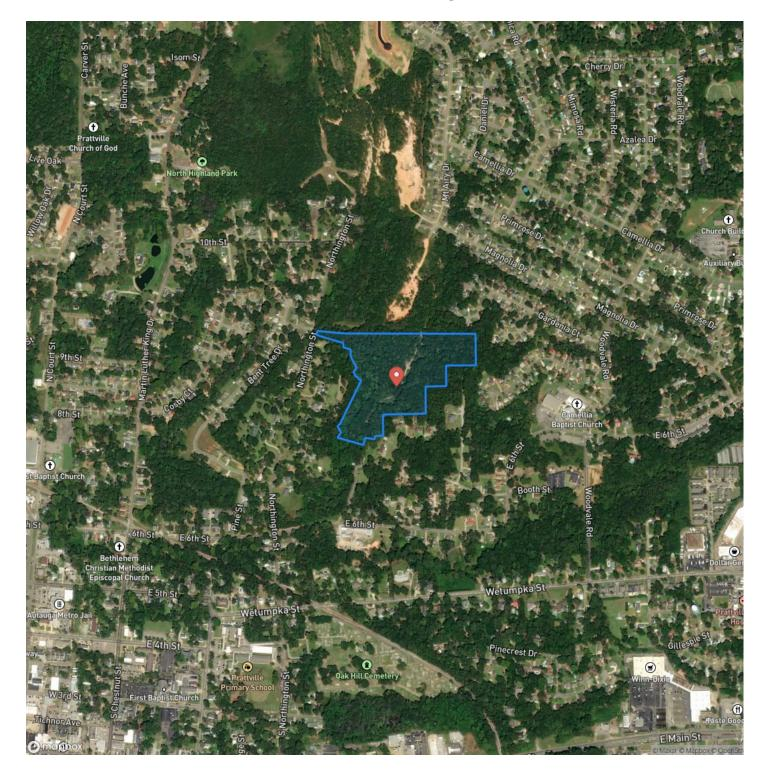
Locator Map





MORE INFO ONLINE:

Satellite Map





MORE INFO ONLINE:

LISTING REPRESENTATIVE For more information contact:



Representative

Jacob Walker

Mobile (334) 202-8388

Email jwalker@mossyoakproperties.com

Address 4373 Marler Road

City / State / Zip

<u>NOTES</u>



MORE INFO ONLINE:



MORE INFO ONLINE:

DISCLAIMERS

Information in this brochure is provided solely for information purposes and does not constitute an offer to sell or advertise real estate outside the states in which broker or agent licensed. The information presented has been obtained from sources deemed to be reliable, but is not guaranteed or warranted by the agent, broker, or the sellers of these properties. This offering is subject to errors, omissions, prior sale, price change, correction or withdrawal from the market without notice. All references to age, square footage, income, expenses, acreage, carrying capacity, and land classification, etc. are approximate. Prospective buyers are chargeable with and expected to conduct their own independent investigation of the information and the property and to rely only on those results. Sellers reserve the right to accept or reject any and all offers without liability to any buyer or cooperating broker.

Maps are provided for illustration purposes only, the accuracy is not warranted. Parcels on interactive maps are not adjusted to match aerial backgrounds. This information is for reference purposes only and is not a legal document. Data maps contain errors. The seller and seller's agent are making known to all potential buyers that there may be variations between the location of the existing fence lines and the legal description of the deeded property. Seller and seller's agent make no warranties with regard to the location of the fence lines in relationship to the deeded property lines, nor does the Seller make any warranties or representations with regard to the specific acreage contained within the fenced property lines. Seller is selling the property in an "as is" condition, which includes the location of the fences as they exist. Boundaries shown on the accompanying maps are approximate, based on county parcel data. The maps are not to scale. The accuracy of the maps is not guaranteed. Prospective buyers are encouraged to verify fence lines, deeded property lines and acreages using a licensed surveyor at their own expense.



MORE INFO ONLINE:

Mossy Oak Properties Alabama Land Crafters 4373 Marler Road Pike Road, AL 36064 (334) 277-6501 www.thelandcrafters.com



MORE INFO ONLINE: