40 acre hunting land tract and shop Aberdeen, MS 39730

\$119,500 40± Acres Monroe County





40 acre hunting land tract and shop Aberdeen, MS / Monroe County

SUMMARY

Address Hwy 8

City, State Zip Aberdeen, MS 39730

County Monroe County

Type Hunting Land, Recreational Land, Timberland

Latitude / Longitude 33.840568 / -88.662745

Acreage 40

40

Price \$119,500

Property Website

https://www.mossyoakproperties.com/property/40-acrehunting-land-tract-and-shop-monroe-mississippi/27003/





PROPERTY DESCRIPTION

This is a great 40-acre recreational tract with an abundant deer population. This tract is very accessible and conveniently located on Hwy 8 in Monroe County. There is a very nice internal road system on this property along with a nice functioning shop.

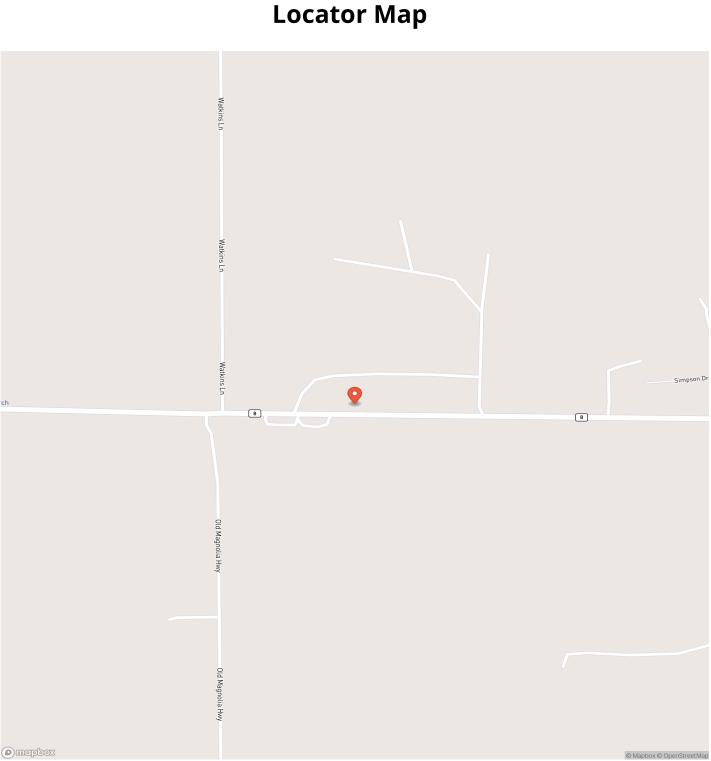
Call soon to go take a look!



40 acre hunting land tract and shop Aberdeen, MS / Monroe County

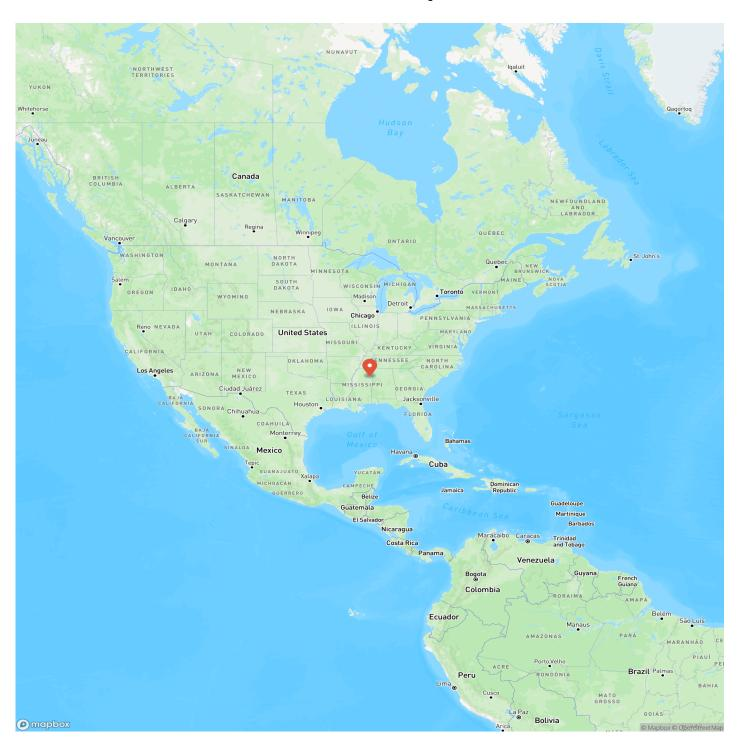








MORE INFO ONLINE:




Locator Map



MORE INFO ONLINE:

Satellite Map





MORE INFO ONLINE:

LISTING REPRESENTATIVE

For more information contact:



<u>NOTES</u>

Representative Sonny Jameson

Mobile (662) 295-0247

Email sjameson@mossyoakproperties.com

Address 5741 Hwy 45 Alt South

City / State / Zip West Point, MS 39773



<u>NOTES</u>			



DISCLAIMERS

Information in this brochure is provided solely for information purposes and does not constitute an offer to sell or advertise real estate outside the states in which broker or agent licensed. The information presented has been obtained from sources deemed to be reliable, but is not guaranteed or warranted by the agent, broker, or the sellers of these properties. This offering is subject to errors, omissions, prior sale, price change, correction or withdrawal from the market without notice. All references to age, square footage, income, expenses, acreage, carrying capacity, and land classification, etc. are approximate. Prospective buyers are chargeable with and expected to conduct their own independent investigation of the information and the property and to rely only on those results. Sellers reserve the right to accept or reject any and all offers without liability to any buyer or cooperating broker.

Maps are provided for illustration purposes only, the accuracy is not warranted. Parcels on interactive maps are not adjusted to match aerial backgrounds. This information is for reference purposes only and is not a legal document. Data maps contain errors. The seller and seller's agent are making known to all potential buyers that there may be variations between the location of the existing fence lines and the legal description of the deeded property. Seller and seller's agent make no warranties with regard to the location of the fence lines in relationship to the deeded property lines, nor does the Seller make any warranties or representations with regard to the specific acreage contained within the fenced property lines. Seller is selling the property in an "as is" condition, which includes the location of the fences as they exist. Boundaries shown on the accompanying maps are approximate, based on county parcel data. The maps are not to scale. The accuracy of the maps is not guaranteed. Prospective buyers are encouraged to verify fence lines, deeded property lines and acreages using a licensed surveyor at their own expense.



MORE INFO ONLINE:

10

Mossy Oak Properties Bottomland Real Estate 639 Commerce Street West Point, MS 39773 (662) 495-1121 MossyOakProperties.com

