Single Tree Farm 5141 Highpoint-Weir Road Louisville, MS 39339

\$315,000 99.600± Acres Winston County







Single Tree Farm Louisville, MS / Winston County

SUMMARY

Address

5141 Highpoint-Weir Road

City, State Zip

Louisville, MS 39339

County

Winston County

Type

Farms, Hunting Land, Recreational Land, Horse Property

Latitude / Longitude

33.180107 / -89.141776

Taxes (Annually)

454

Acreage

99.600

Price

\$315,000

Property Website

https://www.mossyoakproperties.com/property/single-tree-farm-winston-mississippi/33446/










PROPERTY DESCRIPTION

Welcome to Single Tree Farm a 99.6 Acre rolling pasture property located 8.5 miles northwest of Louisville, MS. This is a turn-key cattle operation that offers great hunting. During multiple visits deer, turkey and quail have been seen in great numbers. Located on the NE side of the property, there is a large partially enclosed pole barn great for storing hay and/or equipment and a smaller partially enclosed barn for any additional equipment. Located on the east side of the property along the road there is a fully enclosed powered workshop with a grain/feed storage room, a grain silo, and a partially enclosed lean-to for additional storage. There is also a powered barn complete with pens, feed bunks, hay loft, and two storage rooms. The property is designed perfectly with lanes that lead straight to the barn and load-out chute. There are two smaller fenced pastures near the barn great for keeping up a small group of cattle complete with a water tank with a float valve. The entire property has well maintained fences. This farm has bell well taken care of, with the pastures being fertilizing yearly to maximize hay production and cattle grazing. The main pasture is separated into three pastures that each contain a pond and a water tank that is centrally located which can be turned on in the dryer months if needed. Near the SW corner of the property you will find Old Tallahaga Creek and approximately 3 acres of pine/hardwood that is enrolled in CRP that will go out in 2024 that brings in about \$140 per year. There are a few great house sites and the topography lays out perfect to build a large lake if desired. The Heifers, one bull, hay that is in the barn, and tractor could also be purchase separately if desired. This is one that you have to see to really appreciate all the hard work that has made this place special. Call us today to schedule a showing 662-295-7447 !!!








Locator Map






Locator Map





Satellite Map





LISTING REPRESENTATIVE

For more information contact:



Representative

Hunter McCool

Mobile

(662) 295-7447

Email

hmccool@mossyoak properties.com

Address

128 W Franklin Street

City / State / Zip

Carthage, MS 39051

<u>NOTES</u>			



<u>NOTES</u>		
_		
_	_	



DISCLAIMERS

Information in this brochure is provided solely for information purposes and does not constitute an offer to sell or advertise real estate outside the states in which broker or agent licensed. The information presented has been obtained from sources deemed to be reliable, but is not guaranteed or warranted by the agent, broker, or the sellers of these properties. This offering is subject to errors, omissions, prior sale, price change, correction or withdrawal from the market without notice. All references to age, square footage, income, expenses, acreage, carrying capacity, and land classification, etc. are approximate. Prospective buyers are chargeable with and expected to conduct their own independent investigation of the information and the property and to rely only on those results. Sellers reserve the right to accept or reject any and all offers without liability to any buyer or cooperating broker.

Maps are provided for illustration purposes only, the accuracy is not warranted. Parcels on interactive maps are not adjusted to match aerial backgrounds. This information is for reference purposes only and is not a legal document. Data maps contain errors. The seller and seller's agent are making known to all potential buyers that there may be variations between the location of the existing fence lines and the legal description of the deeded property. Seller and seller's agent make no warranties with regard to the location of the fence lines in relationship to the deeded property lines, nor does the Seller make any warranties or representations with regard to the specific acreage contained within the fenced property lines. Seller is selling the property in an "as is" condition, which includes the location of the fences as they exist. Boundaries shown on the accompanying maps are approximate, based on county parcel data. The maps are not to scale. The accuracy of the maps is not guaranteed. Prospective buyers are encouraged to verify fence lines, deeded property lines and acreages using a licensed surveyor at their own expense.



MORE INFO ONLINE:

Mossy Oak Properties Bottomland Real Estate 639 Commerce Street West Point, MS 39773 (662) 495-1121 MossyOakProperties.com

