80+- Recreational Land Olyphant/Departee Creek 000 Jackson CR 349 Olyphant, AR 72020

\$299,000 80± Acres Independence County









80+- Recreational Land Olyphant/Departee Creek Olyphant, AR / Independence County

SUMMARY

Address

000 Jackson CR 349

City, State Zip

Olyphant, AR 72020

County

Independence County

Type

Hunting Land, Recreational Land, Undeveloped Land, Timberland

Latitude / Longitude

35.527118 / -91.390595

Taxes (Annually)

245

Acreage

80

Price

\$299,000

Property Website

https://www.mossyoakproperties.com/property/80-recreational-land-olyphant-departee-creek-independence-arkansas/37511/









80+- Recreational Land Olyphant/Departee Creek Olyphant, AR / Independence County

PROPERTY DESCRIPTION

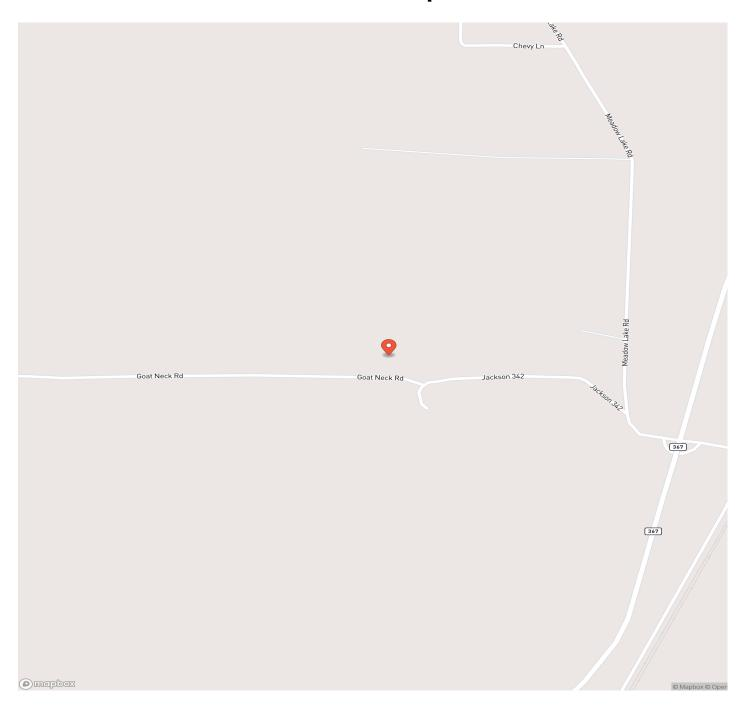
80+- Departee Creek Wooded/Cleared Recreational ground for sale on Independence County line. These woods are the first substantial cover south of thousands of farmland acres growing rice/beans/ corn. Southeast corner of Independence County this property has Tupelo/ hardwoods with a pipeline crossing the middle of the property. Gated locked access Mature timber with duck hunting and Deer population is outstanding. Located just west of Olyphant, Arkansas off the Music Highway (367) north of (15+- miles) North of Bradford, Arkansas. Flat terrain with Departee Creek running across the property allows for good water situation even in dry years for waterfowl.





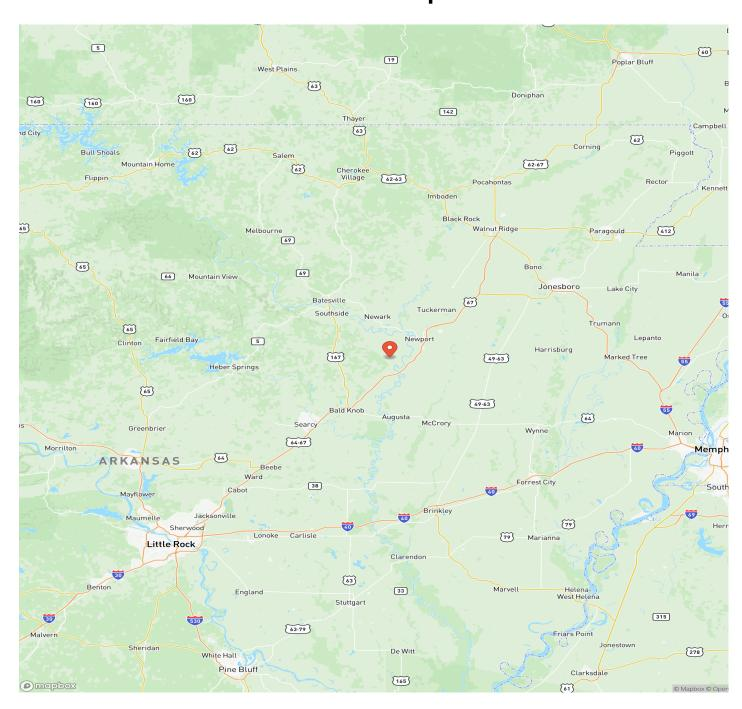


Locator Map



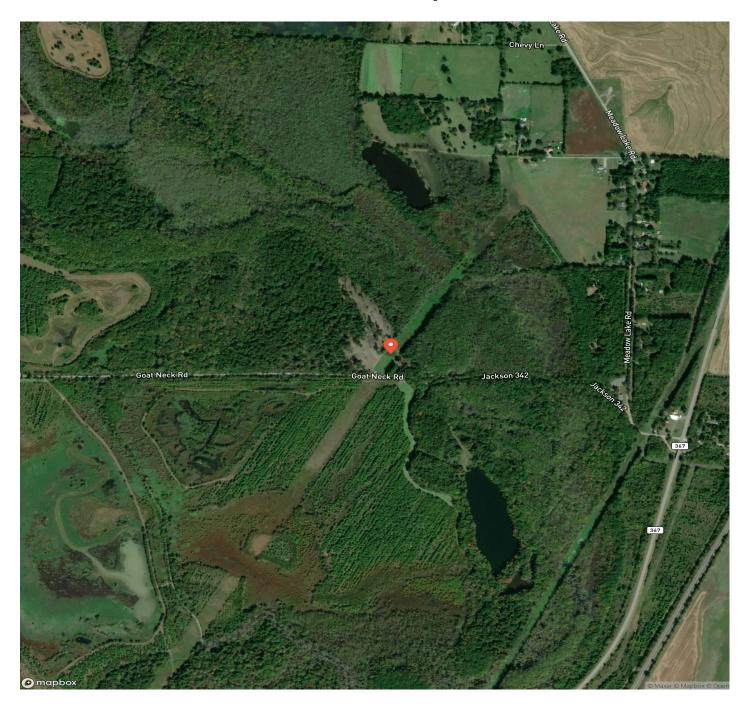


Locator Map





Satellite Map





80+- Recreational Land Olyphant/Departee Creek Olyphant, AR / Independence County

LISTING REPRESENTATIVE

For more information contact:



Representative

Eric Camp

Mobile

(501) 388-1947

Emai

ecamp@mossyoak properties.com

Address

400 West Race

City / State / Zip

Searcy, AR 72160

<u>NOTES</u>			



<u>NOTES</u>			



DISCLAIMERS

Information in this brochure is provided solely for information purposes and does not constitute an offer to sell or advertise real estate outside the states in which broker or agent licensed. The information presented has been obtained from sources deemed to be reliable, but is not guaranteed or warranted by the agent, broker, or the sellers of these properties. This offering is subject to errors, omissions, prior sale, price change, correction or withdrawal from the market without notice. All references to age, square footage, income, expenses, acreage, carrying capacity, and land classification, etc. are approximate. Prospective buyers are chargeable with and expected to conduct their own independent investigation of the information and the property and to rely only on those results. Sellers reserve the right to accept or reject any and all offers without liability to any buyer or cooperating broker.

Maps are provided for illustration purposes only, the accuracy is not warranted. Parcels on interactive maps are not adjusted to match aerial backgrounds. This information is for reference purposes only and is not a legal document. Data maps contain errors. The seller and seller's agent are making known to all potential buyers that there may be variations between the location of the existing fence lines and the legal description of the deeded property. Seller and seller's agent make no warranties with regard to the location of the fence lines in relationship to the deeded property lines, nor does the Seller make any warranties or representations with regard to the specific acreage contained within the fenced property lines. Seller is selling the property in an "as is" condition, which includes the location of the fences as they exist. Boundaries shown on the accompanying maps are approximate, based on county parcel data. The maps are not to scale. The accuracy of the maps is not guaranteed. Prospective buyers are encouraged to verify fence lines, deeded property lines and acreages using a licensed surveyor at their own expense.



MORE INFO ONLINE:

Mossy Oak Properties Cache River Land & Farm 400 W Race Street Searcy, AR 72143 (501) 278-5330 MossyOakProperties.com

