St. Charles River Ranch Beulah, CO 81023

\$699,000 166± Acres Pueblo County









St. Charles River Ranch Beulah, CO / Pueblo County

SUMMARY

Address

Highway 78

City, State Zip

Beulah, CO 81023

County

Pueblo County

Турє

Hunting Land, Recreational Land, Residential Property, Undeveloped Land, Riverfront

Latitude / Longitude

38.0691 / -104.9592

Taxes (Annually)

2682

Dwelling Square Feet

500

Bedrooms / Bathrooms

1/1

Acreage

166

Price

\$699,000

Property Website

https://www.mossyoakproperties.com/property/st-charles-river-ranch-pueblo-colorado/46580/









St. Charles River Ranch Beulah, CO / Pueblo County

PROPERTY DESCRIPTION

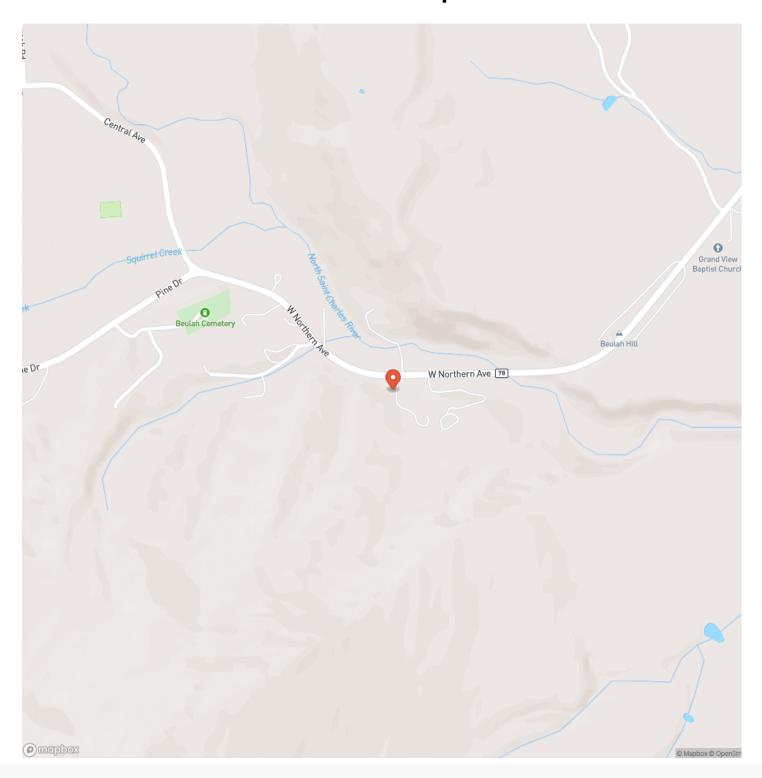
St. Charles River Ranch. PRICE REDUCED FROM \$849,000 TO \$699,000 166 sensational acres 30 minutes southwest of Pueblo. Located near the beautiful quaint mountain town of Buelah. The ranch has 85 % tree cover consisting of towering Ponderosa Pines, Douglas Fir, Cedar & Cottonwood trees. The North St. Charles River flows gently through the lush meadow, protected and flanked by sheer rock cliffs. Elk, deer, moose and turkey inhabit the property with the land exceeding the minimum 160 sharehold for landowner big game tags for Trophy Big Game Unit 84, the hunts can happen each year. Electric is to the building site and a functioning domestic well makes this ready for your dream home. The land is conservation free, no HOA's or covenants. There is a small cabin and a 2022 fifth wheel camper for shelter. Year-round access is provided by Colorado State Highway 78. This property checks all the boxes so be the first to view this new offering.







Locator Map

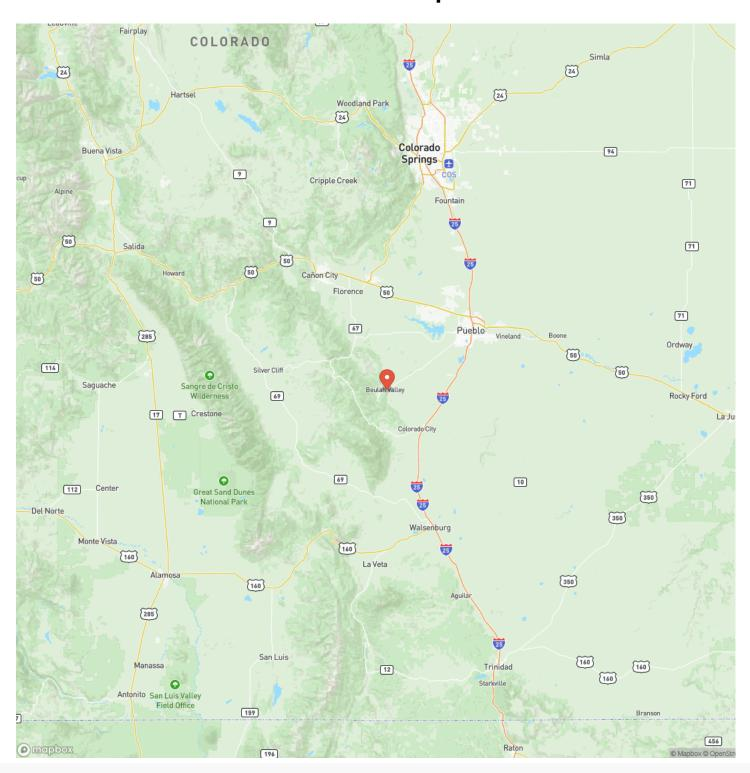




MORE INFO ONLINE:

5

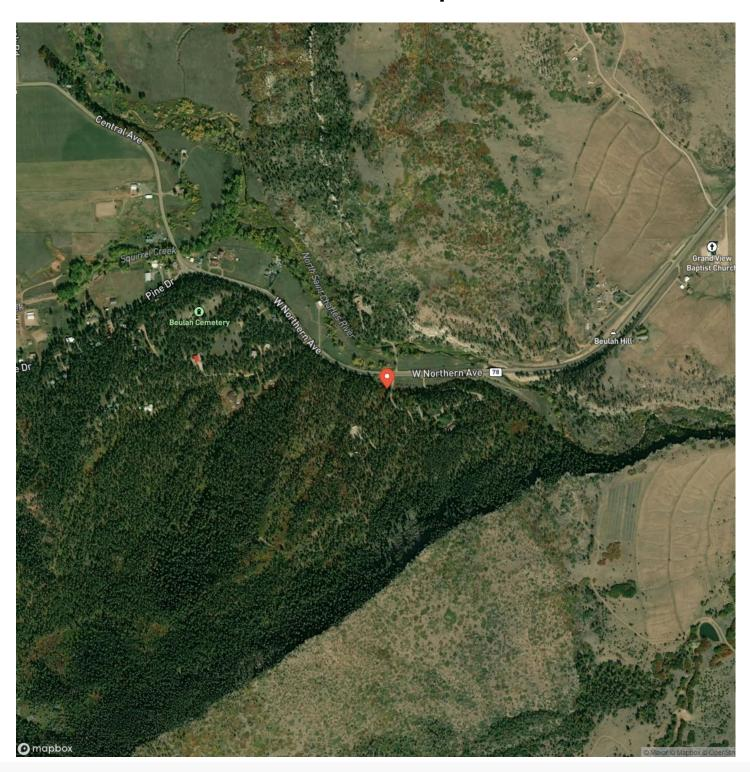
Locator Map





MORE INFO ONLINE:

Satellite Map





MORE INFO ONLINE:

St. Charles River Ranch Beulah, CO / Pueblo County

LISTING REPRESENTATIVE For more information contact:



Representative

Bob Regester

Mobile

(719) 686-8744

Email

bregester@mossyoakproperties.com

Address

844 Beaver Pond Drive

City / State / Zip

Divide, CO 80814

<u>NOTES</u>		



<u>NOTES</u>



DISCLAIMERS

Information in this brochure is provided solely for information purposes and does not constitute an offer to sell or advertise real estate outside the states in which broker or agent licensed. The information presented has been obtained from sources deemed to be reliable, but is not guaranteed or warranted by the agent, broker, or the sellers of these properties. This offering is subject to errors, omissions, prior sale, price change, correction or withdrawal from the market without notice. All references to age, square footage, income, expenses, acreage, carrying capacity, and land classification, etc. are approximate. Prospective buyers are chargeable with and expected to conduct their own independent investigation of the information and the property and to rely only on those results. Sellers reserve the right to accept or reject any and all offers without liability to any buyer or cooperating broker.

Maps are provided for illustration purposes only, the accuracy is not warranted. Parcels on interactive maps are not adjusted to match aerial backgrounds. This information is for reference purposes only and is not a legal document. Data maps contain errors. The seller and seller's agent are making known to all potential buyers that there may be variations between the location of the existing fence lines and the legal description of the deeded property. Seller and seller's agent make no warranties with regard to the location of the fence lines in relationship to the deeded property lines, nor does the Seller make any warranties or representations with regard to the specific acreage contained within the fenced property lines. Seller is selling the property in an "as is" condition, which includes the location of the fences as they exist. Boundaries shown on the accompanying maps are approximate, based on county parcel data. The maps are not to scale. The accuracy of the maps is not guaranteed. Prospective buyers are encouraged to verify fence lines, deeded property lines and acreages using a licensed surveyor at their own expense.



MORE INFO ONLINE:

Mossy Oak Properties Colorado Mountain Realty 844 Beaver Pond Drive Divide, CO 80814 (719) 686-8744 MossyOakProperties.com

