Four Forties 1624 CR 42 Florissant, CO 80816

\$849,550 78.020± Acres Teller County









Four Forties Florissant, CO / Teller County

SUMMARY

Address

1624 CR 42

City, State Zip

Florissant, CO 80816

County

Teller County

Type

Hunting Land

Latitude / Longitude

38.893841 / -105.249573

Dwelling Square Feet

849

Bedrooms / Bathrooms

2 / 1.5

Acreage

78.020

Price

\$849,550

Property Website

https://www.mossyoakproperties.com/property/four-forties-teller-colorado/34232/









Four Forties Florissant, CO / Teller County

PROPERTY DESCRIPTION

The Four Forties is a true gem in central Colorado. It consists of 78 acres at the end of a private road. Gated access will ensure privacy and security for years to come. The land borders the Florissant Fossil Beds, which is a National Monument and consists of almost 6 thousand acres of preserved wilderness. The 2 bed 2 bath cabin is perched atop a granite slab and overlooks the private spring fed pond, where you can enjoy the wildlife who frequent the land. The cabin is turnkey ready and cute as can be. This could be your weekend mountain retreat, or build your custom mountain home on a number of beautiful building sites on the land. There are no HOA's, or restrictive covenants. The South Platte River and access to Pike National Forest are 20 minutes to the west and Colorado Springs is under an hour to the east, but once you have arrived at this mountain paradise, you will feel like you have stepped back in time. Wildlife that also call the area home include Elk, Mule Deer, Black Bear and Turkey.




Four Forties Florissant, CO / Teller County







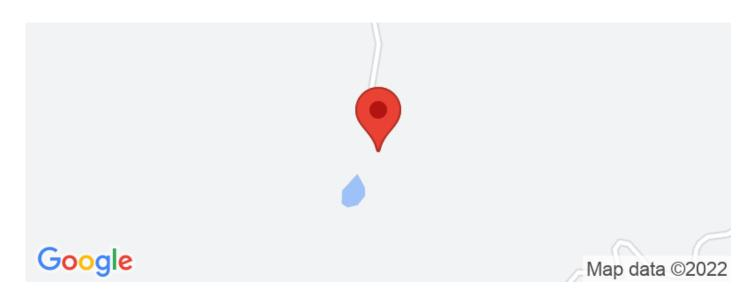


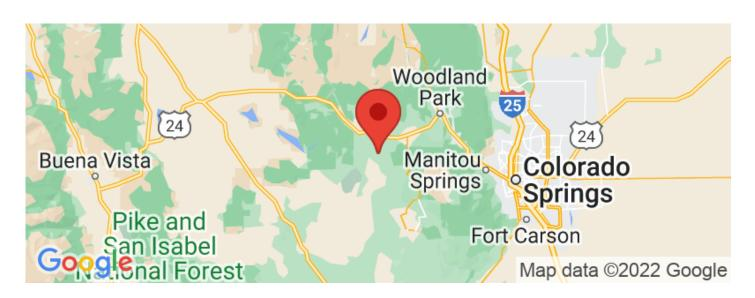







Locator Maps







Aerial Maps







Four Forties Florissant, CO / Teller County

LISTING REPRESENTATIVE

For more information contact:



Representative

Bobby Regester

Mobile

(719) 338-4673

Email

bobby@mossyoakproperties.com

Address

844 Beaver Pond Drive

City / State / Zip

Divide, CO 80814

<u>NOTES</u>			



<u>NOTES</u>			



DISCLAIMERS

Information in this brochure is provided solely for information purposes and does not constitute an offer to sell or advertise real estate outside the states in which broker or agent licensed. The information presented has been obtained from sources deemed to be reliable, but is not guaranteed or warranted by the agent, broker, or the sellers of these properties. This offering is subject to errors, omissions, prior sale, price change, correction or withdrawal from the market without notice. All references to age, square footage, income, expenses, acreage, carrying capacity, and land classification, etc. are approximate. Prospective buyers are chargeable with and expected to conduct their own independent investigation of the information and the property and to rely only on those results. Sellers reserve the right to accept or reject any and all offers without liability to any buyer or cooperating broker.

Maps are provided for illustration purposes only, the accuracy is not warranted. Parcels on interactive maps are not adjusted to match aerial backgrounds. This information is for reference purposes only and is not a legal document. Data maps contain errors. The seller and seller's agent are making known to all potential buyers that there may be variations between the location of the existing fence lines and the legal description of the deeded property. Seller and seller's agent make no warranties with regard to the location of the fence lines in relationship to the deeded property lines, nor does the Seller make any warranties or representations with regard to the specific acreage contained within the fenced property lines. Seller is selling the property in an "as is" condition, which includes the location of the fences as they exist. Boundaries shown on the accompanying maps are approximate, based on county parcel data. The maps are not to scale. The accuracy of the maps is not guaranteed. Prospective buyers are encouraged to verify fence lines, deeded property lines and acreages using a licensed surveyor at their own expense.



MORE INFO ONLINE:

Mossy Oak Properties Colorado Mountain Realty 844 Beaver Pond Drive Divide, CO 80814 (719) 686-8744 MossyOakProperties.com

