DeQueen South 1493 Hwy 329 De Queen, AR 71832

\$97,000 29.810± Acres Sevier County









# DeQueen South De Queen, AR / Sevier County

### **SUMMARY**

**Address** 

1493 Hwy 329

City, State Zip

De Queen, AR 71832

County

**Sevier County** 

Type

Hunting Land, Recreational Land, Timberland, Undeveloped Land

Latitude / Longitude

34.012202 / -94.282057

Acreage

29.810

Price

\$97,000

**Property Website** 

https://www.mossyoakproperties.com/property/dequeen-south-sevier-arkansas/59692/









#### **PROPERTY DESCRIPTION**

Secluded Timberland Oasis in Sevier County, Arkansas

Discover your own private retreat on this expansive 29.81-acre parcel nestled in the serene landscapes south and east of De Queen, Arkansas. With gently rolling topography and highway access, this property offers the perfect blend of accessibility and seclusion.

#### **Property Highlights:**

- **Acreage:** 29.81 acres of pristine timberland.
- **Topography:** Gently rolling terrain ideal for various outdoor activities.
- Access: Convenient highway access ensures easy connectivity.
- Pond: Features a tranquil pond adding to the natural beauty and wildlife habitat.
- Timber: Abundant mature timber throughout the property.
- Building Potential: Perfect site for constructing your dream home or cabin.
- **Utilities:** Available at the road for easy connection.
- Recreational Opportunities: Prime location for hunting enthusiasts with nearby hunting grounds.
- Proximity to Lakes: Close to lakes offering fishing, boating, and recreational opportunities.
- Wildlife: Surrounded by the natural splendor of the National Wildlife Refuge.

Embrace the charm of rural living with the convenience of modern amenities. Whether you're seeking a private getaway, a hunting retreat, or a peaceful place to call home, this property offers endless possibilities.

Don't miss out on this rare opportunity to own a piece of Arkansas' natural beauty. Schedule your showing today and start envisioning your future on this remarkable timberland estate.

With gently rolling topography and highway access, this property offers the perfect blend of accessibility and seclusion.

#### **Property Highlights:**

- Acreage: 29.81 acres of pristine timberland.
- **Topography:** Gently rolling terrain ideal for various outdoor activities.
- Access: Convenient highway access ensures easy connectivity.
- Pond: Features a tranquil pond adding to the natural beauty and wildlife habitat.
- Timber: Abundant mature timber throughout the property.
- **Building Potential:** Perfect site for constructing your dream home or cabin.
- Utilities: Available at the road for easy connection.
- Recreational Opportunities: Prime location for hunting enthusiasts with nearby hunting grounds.
- Proximity to Lakes: Close to lakes offering fishing, boating, and recreational opportunities.
- **Wildlife:** Surrounded by the natural splendor of the National Wildlife Refuge.

Embrace the charm of rural living with the convenience of modern amenities. Whether you're seeking a private getaway, a hunting retreat, or a peaceful place to call home, this property offers endless possibilities.

Don't miss out on this rare opportunity to own a piece of Arkansas' natural beauty. Schedule your showing today and start envisioning your future on this remarkable timberland estate.

Neither the seller, Mossy Oak Properties Land & Home (MOPLH), their subsidiaries, affiliates nor representatives warrant the accuracy, adequacy or completeness of any information contained herein regarding the property, its condition, boundaries, access, acreage, or timber stand information. Maps, timber evaluations and all information contained herein is provided "AS IS," as a courtesy to potential buyers. Potential buyers should make their own determination regarding the accuracy of the information provided. Potential buyer's agent(s) must be identified on first contact with MOPLH and must accompany the potential buyer on showings. Selling brokerages must have an executed Buyer agency agreement prior to contact with listing agent/brokerage, which spells out specifically selling brokerage



commission source. Co-brokerage agreements between listing and selling brokerage are required to verify any commission split. Otherwise, the fee participation will be at the sole discretion of MOPLH. All property is subject to change, withdrawal, or prior sale. MOPLH expressly disclaims liability for errors or omissions and does not assume liability for typographical errors, misprints, nor for misinformation that may have been given to us.

Any person viewing this marketing material is considered a prospective buyer for the subject property. Should a prospective buyer or its agents choose to inspect the property, they do so at their own risk and assume all liability and shall indemnify Seller and its agents against any and all claims, demands or causes of action, of every kind, nature and description relating to its access to or presence on the property.





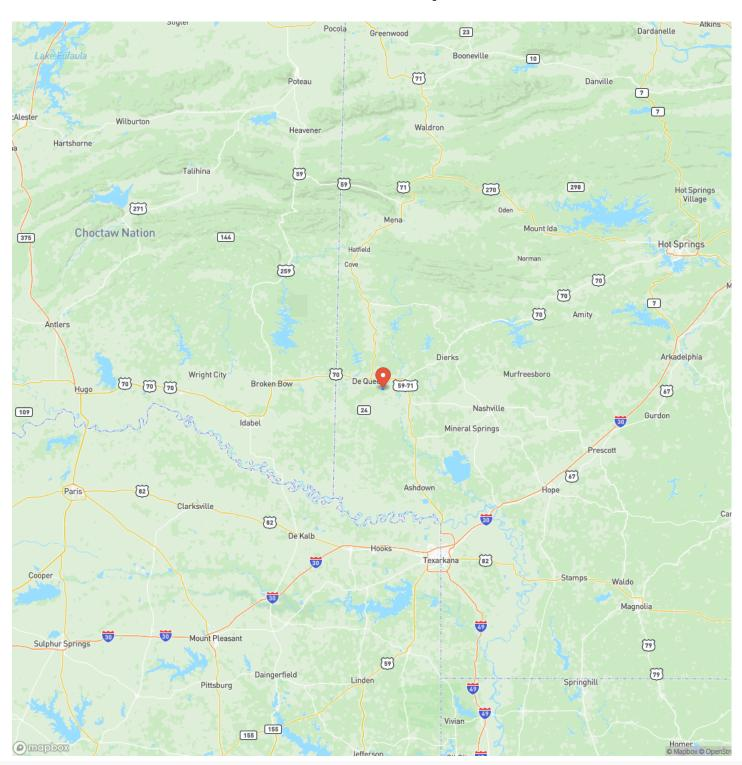


### **Locator Map**



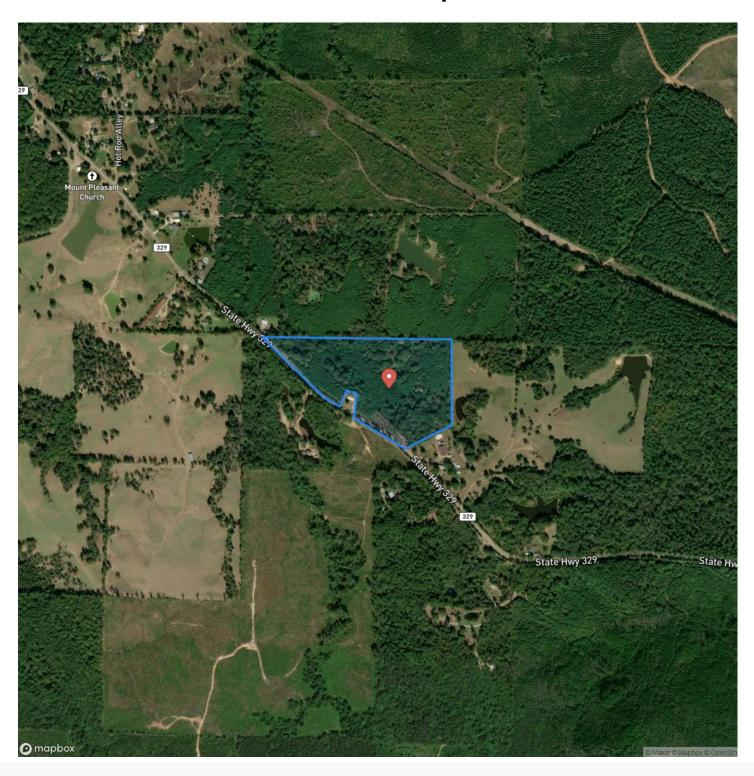


### **Locator Map**






## **Satellite Map**





# DeQueen South De Queen, AR / Sevier County

## LISTING REPRESENTATIVE For more information contact:



NIOTEC

### Representative

Michael Clayton

### Mobile

(870) 818-5418

### Office

(870) 807-6731

#### **Email**

mclayton@mossyoakproperties.com

### Address

819 Lakewood Road

### City / State / Zip

Camden, AR 71701

NOTES			



<u>NOTES</u>		



### **DISCLAIMERS**

Information in this brochure is provided solely for information purposes and does not constitute an offer to sell or advertise real estate outside the states in which broker or agent licensed. The information presented has been obtained from sources deemed to be reliable, but is not guaranteed or warranted by the agent, broker, or the sellers of these properties. This offering is subject to errors, omissions, prior sale, price change, correction or withdrawal from the market without notice. All references to age, square footage, income, expenses, acreage, carrying capacity, and land classification, etc. are approximate. Prospective buyers are chargeable with and expected to conduct their own independent investigation of the information and the property and to rely only on those results. Sellers reserve the right to accept or reject any and all offers without liability to any buyer or cooperating broker.

Maps are provided for illustration purposes only, the accuracy is not warranted. Parcels on interactive maps are not adjusted to match aerial backgrounds. This information is for reference purposes only and is not a legal document. Data maps contain errors. The seller and seller's agent are making known to all potential buyers that there may be variations between the location of the existing fence lines and the legal description of the deeded property. Seller and seller's agent make no warranties with regard to the location of the fence lines in relationship to the deeded property lines, nor does the Seller make any warranties or representations with regard to the specific acreage contained within the fenced property lines. Seller is selling the property in an "as is" condition, which includes the location of the fences as they exist. Boundaries shown on the accompanying maps are approximate, based on county parcel data. The maps are not to scale. The accuracy of the maps is not guaranteed. Prospective buyers are encouraged to verify fence lines, deeded property lines and acreages using a licensed surveyor at their own expense.



Mossy Oak Properties Land and Home 819 Lakewood Road Camden, AR 71701 (870) 807-6731 MossyOakProperties.com

